### **REPORT ALERT:**

# PENNSYLVANIA GUBERNATORIAL RACES - SUSPICIOUS VOTE PATTERNS ACROSS 2014, 2018, 2022 HAS VOTE SWAPPING BEEN FOUND?

A GRASSROOTS INVESTIGATION

<sup>\*\*</sup>Disclaimer: Many volunteers recorded, counted and analyzed what they observed in precinct election results across Chester County, and other counties across Pennsylvania. Though inspected several times, the opportunity exists for human error to be found in what was recorded in any of the charts shown, numbers counted, statements made, etc. in this report. Due to this, it is asked that all authority be placed upon the official precinct and cumulative election results released by the Pennsylvania counties. They are linked to this report. They are official and speak for themselves. This report seeks to shine a light onto what volunteers have observed across Chester County and other Pennsylvania counties in over a decade of election results.

<sup>\*\*</sup>It is believed that all candidates featured have done nothing wrong. They are considered innocent as they do not program nor operate voting machines. The question that prevails is who was programming the voting machines for each of the elections shown, and do they know if any unauthorized software was in use?

### **GOVERNOR REPORT PRELUDE**

Let's imagine there is going to be an election – one where voters will vote for their Governor, US Senator, Representative in Congress and Representative in the General Assembly. Around 102 Republican voters and 88 Democratic voters show up to vote. After the voters go to their precincts to vote, eventually the results are posted into a precinct report.

# Official Results General Election, Nov. 4, Any Year Somewhere County, USA

<u>United States Senator</u>		<u>Votes</u>
	John (REP) Dave (DEM)	100 85
Gov & Lt. Gov		
	Joe (REP) Harry (DEM)	102 88
Rep. in Congress 00 District		
	Julie (REP) Phil (DEM)	98 85
Rep. in the General Assembly 0 District		
	Tim (REP) Jane (DEM)	96 86

As you can see, the Republicans won all races, and their vote totals were pretty close in each race. Now imagine a bad actor wanted to change the outcome, to where the Democratic Governor Candidate would win instead of the Republican.

The bad actor installs secret unauthorized software onto the voting machine tabulators that automatically takes 20 votes off of the Republican Governor Candidate Joe, and adds it onto Democratic Candidate Harry's total. What might this look like?

# Official Results General Election, Nov. 4, Any Year Somewhere County, USA

<u>United States Senator</u>		<u>Vote</u>	<u>s</u>
	John (REP) Dave (DEM)	100 85	
Gov & Lt. Gov			
	Joe (REP) Harry (DEM)	82 108	(20 votes removed) (20 votes added)
Rep. in Congress 00 District			
	Julie (REP) Phil (DEM)	98 85	
Rep. in the General Assembly 0 District			
	Tim (REP) Jane (DEM)	96 86	

Now that the secret unauthorized software was applied to the vote totals, we see Republican candidate Joe's score reduced by 20 votes, and Democratic Candidate Harry's score increased by 20 votes.

Now Joe is the <u>only Republican candidate that loses their race</u> on the ballot in this precinct.

What else is noticed of this new outcome?

## Official Results General Election, Nov. 4, Any Year Somewhere County, USA

<u>United States Senator</u>		<u>Votes</u>	
	John (REP) Dave (DEM)	100 85	
Gov & Lt. Gov	Joe (REP) Harry (DEM)	82 108	Lowest vote total of all Republican candidates on the ballot in this precinct.  Highest vote total of all
Rep. in Congress 00 District			Democrat candidates on the ballot in this precinct.
	Julie (REP) Phil (DEM)	98 85	
Rep. in the General Assembly 0 District			
	Tim (REP) Jane (DEM)	96 86	

We notice that the Republican Governor candidate Joe now has the <u>lowest vote total</u> of all Republican candidates on the ballot in this precinct. His vote total is 82, which is lower than all the other Republican candidates' totals.

We also notice that the Democratic Candidate Harry now has the <u>highest vote total</u> of all the Democrat candidates on the ballot in this precinct. His vote total is 108, which is higher than all the other Democratic candidates' totals.

Now take what you see in this imaginative demonstration, and think about it when you read about the "lowest vote total" and "lowest/highest" pattern being found in all General elections from 2013 to 2023 in Chester County, PA for specific candidates. What conclusions do you draw? Could vote total manipulation be a real possibility, or not at all?

What if 20 votes specifically were not programmed to be taken off the Republican Governor candidate, but instead, some percentage of the total votes that a computer algorithm figures out? What if this algorithm is set so that each precinct removes a specific amount of votes off the Republican Governor candidate and adds it on to his opponent, which then when added up, results in "pre-set" or "pre-determined" final result numbers?

Keep in mind how the Republican Governor Candidate Joe ended up with the lowest Republican vote total, and how Democratic Governor Candidate Harry ended up with the highest vote total. The concept of *how* this could have happened is what is trying to be explained in this imaginary illustration.

### **DESCRIPTION OF TWO PATTERNS FOUND:**

- 1. **LOWEST/HIGHEST** This pattern shows a specific candidate from one party having the lowest vote total of all candidates on the ballot in their same party, while their opponent in the same race from the other party has the highest vote total of all candidates in their party. This is seen happening throughout all or many precincts in a county. This causes concern that "vote swapping" is occurring.
- 2. **LOWEST VOTE TOTAL** This pattern shows the same candidate from one party having the lowest amount of votes of all candidates on the ballot in their same party, throughout all or many precincts in a county.

\*\*Disclaimer: Many volunteers recorded, counted and analyzed what they observed in precinct election results across Chester County, and other counties across Pennsylvania. Though inspected several times, the opportunity exists for human error to be found in what was recorded in any of the charts shown, numbers counted, statements made, etc. in this report. Due to this, it is asked that all authority be placed upon the official precinct and cumulative election results released by the Pennsylvania counties. They are linked to this report. They are official and speak for themselves. This report seeks to shine a light onto what volunteers have observed across Chester County and other Pennsylvania counties in over a decade of election results.

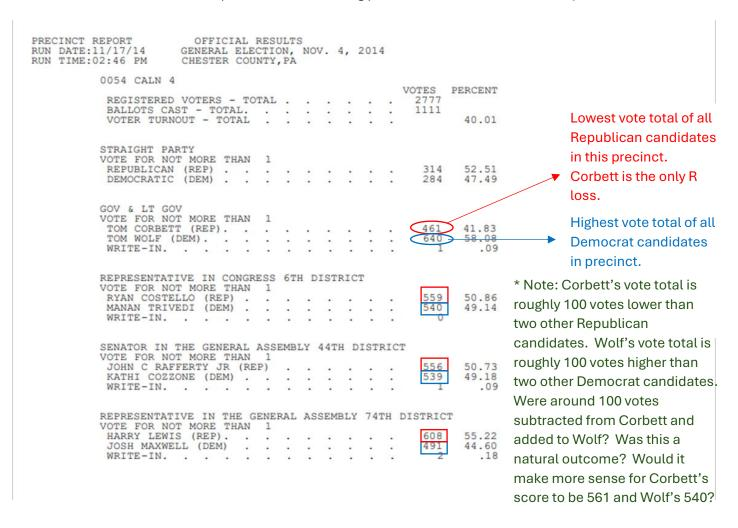
\*\*It is believed that all candidates featured have done nothing wrong. They are considered innocent as they do not program nor operate voting machines. The question that prevails is who was programming the voting machines for each of the elections shown, and do they know if any unauthorized software was in use?

#### PA GOVERNOR RACES: SUSPICIOUS PATTERNS ACROSS 2014, 2018, 2022 – HAS VOTE SWAPPING BEEN FOUND?

An investigation into 11 years of precinct-level election results in Chester County, Pennsylvania has uncovered shocking patterns in candidate vote totals. The patterns happened repetitively since 2013 in every general election. Often they are seen in the same races, no matter who the candidate was. Further investigation shows them also happening across the Commonwealth.

The patterns found show the same candidate repeatedly receiving the <u>lowest vote total</u> out of all candidates on the ballot in their same party, *throughout every precinct* in the county or a *large number of precincts*. Additionally, in many cases, the opponent of the person receiving the lowest vote total is seen having the <u>highest vote total</u> of all their candidates. This pattern is called the "lowest/highest" pattern and causes concern votes are being removed from one candidate and added to their opponent (vote swapped). Races where one or both of these "lowest vote total" and "lowest/highest" patterns are found are the Pennsylvania Governor races of 2014, 2018 and 2022.

2014: Archived 2014 general election precinct results from Chester County indicate that Republican Gubernatorial candidate Tom Corbett received the lowest vote total of all Republican candidates in all \*226 precincts. Even in precincts where Corbett won, he still had the lowest vote total. Not only did Corbett receive the lowest number of Republican votes in every Chester County precinct, he lost in over 50 Republican precincts where all other Republican candidates won. When the Democratic candidates were analyzed, it was discovered that all Chester County precincts gave Democratic Gubernatorial Candidate Tom Wolf the highest amount of votes out of every Democratic candidate on the ballot. Were votes removed from Corbett's totals and then added to Wolf's totals? Below are examples from the following precincts: Caln 4, North Coventry East, and Coatesville 1.



PRECINCT R RUN DATE:1 RUN TIME:0	1/17/14	OFFICIAL R GENERAL ELEC CHESTER COUN	TION, N	OV. 4,	2014			
	0145 NORTH C	OVENTRY EAST						
	REGISTERED BALLOTS CAS VOTER TURNO		AL	: :	:	VOTES I . 1271 . 604	PERCENT 47.52	
	STRAIGHT PAR VOTE FOR NOT REPUBLICAN DEMOCRATIC	MORE THAN (REP)	1	: :	:	. 210 . 92	69.54 30.46	Lowest vote total of all Republican candidates, even though Corbett won
	GOV & LT GOV VOTE FOR NOT TOM CORBETT TOM WOLF (D WRITE-IN.	MORE THAN (REP) EM)	1	: :	:	325	54.08 45.76 .17	this precinct.  Highest vote total of all
	REPRESENTATI VOTE FOR NOT RYAN COSTEL MANAN TRIVE WRITE-IN.	MORE THAN LO (REP) .	SS 6TH 1	DISTRI	CT :	386 211 0	64.66 35.34	<ul> <li>Democrat Candidates in this Precinct.</li> <li>*What causes Corbett's total to go lower than all the other Republican</li> </ul>
	SENATOR IN T VOTE FOR NOT JOHN C RAFF KATHI COZZO WRITE-IN.	MORE THAN ERTY JR (REE	1		DISTRI	407 . 190	68.17 31.83	candidates and Wolf's total to go higher than the other Democrat candidates? Was this a natural outcome?
	REPRESENTATI VOTE FOR NOT TIM HENNESS WRITE-IN.	MORE THAN	NERAL A	SSEMBL	Y 26TH	DISTRICT . 462 . 22	95.45 4.55	
PRECINCT RI RUN DATE:1 RUN TIME:0	1/17/14 (	OFFICIAL R GENERAL ELEC CHESTER COUN	TION, NO	OV. 4,	2014			
	0070 COATESV	ILLE 1				VOTES E	PERCENT	
	REGISTERED V BALLOTS CAST VOTER TURNOT		AL	: :	:	1930 463	23.99	
	STRAIGHT PART VOTE FOR NOT REPUBLICAN DEMOCRATIC	MORE THAN (REP)	1 : : :	: :	:	. 67 . 198	25.28 74.72	Lowest vote total of all Republican candidates in this precinct; every Republican loses their
	GOV & LT GOV VOTE FOR NOT TOM CORBETT TOM WOLF (DI WRITE-IN.	(REP)	1	: :	:	109 351 1	23.64 76.14 .22	race.
	REPRESENTATIV VOTE FOR NOT JOSEPH R PIT TOM HOUGHTON WRITE-IN.	MORE THAN TTS (REP).	SS 16TH 1 	DISTR	ICT :	134 322 0	29.39	Democrat candidates in precinct.  *Note that Corbett's score is 100
	REPRESENTATIV VOTE FOR NOT HARRY LEWIS JOSH MAXWELL WRITE-IN.	MORE THAN (REP)	NERAL A	SSEMBLY	74TH	DISTRICT 209 249	45.53 54.25 .22	votes less than Lewis in the 74 <sup>th</sup> , and Wolf's score is just over 100 more than Maxwell in the 74 <sup>th</sup> district.

<sup>\*</sup>Please note that precinct 467, Phoenixville Middle 1 (not shown), has a split precinct where certain people vote for one state representative and the others vote for another state representative. This splits up the number of people voting and creates extra low vote totals for the state representative candidates, so they are excluded from

the lowest total vote comparison in this precinct since their vote numbers are skewed. Once they are removed, the Governor pattern appears. This is why an asterick (\*) is placed next to the number 226 on the first page of the report. To see all 2014 precinct results and Corbett receiving the lowest vote total in every precinct in Chester County, CLICK HERE.

The 2014 cumulative election results for Chester County present the grand result of the precinct-level anomolies. The Governor's race is the ONLY race Republicans lost in the entire county:

SUMMARY REPORT RUN DATE:11/17/14 RUN TIME:02:47 PM	OFFICIA GENERAL A CHESTER (	AL RESUI ELECTION COUNTY,	LTS N, NOV PA	7. 4,	2014			
						VOTES	PERCENT	
PRECINCTS REGISTERED BALLOTS CA VOTER TURN	VOTERS -	TOTAL		: :	:	226 335,581 156,731	100.00	
STRAIGHT PA								
VOTE FOR NO REPUBLICAN DEMOCRATIC	T MORE TH.		: :	: :	:	50,348 35,412	58.71 41.29	
GOV & LT GO VOTE FOR NO TOM CORBET TOM WOLF ( WRITE-IN.	T MORE TH. T (REP). (DEM).		: :	: :	. I	75,097 80,701 363	48.09 51.68 .23	DEMS WIN BY +5,604 VOTES
REPRESENTAT VOTE FOR NO			6TH D	ISTRIC				
RYAN COSTE MANAN TRIV WRITE-IN.	LLO (REP) EDI (DEM)	: :	: :	: :	:	54,685 45,021 120	54.78 45.10 .12	REPS WIN BY +9,664 VOTES
REPRESENTAT			7TH D	ISTRIC				
VOTE FOR NO PATRICK L MARY ELLEN WRITE-IN.	MEEHAN (RE BALCHUNI:	EP) . S (DEM)			:	19,994 10,777 40	64.89 34.98 .13	REPS WIN BY +9,217 VOTES
REPRESENTAT			16TH	DISTRI				
VOTE FOR NO JOSEPH R P TOM HOUGHT WRITE-IN.	ON (DEM)		: :		:	12,380 12,361 38	49.96 49.88 .15	
SENATOR IN			MBLY :	26TH D	ISTRI	CT		
VOTE FOR NO THOMAS J M JOHN KANE WRITE-IN.	OT MORE TH. ICGARRIGLE (DEM)	AN 1 (REP)	: :	: :	:	5,170 3,548 9	59.24 40.66 .10	
SENATOR IN			MBLY	44TH D	ISTRI	CT		
VOTE FOR NO JOHN C RAF KATHI COZZ WRITE-IN.	FERTY JR CONE (DEM)	(REP)	: :	: :		23,873 15,484 39	60.60 39.30 .10	
REPRESENTAT VOTE FOR NO			AL AS	SEMBLY	13TH	DISTRICT	2	
JOHN LAWRE ANN SCHOTT WRITE-IN.	NCE (REP)			: :	:	9,764 5,815 19	62.60 37.28 .12	
REPRESENTAT			AL AS	SEMBLY	26TH	DISTRICT	2	
VOTE FOR NO TIM HENNES WRITE-IN.	SEY (REP)		: :	: :	:	12,413 421	96.72 3.28	
REPRESENTAT	IVE IN THE	E GENERA						
VOTE FOR NO HARRY LEWI JOSH MAXWE WRITE-IN.	S (REP).	: :				8,236 7,074 33		
REPRESENTAT VOTE FOR NO			AL AS	SEMBLY	155T	H DISTRIC	T	
BECKY CORE JIM BURNS WRITE-IN.	RIN (REP) (DEM) .	: :				12,809 8,435 31	39.65	

neral/Web\_Reports/SUMMARY.HTM[4/24/2015 2:26:38 PM]

REPRESENTATIVE IN VOTE FOR NOT MORE	THAN 1			
WARREN KAMPF (RE: MARIAN MOSKOWITZ WRITE-IN	(DEM)		. 7,	569 54.48 978 45.42 17 .10
REPRESENTATIVE IN VOTE FOR NOT MORE		ASSEMBLY	158TH DI	STRICT
CHRIS ROSS (REP) SUSAN F RZUCIDLO WRITE-IN		$\vdots$ $\vdots$	. 11,	350 58.07 130 41.60 65 .33
REPRESENTATIVE IN		ASSEMBLY	160TH DI	STRICT
VOTE FOR NOT MORE STEPHEN BARRAR (I WHITNEY HOFFMAN WRITE-IN	REP)	: : :	. 3, . 3,	582 52.40 248 47.51 6 .09
REPRESENTATIVE IN VOTE FOR NOT MORE		ASSEMBLY	167TH DI	STRICT
DUANE MILNE (REP ANNE R CROWLEY (	)		. 8,	453 38.53
NEW GARDEN TOWNSH: VOTE FOR NOT MORE		AX		
YES	:	: : :	: 1,	291 47.74 413 52.26

To see the 2014 Chester County General Election summary report, CLICK HERE.

It should be noted that the PA counties of Chester, York and Cumberland had **all** of their precincts give the Republican Governor candidate the lowest vote total in 2014. There could be more than these three, but more investigation is needed into other PA counties. Information on York and Cumberland County is further along in this report.

See the next page to continue to 2018's results in Chester County.

**2018:** In the 2018 Governor's race, Chester County's precinct-level patterns from 2014 re-emerge with Republican Gubernatorial Candidate Scott Wagner. Wagner receives the lowest Republican vote total in 222 of 228 Chester County precincts. An example is shown below, from the London Grove South precinct:

PRECINCT REPORT RUN DATE:11/16/18 RUN TIME:12:27 PM	OFFICIAL RESULTS GENERAL ELECTION NOV 6, 2018 CHESTER COUNTY, PA
0345 LONDON	
BALLOTS CA	VOTES PERCENT  VOTERS - TOTAL
DEMOCRATIO REPUBLICAN GREEN (GRN	RTY  T MORE THAN 1  (DEM)
BOB CASEY LOU BARLET NEAL GALE DALE R KER	MORE THAN 1
TOM WOLF ( SCOTT R WA PAUL GLOVE KEN V KRAW	candidates in this precinct.  T MORE THAN 1 DEM)
VOTE FOR NO CHRISSY HO GREG MCCAL	TVE IN CONGRESS 6TH DISTRICT  T MORE THAN 1  JLAHAN (DEM)
VOTE FOR NO SUE WALKER JOHN LAWRE DOMINIC J	TVE IN THE GENERAL ASSEMBLY 13TH DISTRICT    MORE THAN 1

The lowest/highest pattern is seen in the above precinct report. To view the above precinct report, <u>CLICK HERE</u>.

Which precincts gave Wagner the lowest amount of votes of all Republican candidates? View the chart below:

CHESTER COUNTY PRECINCTS	2018 WORST PERFORMING REPUBLICAN
0005 ATGLEN	GOVERNOR
0010 AVONDALE	GOVERNOR
0014 BIRMINGHAM 1	GOVERNOR
0015 BIRMINGHAM 2	GOVERNOR
0020 EAST BRADFORD N-1	GOVERNOR
0021 EAST BRADFORD N-2	GOVERNOR
0023 EAST BRADFORD S-1	GOVERNOR
0024 EAST BRADFORD S-2	GOVERNOR
0025 WEST BRADFORD 1	GOVERNOR
0030 WEST BRADFORD 2	GOVERNOR
0031 WEST BRADFORD 3	GOVERNOR
0032 WEST BRADFORD 4	GOVERNOR
0033 WEST BRADFORD 5	GOVERNOR
0035 FAST BRANDYWINE N-1	GOVERNOR
0036 FAST BRANDYWINE N-2	GOVERNOR
0038 FAST BRANDYWINE S	GOVERNOR
0040 WEST BRANDYWINE E	GOVERNOR
0041 WEST BRANDYWINE F-2	GOVERNOR
0043 WEST BRANDYWINE W	GOVERNOR
0045 CALN 1	GOVERNOR
0050 CALN 2	GOVERNOR
0053 CALN 3	GOVERNOR
0054 CALN 4	GOVERNOR
0055 EAST CALN 1	GOVERNOR
0056 EAST CALN 2	GOVERNOR
0060 WEST CALN 1	GOVERNOR
0061 WEST CALN 2	GOVERNOR
0065 CHARLESTOWN	GOVERNOR
0100 COATESVILLE 4	GOVERNOR
0145 NORTH COVENTRY EAST	GOVERNOR
0150 NORTH COVENTRY MID	GOVERNOR
0155 NORTH COVENTRY W-1	GOVERNOR
0156 NORTH COVENTRY W-2	GOVERNOR
0160 EAST COVENTRY 1	GOVERNOR
0165 EAST COVENTRY 2	GOVERNOR
0170 SOUTH COVENTRY	GOVERNOR
0175 E DOWNINGTOWN E	GOVERNOR
0180 E DOWNINGTOWN W	GOVERNOR
0185 W DOWNINGTOWN N	GOVERNOR
0190 W DOWNINGTOWN S	GOVERNOR
0195 EASTTOWN 1	GOVERNOR
0198 EASTTOWN 2	GOVERNOR
0201 EASTTOWN 3	GOVERNOR
0201 EASTTOWN 3	GOVERNOR
0207 EASTTOWN 5	GOVERNOR
0210 EASTTOWN 6	GOVERNOR
0213 EASTTOWN 7	GOVERNOR
0215 ELK	GOVERNOR
0220 ELVERSON	GOVERNOR
OZZO ELVENOUN	OUVLINIVOIN

	201771127
0225 EAST FALLOWFIELD E	GOVERNOR
0230 EAST FALLOWFIELD W	GOVERNOR
0235 WEST FALLOWFIELD	GOVERNOR
0240 FRANKLIN	GOVERNOR
0243 EAST GOSHEN 1	GOVERNOR
0244 EAST GOSHEN 2	GOVERNOR
0245 EAST GOSHEN 3	GOVERNOR
0246 EAST GOSHEN 4	GOVERNOR
0247 EAST GOSHEN 5	GOVERNOR
0248 EAST GOSHEN 6	GOVERNOR
0249 EAST GOSHEN 7	GOVERNOR
0250 EAST GOSHEN 8	GOVERNOR
0251 EAST GOSHEN 9	GOVERNOR
0255 WEST GOSHEN N-1	GOVERNOR
0260 WEST GOSHEN N-2	GOVERNOR
0261 WEST GOSHEN N-3	GOVERNOR
0262 WEST GOSHEN N-4	GOVERNOR
0265 WEST GOSHEN M-1	GOVERNOR
0270 WEST GOSHEN M-2	GOVERNOR
0275 WEST GOSHEN S-1	GOVERNOR
0280 WEST GOSHEN S-2	GOVERNOR
0285 WEST GOSHEN S-3	GOVERNOR
0286 WEST GOSHEN S-4	GOVERNOR
0290 HIGHLAND	GOVERNOR
0295 HONEY BROOK BORO	GOVERNOR
0300 HONEY BROOK TWP 1	GOVERNOR
0301 HONEY BROOK TWP 2	GOVERNOR
0305 KENNETT SQ. NORTH	GOVERNOR
0310 KENNETT SQUARE S-1	GOVERNOR
0315 KENNETT SQUARE S-2	GOVERNOR
0320 KENNETT TWP-1	GOVERNOR
0325 KENNETT TWP-2	GOVERNOR
0328 KENNETT TWP 3	GOVERNOR
0329 KENNETT TWP-4	GOVERNOR
0330 LONDON BRITAIN	GOVERNOR
0335 LONDONDERRY	GOVERNOR
0340 LONDON GROVE CH	GOVERNOR
0345 LONDON GROVE S	GOVERNOR
0350 MALVERN	GOVERNOR
0355 EAST MARLBOROUGH E	GOVERNOR
0356 EAST MARLBOROUGH S	GOVERNOR
0360 EAST MARLBOROUGH W	GOVERNOR
0365 WEST MARLBOROUGH 0375 EAST NANTMEAL	GOVERNOR
	GOVERNOR
0380 WEST NANTMEAL	GOVERNOR
0385 NEW GARDEN NORTH	GOVERNOR
0390 NEW GARDEN SOUTH-1	GOVERNOR
0391 NEW GARDEN SOUTH-2	GOVERNOR
0395 NEW LONDON	GOVERNOR
0400 NEWLIN	GOVERNOR

0405 EAST NOTTINGHAM	GOVERNOR
0406 EAST NOTTINGHAM W	GOVERNOR
0410 WEST NOTTINGHAM	GOVERNOR
0415 OXFORD EAST	GOVERNOR
0420 OXFORD WEST	GOVERNOR
0430 LOWER OXFORD WEST	GOVERNOR
0435 UPPER OXFORD	GOVERNOR
0440 PARKESBURG NORTH	GOVERNOR
0450 PENN	GOVERNOR
0453 PENNSBURY N-1	GOVERNOR
0454 PENNSBURY NORTH-2	GOVERNOR
0456 PENNSBURY SOUTH-1	GOVERNOR
0461 PHOENIXVILLE NORTH-1	GOVERNOR
0463 PHOENIXVILLE NORTH-3	GOVERNOR
0467 PHOENIXVILLE M-1	GOVERNOR
0468 PHOENIXVILLE M-2	GOVERNOR
0469 PHOENIXVILLE M-3	GOVERNOR
0472 PHOENIXVILLE EAST-1	GOVERNOR
0473 PHOENIXVILLE EAST-2	GOVERNOR
0474 PHOENIXVILLE EAST-3	GOVERNOR
0477 PHOENIXVILLE WEST-1	GOVERNOR
0478 PHOENIXVILLE WEST-2	GOVERNOR
0479 PHOENIXVILLE WEST-3	GOVERNOR
0515 EAST PIKELAND 1	GOVERNOR
0520 EAST PIKELAND 2	GOVERNOR
0521 EAST PIKELAND 3	GOVERNOR
0525 WEST PIKELAND	GOVERNOR
0530 POCOPSON	GOVERNOR
0535 SADSBURY NORTH	GOVERNOR
0540 SADSBURY SOUTH	GOVERNOR
0545 WEST SADSBURY	GOVERNOR
0550 SCHUYLKILL 1	GOVERNOR
0555 SCHUYLKILL 2	GOVERNOR
0556 SCHUYLKILL 3	GOVERNOR
0558 SCHUYLKILL 4	GOVERNOR
0560 SPRING CITY 1	GOVERNOR
0565 SPRING CITY 2	GOVERNOR
0570 SPRING CITY 3	GOVERNOR
0575 SPRING CITY 4	GOVERNOR
0580 THORNBURY 1	GOVERNOR
0581 THORNBURY 2	GOVERNOR
0585 TREDYFFRIN EAST-1	GOVERNOR
0590 TREDYFFRIN EAST-2	GOVERNOR
0595 TREDYFFRIN EAST-3	GOVERNOR
0600 TREDYFFRIN EAST-4	GOVERNOR
0605 TREDYFFRIN EAST-5	GOVERNOR
0614 TREDYFFRIN MID-1	GOVERNOR
0615 TREDYFFRIN MID - 2	GOVERNOR
0616 TREDYFFRIN MID-3	GOVERNOR
0617 TREDYFFRIN MID-4	GOVERNOR

0618 TREDYFFRIN MID-5	GOVERNOR
0619 TREDYFFRIN MID-6	GOVERNOR
0620 TREDYFFRIN MID-7	GOVERNOR
0630 TREDYFFRIN WEST-1	GOVERNOR
0635 TREDYFFRIN WEST-2	GOVERNOR
0640 TREDYFFRIN WEST-3	GOVERNOR
0645 TREDYFFRIN WEST-4	GOVERNOR
0647 TREDYFFRIN WEST-5	GOVERNOR
0653 UWCHLAN 1	GOVERNOR
0654 UWCHLAN 2	GOVERNOR
0655 UWCHLAN 3	GOVERNOR
0656 UWCHLAN 4	GOVERNOR
0657 UWCHLAN 5	GOVERNOR
0658 UWCHLAN 6	GOVERNOR
0659 UWCHLAN 7	GOVERNOR
0660 UWCHLAN 8	GOVERNOR
0661 UWCHLAN 9	GOVERNOR
0665 UPPER UWCHLAN 1	GOVERNOR
0666 UPPER UWCHLAN 2	GOVERNOR
0667 UPPER UWCHLAN 3	GOVERNOR
0670 VALLEY N-1	GOVERNOR
0675 VALLEY SOUTH	GOVERNOR
0680 EAST VINCENT 1	GOVERNOR
0681 EAST VINCENT 2	GOVERNOR
0682 EAST VINCENT 3	GOVERNOR
0683 EAST VINCENT 4	GOVERNOR
0690 WEST VINCENT 1	GOVERNOR
0693 WEST VINCENT 2	GOVERNOR
0695 WALLACE	GOVERNOR
0700 WARWICK EAST	GOVERNOR
0705 WARWICK WEST	GOVERNOR
0710 WEST GROVE 1	GOVERNOR
0715 WEST GROVE 2	GOVERNOR
0720 WESTTOWN 1	GOVERNOR
0725 WESTTOWN 2	GOVERNOR
0730 WESTTOWN 3	GOVERNOR
0733 WESTTOWN 4	GOVERNOR
0734 WESTTOWN 5	GOVERNOR
0735 EAST WHITELAND 1	GOVERNOR
0740 EAST WHITELAND 2	GOVERNOR
0745 EAST WHITELAND 3	GOVERNOR
0750 EAST WHITELAND 4 0752 EAST WHITELAND 5	GOVERNOR
	GOVERNOR
0754 EAST WHITELAND 6	GOVERNOR
0759 WEST WHITELAND 1	GOVERNOR
0760 WEST WHITELAND 2	GOVERNOR
0761 WEST WHITELAND 3	GOVERNOR
0762 WEST WHITELAND 4	GOVERNOR
0763 WEST WHITELAND 5	GOVERNOR
0764 WEST WHITELAND 6	GOVERNOR

0765 WEST WHITELAND 7	GOVERNOR
0770 WILLISTOWN NORTH-1	GOVERNOR
0775 WILLISTOWN NORTH-2	GOVERNOR
0780 WILLISTOWN NORTH-3	GOVERNOR
0785 WILLISTOWN NORTH-4	GOVERNOR
0790 WILLISTOWN NORTH-5	GOVERNOR
0795 WILLISTOWN NORTH-6	GOVERNOR
0800 WILLISTOWN SOUTH-1	GOVERNOR
0805 WILLISTOWN SOUTH-2	GOVERNOR
0806 WILLISTOWN SOUTH-3	GOVERNOR
0810 WEST CHESTER 1	GOVERNOR
0820 WEST CHESTER 2-E	GOVERNOR
0825 WEST CHESTER 2-W	GOVERNOR
0835 WEST CHESTER 3	GOVERNOR
0842 WEST CHESTER 4	GOVERNOR
0846 WEST CHESTER 5	GOVERNOR
0850 WEST CHESTER 6	GOVERNOR
0860 WEST CHESTER 7	GOVERNOR
0070 COATESVILLE 1	US SENATOR
0080 COATESVILLE 2	US SENATOR
0090 COATESVILLE 3	US SENATOR
0110 COATESVILLE 4-2	US SENATOR, GOVERNOR
0120 COATESVILLE 5	US SENATOR
0140 S COATESVILLE	US SENATOR, GOVERNOR
0370 MODENA	CONGRESS 6TH DISTRICT
0425 LOWER OXFORD E	US SENATOR, GOVERNOR
0445 PARKESBURG SOUTH	US SENATOR, GOVERNOR
0457 PENNSBURY SOUTH-2	US SENATOR, GOVERNOR
0462 PHOENIXVILLE NORTH-2	US SENATOR

How do you explain 222 of 228 precincts giving the Republican Governor candidate the lowest vote total of all Republican candidates? Wouldn't you expect more variance in who received the lowest vote total across the precincts? How could this happen? Why aren't any bottom-of-the-ballot candidates on the above chart?

What causes the precincts in yellow to break away from giving the lowest Republican vote total to the Governor candidate only?

(Again, please note that precinct 467, Phoenixville Middle 1, has a split precinct where certain people vote for one state representative and the others vote for another state representative. This splits up the number of people voting and creates low vote totals for the state representative candidates, so they are excluded from the lowest total vote comparison in this precinct since their vote numbers are skewed. Once they are removed, the Governor pattern appears in this precinct and is counted.)

0070 COATESVILLE 1	US SENATOR
0080 COATESVILLE 2	US SENATOR
0090 COATESVILLE 3	US SENATOR
0110 COATESVILLE 4-2	US SENATOR, GOVERNOR
0120 COATESVILLE 5	US SENATOR
0140 S COATESVILLE	US SENATOR, GOVERNOR
0370 MODENA	CONGRESS 6TH DISTRICT
0425 LOWER OXFORD E	US SENATOR, GOVERNOR
0445 PARKESBURG SOUTH	US SENATOR, GOVERNOR
0457 PENNSBURY SOUTH-2	US SENATOR, GOVERNOR
0462 PHOENIXVILLE NORTH-2	US SENATOR

All Coatesville precincts except one (Coatesville 4-1) broke the pattern. Why did this occur in these six precincts specifically? Modena is also near Coatesville. It is noteworthy that Wagner did share the lowest vote total in 5 of the highlighted precincts. In the remaining precincts, US Senator candidate Lou Barletta received the majority of the lowest vote totals except for one – the Modena precinct where the Republican Congressional candidate in the 6<sup>th</sup> District had the lowest vote total.

The next chart will show which 2018 Democratic candidate had the highest vote total of all Democratic candidates in each precinct. See below:

2018

CHESTER COUNTY PRECINCTS	HIGHEST PERFORMING DEMOCRAT
0005 ATGLEN	GOVERNOR
0010 AVONDALE	GOVERNOR
0014 BIRMINGHAM 1	GOVERNOR
0015 BIRMINGHAM 2	GOVERNOR
0020 EAST BRADFORD N-1	GOVERNOR
0021 EAST BRADFORD N-2	GOVERNOR
0023 EAST BRADFORD S-1	GOVERNOR
0024 EAST BRADFORD S-2	GOVERNOR
0025 WEST BRADFORD 1	GOVERNOR
0030 WEST BRADFORD 2	GOVERNOR
0031 WEST BRADFORD 3	GOVERNOR
0032 WEST BRADFORD 4	GOVERNOR
0033 WEST BRADFORD 5	GOVERNOR
0035 EAST BRANDYWINE N-1	GOVERNOR
0036 EAST BRANDYWINE N-2	GOVERNOR
0038 EAST BRANDYWINE S	GOVERNOR
0040 WEST BRANDYWINE E	GOVERNOR
0043 WEST BRANDYWINE W	GOVERNOR
0045 CALN 1	GOVERNOR
0050 CALN 2	GOVERNOR
0053 CALN 3	GOVERNOR
0054 CALN 4	GOVERNOR
0055 EAST CALN 1	GOVERNOR
0056 EAST CALN 2	GOVERNOR

0060 WEST CALN 1	GOVERNOR
0061 WEST CALN 2	GOVERNOR
0065 CHARLESTOWN	GOVERNOR
0145 NORTH COVENTRY EAST	GOVERNOR
0150 NORTH COVENTRY MID	
	GOVERNOR
0155 NORTH COVENTRY W-1	GOVERNOR
0156 NORTH COVENTRY W-2	GOVERNOR
0160 EAST COVENTRY 1	GOVERNOR
0165 EAST COVENTRY 2	GOVERNOR
0170 SOUTH COVENTRY	GOVERNOR
0175 E DOWNINGTOWN E	GOVERNOR
0180 E DOWNINGTOWN W	GOVERNOR
0185 W DOWNINGTOWN N	GOVERNOR
0190 W DOWNINGTOWN S	GOVERNOR
0195 EASTTOWN 1	GOVERNOR
0198 EASTTOWN 2	GOVERNOR
0201 EASTTOWN 3	GOVERNOR
0204 EASTTOWN 4	GOVERNOR
0207 EASTTOWN 5	GOVERNOR
0210 EASTTOWN 6	GOVERNOR
0213 EASTTOWN 7	GOVERNOR
0215 ELK	GOVERNOR
0220 ELVERSON	GOVERNOR
0225 EAST FALLOWFIELD E	GOVERNOR
0230 EAST FALLOWFIELD W	GOVERNOR
0235 WEST FALLOWFIELD	GOVERNOR
0240 FRANKLIN	GOVERNOR
0243 EAST GOSHEN 1	GOVERNOR
0244 EAST GOSHEN 2	GOVERNOR
0245 EAST GOSHEN 3	GOVERNOR
0246 EAST GOSHEN 4	GOVERNOR
0247 EAST GOSHEN 5	GOVERNOR
0248 EAST GOSHEN 6	GOVERNOR
0249 EAST GOSHEN 7	GOVERNOR
0250 EAST GOSHEN 8	GOVERNOR
0251 EAST GOSHEN 9	GOVERNOR
0255 WEST GOSHEN N-1	GOVERNOR
0260 WEST GOSHEN N-2	GOVERNOR
0261 WEST GOSHEN N-3	GOVERNOR
0262 WEST GOSHEN N-4	GOVERNOR
0265 WEST GOSHEN M-1	GOVERNOR
0270 WEST GOSHEN M-2	GOVERNOR
0270 WEST GOSHEN M-2 0275 WEST GOSHEN S-1	GOVERNOR
0280 WEST GOSHEN S-2	GOVERNOR
0285 WEST GOSHEN S-3	GOVERNOR
0286 WEST GOSHEN S-4	GOVERNOR
0290 HIGHLAND	GOVERNOR
0295 HONEY BROOK TAVE 1	GOVERNOR
0300 HONEY BROOK TWP 1	GOVERNOR
0301 HONEY BROOK TWP 2	GOVERNOR

0205 KENNETT SO NODTH	GOVERNOR
0305 KENNETT SQLARE S 2	GOVERNOR
0315 KENNETT SQUARE S-2 0320 KENNETT TWP-1	GOVERNOR
0325 KENNETT TWP-1	GOVERNOR
0325 KENNETT TWP-2	
	GOVERNOR
0329 KENNETT TWP-4	GOVERNOR
0330 LONDON BRITAIN	GOVERNOR
0335 LONDONDERRY	GOVERNOR
0340 LONDON GROVE CH	GOVERNOR
0345 LONDON GROVE S	GOVERNOR
0350 MALVERN	GOVERNOR
0355 EAST MARLBOROUGH E	GOVERNOR
0356 EAST MARLBOROUGH S	GOVERNOR
0360 EAST MARLBOROUGH W	GOVERNOR
0365 WEST MARLBOROUGH	GOVERNOR
0375 EAST NANTMEAL	GOVERNOR
0380 WEST NANTMEAL	GOVERNOR
0385 NEW GARDEN NORTH	GOVERNOR
0390 NEW GARDEN SOUTH-1	GOVERNOR
0391 NEW GARDEN SOUTH-2	GOVERNOR
0395 NEW LONDON	GOVERNOR
0400 NEWLIN	GOVERNOR
0405 EAST NOTTINGHAM	GOVERNOR
0406 EAST NOTTINGHAM W	GOVERNOR
0410 WEST NOTTINGHAM	GOVERNOR
0415 OXFORD EAST	GOVERNOR
0420 OXFORD WEST	GOVERNOR
0430 LOWER OXFORD WEST	GOVERNOR
0435 UPPER OXFORD	GOVERNOR
0440 PARKESBURG NORTH	GOVERNOR
0450 PENN	GOVERNOR
0454 PENNSBURY NORTH-2	GOVERNOR
0456 PENNSBURY SOUTH-1	GOVERNOR
0461 PHOENIXVILLE NORTH-1	GOVERNOR
0463 PHOENIXVILLE NORTH-3	GOVERNOR
0468 PHOENIXVILLE M-2	GOVERNOR
0472 PHOENIXVILLE EAST-1	GOVERNOR
0473 PHOENIXVILLE EAST-2	GOVERNOR
0474 PHOENIXVILLE EAST-3	GOVERNOR
0477 PHOFNIXVILLE WEST-1	GOVERNOR
0478 PHOENIXVILLE WEST-2	GOVERNOR
0479 PHOENIXVILLE WEST-3	GOVERNOR
0515 EAST PIKELAND 1	GOVERNOR
0520 EAST PIKELAND 2	GOVERNOR
0521 EAST PIKELAND 3	GOVERNOR
0525 WEST PIKELAND	GOVERNOR
0530 POCOPSON	GOVERNOR
0535 FOCOF SON 0535 SADSBURY NORTH	GOVERNOR
0540 SADSBURY SOUTH	GOVERNOR
0545 WEST SADSBURY	GOVERNOR
0040 MESI SADSDOVI	GOVENINON

OFFO SCHIIVIVII I 1	COVERNOR
0550 SCHUYLKILL 1	GOVERNOR
0555 SCHUYLKILL 2	GOVERNOR
0556 SCHUYLKILL 3	GOVERNOR
0558 SCHUYLKILL 4	GOVERNOR
0565 SPRING CITY 2	GOVERNOR
0570 SPRING CITY 3	GOVERNOR
0575 SPRING CITY 4	GOVERNOR
0580 THORNBURY 1	GOVERNOR
0581 THORNBURY 2	GOVERNOR
0585 TREDYFFRIN EAST-1	GOVERNOR
0590 TREDYFFRIN EAST-2	GOVERNOR
0595 TREDYFFRIN EAST-3	GOVERNOR
0600 TREDYFFRIN EAST-4	GOVERNOR
0605 TREDYFFRIN EAST-5	GOVERNOR
0614 TREDYFFRIN MID-1	GOVERNOR
0615 TREDYFFRIN MID - 2	GOVERNOR
0616 TREDYFFRIN MID-3	GOVERNOR
0617 TREDYFFRIN MID-4	GOVERNOR
0618 TREDYFFRIN MID-5	GOVERNOR
0619 TREDYFFRIN MID-6	GOVERNOR
0620 TREDYFFRIN MID-7	GOVERNOR
0630 TREDYFFRIN WEST-1	GOVERNOR
0635 TREDYFFRIN WEST-2	GOVERNOR
0640 TREDYFFRIN WEST-3	GOVERNOR
0645 TREDYFFRIN WEST-4	GOVERNOR
0647 TREDYFFRIN WEST-5	GOVERNOR
0654 UWCHLAN 2	GOVERNOR
0655 UWCHLAN 3	GOVERNOR
0657 UWCHLAN 5	GOVERNOR
0658 UWCHLAN 6	GOVERNOR
0659 UWCHLAN 7	GOVERNOR
0660 UWCHLAN 8	GOVERNOR
0661 UWCHLAN 9	GOVERNOR
0665 UPPER UWCHLAN 1	GOVERNOR
0666 UPPER UWCHLAN 2	GOVERNOR
0667 UPPER UWCHLAN 3	GOVERNOR
0670 VALLEY N-1	GOVERNOR
0680 EAST VINCENT 1	GOVERNOR
0681 EAST VINCENT 2	GOVERNOR
0683 EAST VINCENT 4	GOVERNOR
0690 WEST VINCENT 1	GOVERNOR
0693 WEST VINCENT 2	GOVERNOR
0695 WALLACE	GOVERNOR
0700 WARWICK EAST	GOVERNOR
0700 WARWICK EAST	GOVERNOR
0710 WEST GROVE 1	GOVERNOR
0720 WESTTOWN 1	GOVERNOR
0725 WESTTOWN 2	GOVERNOR
0730 WESTTOWN 3	GOVERNOR
0733 WESTTOWN 4	GOVERNOR

0734 WESTTOWN 5	GOVERNOR
0735 EAST WHITELAND 1	GOVERNOR
0740 EAST WHITELAND 2	GOVERNOR
0745 EAST WHITELAND 3	GOVERNOR
0750 EAST WHITELAND 4	GOVERNOR
0754 EAST WHITELAND 6	GOVERNOR
0759 WEST WHITELAND 1	GOVERNOR
0760 WEST WHITELAND 2	GOVERNOR
0761 WEST WHITELAND 3	GOVERNOR
0762 WEST WHITELAND 4	GOVERNOR
0763 WEST WHITELAND 5	GOVERNOR
0764 WEST WHITELAND 6	GOVERNOR
0765 WEST WHITELAND 7	GOVERNOR
0770 WILLISTOWN NORTH-1	GOVERNOR
0775 WILLISTOWN NORTH-2	GOVERNOR
0780 WILLISTOWN NORTH-3	GOVERNOR
0785 WILLISTOWN NORTH-4	GOVERNOR
0790 WILLISTOWN NORTH-5	GOVERNOR
0795 WILLISTOWN NORTH-6	GOVERNOR
0800 WILLISTOWN SOUTH-1	GOVERNOR
0805 WILLISTOWN SOUTH-2	GOVERNOR
0806 WILLISTOWN SOUTH-3	GOVERNOR
0810 WEST CHESTER 1	GOVERNOR
0820 WEST CHESTER 2-E	GOVERNOR
0835 WEST CHESTER 3	GOVERNOR
0842 WEST CHESTER 4	GOVERNOR
0846 WEST CHESTER 5	GOVERNOR
0850 WEST CHESTER 6	GOVERNOR
0860 WEST CHESTER 7	GOVERNOR
0140 S COATESVILLE	GOVERNOR
0425 LOWER OXFORD E	GOVERNOR
0445 PARKESBURG SOUTH	GOVERNOR
0457 PENNSBURY SOUTH-2	GOVERNOR
0041 WEST BRANDYWINE E-2	US SENATOR
0100 COATESVILLE 4	US SENATOR US SENATOR
0090 COATESVILLE 3	US SENATOR
0120 COATESVILLE 5	US SENATOR
0070 COATESVILLE 1	CONGRESS 6TH
0080 COATESVILLE 2	CONGRESS 6TH
0370 MODENA	CONGRESS 6TH
0825 WEST CHESTER 2-W	CONGRESS 6TH
0453 PENNSBURY N-1	CONGRESS 6TH
0467 PHOENIXVILLE M-1	CONGRESS 6TH
0469 PHOENIXVILLE M-3	CONGRESS 6TH
0560 SPRING CITY 1	CONGRESS 6TH
0675 VALLEY SOUTH	CONGRESS 6TH
0682 EAST VINCENT 3	CONGRESS 6TH
0715 WEST GROVE 2	CONGRESS 6TH
0752 EAST WHITELAND 5	CONGRESS 6TH
0310 KENNETT SQUARE S-1	GOVERNOR, CONGRESS 6TH
0653 UWCHLAN 1	GOVERNOR, CONGRESS 6TH
0656 UWCHLAN 4	US SENATOR, GOVERNOR
0110 COATESVILLE 4-2	US SENATOR, GOVERNOR
0462 PHOENIXVILLE NORTH-2	REPRESENTATIVE IN THE G.A. 155TH

Democratic Governor Candidate Tom Wolf has the highest vote total in 211 of 228 precincts, or 93% of all Chester County precincts. This is quite the contrast from Republican Governor Candidate Wagner.

Notice the Coatesville precincts, Modena and Phoenixville North-2 appear again in yellow, as they did with the Republican who received the lowest vote totals chart. What is going on in these precincts to change both outcomes?

Finally, which precincts in 2018 had the lowest/highest pattern, causing concern for vote swapping? See below:

CHESTER COUNTY PRECINCTS	2018 WORST PERFORMING REPUBLICAN	HIGHEST PERFORMING DEMOCRAT		
0005 ATGLEN	GOVERNOR	GOVERNOR		
0010 AVONDALE	GOVERNOR	GOVERNOR		
0014 BIRMINGHAM 1	GOVERNOR	GOVERNOR		
0015 BIRMINGHAM 2	GOVERNOR	GOVERNOR		
0020 EAST BRADFORD N-1	GOVERNOR	GOVERNOR		
0021 EAST BRADFORD N-2	GOVERNOR	GOVERNOR		
0023 EAST BRADFORD S-1	GOVERNOR	GOVERNOR		
0024 EAST BRADFORD S-2	GOVERNOR	GOVERNOR		
0025 WEST BRADFORD 1	GOVERNOR	GOVERNOR		
0030 WEST BRADFORD 2	GOVERNOR	GOVERNOR		
0031 WEST BRADFORD 3	GOVERNOR	GOVERNOR		
0032 WEST BRADFORD 4	GOVERNOR	GOVERNOR		
0033 WEST BRADFORD 5	GOVERNOR	GOVERNOR		
0035 EAST BRANDYWINE N-1	GOVERNOR	GOVERNOR		
0036 EAST BRANDYWINE N-2	GOVERNOR	GOVERNOR		
0038 EAST BRANDYWINE S	GOVERNOR	GOVERNOR		
0040 WEST BRANDYWINE E	GOVERNOR	GOVERNOR		
0043 WEST BRANDYWINE W	GOVERNOR	GOVERNOR		
0045 CALN 1	GOVERNOR	GOVERNOR		
0050 CALN 2	GOVERNOR	GOVERNOR		
0053 CALN 3	GOVERNOR	GOVERNOR		
0054 CALN 4	GOVERNOR	GOVERNOR		
0055 EAST CALN 1	GOVERNOR	GOVERNOR		
0056 EAST CALN 2	GOVERNOR	GOVERNOR		
0060 WEST CALN 1	GOVERNOR	GOVERNOR		
0061 WEST CALN 2	GOVERNOR	GOVERNOR		
0065 CHARLESTOWN	GOVERNOR	GOVERNOR		
0145 NORTH COVENTRY EAST	GOVERNOR	GOVERNOR		
0150 NORTH COVENTRY MID	GOVERNOR	GOVERNOR		
0155 NORTH COVENTRY W-1	GOVERNOR	GOVERNOR		
0156 NORTH COVENTRY W-2	GOVERNOR	GOVERNOR		
0160 EAST COVENTRY 1	GOVERNOR	GOVERNOR		
0165 EAST COVENTRY 2	GOVERNOR	GOVERNOR		
0170 SOUTH COVENTRY	GOVERNOR	GOVERNOR		
)175 E DOWNINGTOWN E	GOVERNOR	GOVERNOR		
180 E DOWNINGTOWN W	GOVERNOR	GOVERNOR		
)185 W DOWNINGTOWN N	GOVERNOR	GOVERNOR		
190 W DOWNINGTOWN S	GOVERNOR	GOVERNOR		
0195 EASTTOWN 1	GOVERNOR	GOVERNOR		
0198 EASTTOWN 2	GOVERNOR	GOVERNOR		
0201 EASTTOWN 3	GOVERNOR	GOVERNOR		
0204 EASTTOWN 4	GOVERNOR	GOVERNOR		
0207 EASTTOWN 5	GOVERNOR	GOVERNOR		

0210 EASTTOWN 6	GOVERNOR	GOVERNOR			
0213 EASTTOWN 7	GOVERNOR GOVERNOR				
0215 ELK	GOVERNOR GOVERNOR				
0220 ELVERSON	GOVERNOR	GOVERNOR			
0225 EAST FALLOWFIELD E	GOVERNOR	GOVERNOR			
0230 EAST FALLOWFIELD W	GOVERNOR	GOVERNOR			
0235 WEST FALLOWFIELD	GOVERNOR	GOVERNOR			
0240 FRANKLIN	GOVERNOR	GOVERNOR			
0243 EAST GOSHEN 1	GOVERNOR	GOVERNOR			
0244 EAST GOSHEN 2	GOVERNOR	GOVERNOR			
0245 EAST GOSHEN 3	GOVERNOR	GOVERNOR			
0246 EAST GOSHEN 4	GOVERNOR	GOVERNOR			
0247 EAST GOSHEN 5	GOVERNOR	GOVERNOR			
0248 EAST GOSHEN 6	GOVERNOR	GOVERNOR			
0249 EAST GOSHEN 7	GOVERNOR	GOVERNOR			
	GOVERNOR				
0250 EAST GOSHEN 8		GOVERNOR			
0251 EAST GOSHEN 9	GOVERNOR	GOVERNOR			
0255 WEST GOSHEN N-1	GOVERNOR	GOVERNOR			
0260 WEST GOSHEN N-2	GOVERNOR	GOVERNOR			
0261 WEST GOSHEN N-3	GOVERNOR	GOVERNOR			
0262 WEST GOSHEN N-4	GOVERNOR	GOVERNOR			
0265 WEST GOSHEN M-1	GOVERNOR	GOVERNOR			
0270 WEST GOSHEN M-2	GOVERNOR	GOVERNOR			
0275 WEST GOSHEN S-1	GOVERNOR	GOVERNOR			
0280 WEST GOSHEN S-2	GOVERNOR	GOVERNOR			
0285 WEST GOSHEN S-3	GOVERNOR	GOVERNOR			
0286 WEST GOSHEN S-4	GOVERNOR	GOVERNOR			
0290 HIGHLAND	GOVERNOR	GOVERNOR			
0295 HONEY BROOK BORO	GOVERNOR	GOVERNOR			
0300 HONEY BROOK TWP 1	GOVERNOR	GOVERNOR			
0301 HONEY BROOK TWP 2	GOVERNOR	GOVERNOR			
0305 KENNETT SQ. NORTH	GOVERNOR	GOVERNOR			
0315 KENNETT SQUARE S-2	GOVERNOR	GOVERNOR			
0320 KENNETT TWP-1	GOVERNOR	GOVERNOR			
0325 KENNETT TWP-2	GOVERNOR	GOVERNOR			
0328 KENNETT TWP 3	GOVERNOR	GOVERNOR			
0329 KENNETT TWP-4	GOVERNOR	GOVERNOR			
0330 LONDON BRITAIN	GOVERNOR	GOVERNOR			
0335 LONDONDERRY	GOVERNOR	GOVERNOR			
0340 LONDON GROVE CH	GOVERNOR	GOVERNOR			
0345 LONDON GROVE S	GOVERNOR	GOVERNOR			
0350 MALVERN	GOVERNOR	GOVERNOR			
0355 EAST MARLBOROUGH E	GOVERNOR	GOVERNOR			
0356 EAST MARLBOROUGH S	GOVERNOR	GOVERNOR			
0360 EAST MARLBOROUGH W	GOVERNOR	GOVERNOR			
0365 WEST MARLBOROUGH	GOVERNOR	GOVERNOR			
0375 EAST NANTMEAL	GOVERNOR	GOVERNOR			
0380 WEST NANTMEAL	GOVERNOR	GOVERNOR			
0385 NEW GARDEN NORTH	GOVERNOR	GOVERNOR			
0390 NEW GARDEN SOUTH-1	GOVERNOR	GOVERNOR			
0391 NEW GARDEN SOUTH-2	GOVERNOR	GOVERNOR			
0395 NEW LONDON	GOVERNOR	GOVERNOR			
0400 NEWLIN	GOVERNOR	GOVERNOR			
0400 NEWLIN 0405 EAST NOTTINGHAM					
0406 EAST NOTTINGHAM W		GOVERNOR GOVERNOR GOVERNOR GOVERNOR			
0410 WEST NOTTINGHAM	GOVERNOR	GOVERNOR			

0415 OXFORD EAST	GOVERNOR	GOVERNOR		
0420 OXFORD WEST	GOVERNOR	GOVERNOR		
0430 LOWER OXFORD WEST	GOVERNOR	GOVERNOR		
0435 UPPER OXFORD	GOVERNOR	GOVERNOR		
0440 PARKESBURG NORTH	GOVERNOR	GOVERNOR		
0450 PENN	GOVERNOR	GOVERNOR		
0454 PENNSBURY NORTH-2	GOVERNOR	GOVERNOR		
0456 PENNSBURY SOUTH-1	GOVERNOR	GOVERNOR		
0461 PHOENIXVILLE NORTH-1	GOVERNOR	GOVERNOR		
0463 PHOENIXVILLE NORTH-3	GOVERNOR	GOVERNOR		
0468 PHOENIXVILLE M-2	GOVERNOR	GOVERNOR		
0472 PHOENIXVILLE EAST-1	GOVERNOR	GOVERNOR		
0473 PHOENIXVILLE EAST-2	GOVERNOR	GOVERNOR		
0474 PHOENIXVILLE EAST-3	GOVERNOR	GOVERNOR		
0477 PHOENIXVILLE WEST-1	GOVERNOR	GOVERNOR		
0478 PHOENIXVILLE WEST-2	GOVERNOR	GOVERNOR		
0479 PHOENIXVILLE WEST-3	GOVERNOR	GOVERNOR		
0515 EAST PIKELAND 1	GOVERNOR	GOVERNOR		
0520 EAST PIKELAND 2	GOVERNOR	GOVERNOR		
0521 EAST PIKELAND 3	GOVERNOR	GOVERNOR		
0525 WEST PIKELAND	GOVERNOR	GOVERNOR		
0530 POCOPSON	GOVERNOR	GOVERNOR		
0535 SADSBURY NORTH	GOVERNOR	GOVERNOR		
0540 SADSBURY SOUTH	GOVERNOR	GOVERNOR		
0545 WEST SADSBURY	GOVERNOR	GOVERNOR		
0550 SCHUYLKILL 1	GOVERNOR	GOVERNOR		
0555 SCHUYLKILL 2 0556 SCHUYLKILL 3	GOVERNOR GOVERNOR	GOVERNOR GOVERNOR		
0558 SCHUYLKILL 4	GOVERNOR	GOVERNOR		
0565 SPRING CITY 2				
0570 SPRING CITY 3	GOVERNOR GOVERNOR	GOVERNOR GOVERNOR		
		GOVERNOR		
0575 SPRING CITY 4 0580 THORNBURY 1	GOVERNOR			
	GOVERNOR	GOVERNOR		
0581 THORNBURY 2	GOVERNOR	GOVERNOR		
0585 TREDYFFRIN EAST-1	GOVERNOR	GOVERNOR		
0590 TREDYFFRIN EAST-2	GOVERNOR	GOVERNOR		
0595 TREDYFFRIN EAST-3	GOVERNOR	GOVERNOR		
0600 TREDYFFRIN EAST-4	GOVERNOR	GOVERNOR		
0605 TREDYFFRIN EAST-5	GOVERNOR	GOVERNOR		
0614 TREDYFFRIN MID-1	GOVERNOR	GOVERNOR		
0615 TREDYFFRIN MID - 2	GOVERNOR	GOVERNOR		
0616 TREDYFFRIN MID-3	GOVERNOR	GOVERNOR		
0617 TREDYFFRIN MID-4	GOVERNOR	GOVERNOR		
0618 TREDYFFRIN MID-5	GOVERNOR	GOVERNOR		
0619 TREDYFFRIN MID-6	GOVERNOR	GOVERNOR		
0620 TREDYFFRIN MID-7	GOVERNOR	GOVERNOR		
0630 TREDYFFRIN WEST-1	GOVERNOR	GOVERNOR		
0635 TREDYFFRIN WEST-2	GOVERNOR	GOVERNOR		
0640 TREDYFFRIN WEST-3	GOVERNOR	GOVERNOR		
0645 TREDYFFRIN WEST-4	GOVERNOR	GOVERNOR		
0647 TREDYFFRIN WEST-5	GOVERNOR	GOVERNOR		
0654 UWCHLAN 2	GOVERNOR	GOVERNOR		
0655 UWCHLAN 3	GOVERNOR	GOVERNOR		
0657 UWCHLAN 5	GOVERNOR GOVERNOR			
0658 UWCHLAN 6	GOVERNOR	GOVERNOR		

00501040104517	COVERNOR	00//50/100		
0659 UWCHLAN 7	GOVERNOR	GOVERNOR		
0660 UWCHLAN 8	GOVERNOR	GOVERNOR		
0661 UWCHLAN 9	GOVERNOR	GOVERNOR		
0665 UPPER UWCHLAN 1	GOVERNOR	GOVERNOR		
0666 UPPER UWCHLAN 2	GOVERNOR	GOVERNOR		
0667 UPPER UWCHLAN 3	GOVERNOR	GOVERNOR		
0670 VALLEY N-1	GOVERNOR	GOVERNOR		
0680 EAST VINCENT 1	GOVERNOR	GOVERNOR		
0681 EAST VINCENT 2	GOVERNOR	GOVERNOR		
0683 EAST VINCENT 4	GOVERNOR	GOVERNOR		
0690 WEST VINCENT 1	GOVERNOR	GOVERNOR		
0693 WEST VINCENT 2	GOVERNOR	GOVERNOR		
0695 WALLACE	GOVERNOR	GOVERNOR		
0700 WARWICK EAST	GOVERNOR	GOVERNOR		
0705 WARWICK WEST	GOVERNOR	GOVERNOR		
0710 WEST GROVE 1	GOVERNOR	GOVERNOR		
0720 WESTTOWN 1	GOVERNOR	GOVERNOR		
0725 WESTTOWN 2	GOVERNOR	GOVERNOR		
0730 WESTTOWN 3	GOVERNOR	GOVERNOR		
0730 WESTTOWN 3	GOVERNOR	GOVERNOR		
0734 WESTTOWN 5	GOVERNOR	GOVERNOR		
0735 EAST WHITELAND 1				
	GOVERNOR	GOVERNOR		
0740 EAST WHITELAND 2	GOVERNOR	GOVERNOR		
0745 EAST WHITELAND 3	GOVERNOR	GOVERNOR		
0750 EAST WHITELAND 4	GOVERNOR	GOVERNOR		
0754 EAST WHITELAND 6	GOVERNOR	GOVERNOR		
0759 WEST WHITELAND 1	GOVERNOR	GOVERNOR		
0760 WEST WHITELAND 2	GOVERNOR	GOVERNOR		
0761 WEST WHITELAND 3	GOVERNOR	GOVERNOR		
0762 WEST WHITELAND 4	GOVERNOR	GOVERNOR		
0763 WEST WHITELAND 5	GOVERNOR	GOVERNOR		
0764 WEST WHITELAND 6	GOVERNOR	GOVERNOR		
0765 WEST WHITELAND 7	GOVERNOR	GOVERNOR		
0770 WILLISTOWN NORTH-1	GOVERNOR	GOVERNOR		
0775 WILLISTOWN NORTH-2	GOVERNOR	GOVERNOR		
0780 WILLISTOWN NORTH-3	GOVERNOR	GOVERNOR		
0785 WILLISTOWN NORTH-4	GOVERNOR	GOVERNOR		
0790 WILLISTOWN NORTH-5	GOVERNOR	GOVERNOR		
0795 WILLISTOWN NORTH-6	GOVERNOR	GOVERNOR		
0800 WILLISTOWN SOUTH-1	GOVERNOR	GOVERNOR		
0805 WILLISTOWN SOUTH-2	GOVERNOR	GOVERNOR		
0806 WILLISTOWN SOUTH-3	GOVERNOR	GOVERNOR		
0810 WEST CHESTER 1	GOVERNOR	GOVERNOR		
0820 WEST CHESTER 2-E	GOVERNOR	GOVERNOR		
0835 WEST CHESTER 3	GOVERNOR	GOVERNOR		
0842 WEST CHESTER 4	GOVERNOR	GOVERNOR		
0846 WEST CHESTER 5	GOVERNOR	GOVERNOR		
0850 WEST CHESTER 6	GOVERNOR	GOVERNOR		
0860 WEST CHESTER 7	GOVERNOR	GOVERNOR		
0425 LOWER OXFORD E	US SENATOR, GOVERNOR	GOVERNOR		
0445 PARKESBURG SOUTH	US SENATOR, GOVERNOR	GOVERNOR		
0457 PENNSBURY SOUTH-2	US SENATOR, GOVERNOR	GOVERNOR		
0140 S COATESVILLE	US SENATOR, GOVERNOR	GOVERNOR		
0110 COATESVILLE 4-2	US SENATOR, GOVERNOR US SENATOR, GOVE			
0752 EAST WHITELAND 5	GOVERNOR	US SENATOR, GOVERNOR		
0656 UWCHLAN 4	GOVERNOR	US SENATOR, GOVERNOR		

0653 UWCHLAN 1	GOVERNOR	GOVERNOR, CONGRESS 6TH
0310 KENNETT SQUARE S-1	GOVERNOR	GOVERNOR, CONGRESS 6TH
0090 COATESVILLE 3	US SENATOR	US SENATOR
0120 COATESVILLE 5	US SENATOR	US SENATOR
0370 MODENA	CONGRESS 6TH DISTRICT	CONGRESS 6TH DISTRICT

The total number of precincts showing the lowest/highest pattern is 215 of 228 total precincts. This is 94% of all precincts and is very concerning. For the Governor race specifically, 212 of 228 precincts show the pattern, or 93%. To see all of the 2018 precinct reports, CLICK HERE.

How do you explain this pattern happening significantly in the Republican Governor races in both the 2014 and 2018 General Elections with two different candidates? Why did Republican voters in Chester County not want to vote for their Governor candidates?

The outcome of the 2018 General Election in Chester County was vastly different than 2014. Republicans lost every race by large numbers that election except for two Representatives in the General Assembly (13th and 26th) and one Representative in Congress 7th District candidate. What happened that Republicans would lose so badly? Was it a natural outcome, or was something else at play given the governor pattern going through almost every precinct yet again? If the governor race was impacted by vote manipulation, could other races have been impacted? See the 2018 cumulative report below:

\*How do you explain Democrate

						*How do you explain Democrats
SUMMARY REPORT	OFFICIAL RESUL	TS				winning the Governor race in
RUN DATE:11/16/18	GENERAL ELECTI		2018			2014 by 5,604 votes, and then in
RUN TIME:12:28 PM	CHESTER COUNTY	, PA				2018 they win by 57,339 votes?
				VOTES	PERCENT	This is a difference of over
	TS COUNTED (OF 228 RED VOTERS - TOTAL				100.00	50,000 more votes gained by
	CAST - TOTAL					Democrats in Chester County in
	URNOUT - TOTAL .			,	66.58	2018. Was this natural? Look at
STRAIGHT	DARTV					the difference in straight party
	NOT MORE THAN 1					voting between 2018 and 2014.
	TIC (DEM)				56.19	_
	CAN (REP) GRN)				43.45 .12	50,000 more Democrats voted
	RIAN (LIB)			349		straight party verses 15,000
						more Republicans compared to
	TATES SENATOR NOT MORE THAN 1					2014.
	SEY JR (DEM)			140,138	59.18	
	RLETTA (REP)					
	LE (GRN)					DEMS WIN BY
	KERNS JR (LIB) .	: : :	: :	2,613 73		+47,758 VOTES
GOV & LT	GOV NOT MORE THAN 1					
	F (DEM)			145,212	61.30	
	WAGNER (REP)			87,873		
	OVER (GRN)				.52	DEMS WIN BY
	RAWCHUK (LIB)			2,448 104		+57,339 VOTES
WKITE-1	N			104	.04	0.,000 . 0.20
	TATIVE IN CONGRESS	6TH DIST	RICT			
	NOT MORE THAN 1			130 804	F8 00	DEMO MINI DV
	CAULEY (REP)			139,804 97,054		DEMS WIN BY
	N			146	.06	+42,750 VOTES

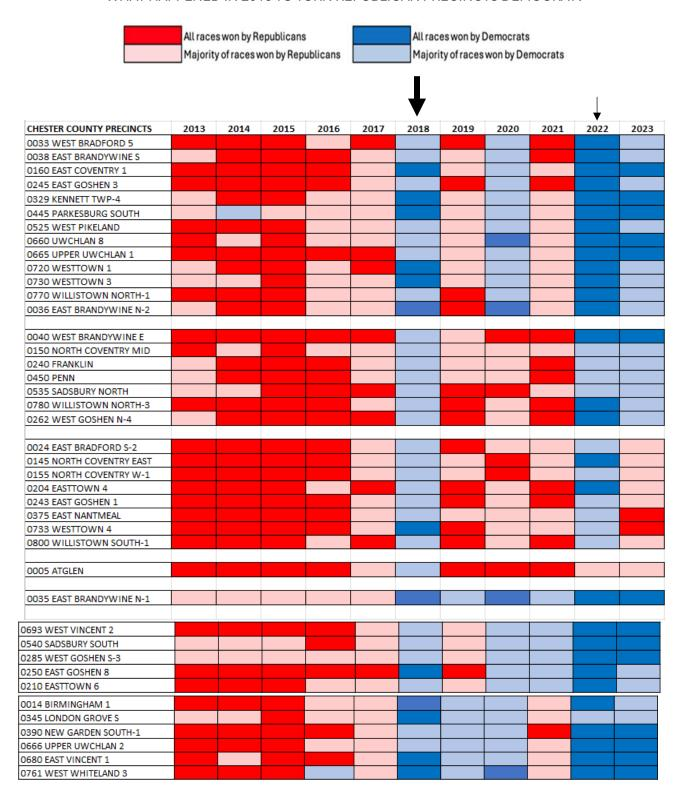
SENATOR IN THE GENERAL		MBL	Y 26T	H DI	STRIC	T	
VOTE FOR NOT MORE THAN TIM KEARNEY (DEM)						6,478	52.36
THOMAS J MCGARRIGLE S WRITE-IN			: :	:	:	5,888 7	47.59 .06
SENATOR IN THE GENERAL	ASSE	EMBL	Y 44T	H DI	STRIC	т	
VOTE FOR NOT MORE THAN KATIE MUTH (DEM)						31.698	51.84
JOHN RAFFERTY (REP) .		-				31,698 29,416 30	48.11
WRITE-IN							
REPRESENTATIVE IN THE VOTE FOR NOT MORE THAN	1		ASSEM	BLY	13TH	DISTRICT	
SUE WALKER (DEM) JOHN LAWRENCE (REP) .	-	:	: :	:	•	10,905	45.01 53.69
DOMINIC J PIROCCHI (L WRITE-IN	IB)	-		-		10,905 13,009 306 10	1.26
					_		.04
REPRESENTATIVE IN THE VOTE FOR NOT MORE THAN		RAL	ASSEM	BLY	26TH	DISTRICT	
PAM HACKER (DEM) TIM HENNESSEY (REP) .			: :			11,099 13,783	44.55 55.33
WRITE-IN						30	.12
REPRESENTATIVE IN THE		RAL	ASSEM	BLY	74TH	DISTRICT	
VOTE FOR NOT MORE THAN DAN K WILLIAMS (DEM).						14,826	
AMBER LITTLE-TURNER ( WRITE-IN			: :	:	:	9,294 42	38.47 .17
REPRESENTATIVE IN THE	GENER	RAI	ASSEM	BLY	155TH	DISTRIC	г
VOTE FOR NOT MORE THAN	1						
DANIELLE FRIEL OTTEN BECKY CORBIN (REP) .	(DEM)		: :		:	18,434 15,300	
	•			•	•	30	.09
REPRESENTATIVE IN THE VOTE FOR NOT MORE THAN		RAL	ASSEM	BLY	156TH	DISTRIC	Γ
CAROLYN COMITTA (DEM)		-				17,923	56.48
NICHOLAS J DEMINSKI ( WRITE-IN			: :	:	:	13,792 17	43.46 .05
REPRESENTATIVE IN THE	GENER	RAL	ASSEM	BLY	157TH	DISTRICT	г
VOTE FOR NOT MORE THAN MELISSA SHUSTERMAN (D						14,524	57.07
WARREN KAMPF (REP) .	•	-			-	10,908	42.86
WK11L-1W	WRITE-IN						
							_
REPRESENTATIVE IN THE VOTE FOR NOT MORE THAN	1		ASSEM				
VOTE FOR NOT MORE THAN CHRISTINA SAPPEY (DEM ERIC ROE (REP)	1					15,641	53.40
VOTE FOR NOT MORE THAN	) .	:		:			53.40
VOTE FOR NOT MORE THAN CHRISTINA SAPPEY (DEM ERIC ROE (REP) WRITE-IN REPRESENTATIVE IN THE	1 ) . GENEF	:	: :	:	:	15,641 13,628 24	53.40 46.52 .08
VOTE FOR NOT MORE THAN CHRISTINA SAPPEY (DEM ERIC ROE (REP)	1 ) . GENEF 1	RAL	  ASSEM	BLY	160TH	15,641 13,628 24 DISTRICT	53.40 46.52 .08
VOTE FOR NOT MORE THAN CHRISTINA SAPPEY (DEM ERIC ROE (REP)	1 ) · · · GENEF 1 ·	RAL	ASSEM	BLY	160TH	15,641 13,628 24 DISTRICT	53.40 46.52 .08
VOTE FOR NOT MORE THAN CHRISTINA SAPPEY (DEM ERIC ROE (REP)	1 ) GENEF 1 .	RAL	ASSEM	BLY	160TH	15,641 13,628 24 DISTRICT 6,005 4,280 6	53.40 46.52 .08 T 58.35 41.59 .06
VOTE FOR NOT MORE THAN CHRISTINA SAPPEY (DEM ERIC ROE (REP)	GENER	RAL	ASSEM	BLY	160TH	15,641 13,628 24 DISTRICT 6,005 4,280 6	53.40 46.52 .08 T 58.35 41.59 .06
VOTE FOR NOT MORE THAN CHRISTINA SAPPEY (DEM ERIC ROE (REP)	GENER	RAL	ASSEM	BLY	160TH	15,641 13,628 24 DISTRICT 6,005 4,280 6	53.40 46.52 .08 T 58.35 41.59 .06
VOTE FOR NOT MORE THAN CHRISTINA SAPPEY (DEM ERIC ROE (REP)	1 )	RAL	ASSEM  ASSEM  ASSE	BLY  MBLY	160TH	15,641 13,628 24 DISTRICT 6,005 4,280 6	53.40 46.52 .08 T 58.35 41.59 .06
VOTE FOR NOT MORE THAN CHRISTINA SAPPEY (DEM ERIC ROE (REP)	GENER GENER 1	RAL	ASSEM  ASSEM  ASSEI  ASSEI	BLY  MBLY  TRIC	160TH	15,641 13,628 24 DISTRICT 6,005 4,280 6 TH DISTRI 17,109 15,700 36	53.40 46.52 .08 F 58.35 41.59 .06 CT 52.09 47.80 .11
VOTE FOR NOT MORE THAN CHRISTINA SAPPEY (DEM ERIC ROE (REP)	GENER GENER 1	RAL	ASSEM  ASSEM  ASSEI  ASSEI	BLY  MBLY  TRIC	160TH	15,641 13,628 24 DISTRICT 6,005 4,280 6 TH DISTRI 17,109 15,700 36	53.40 46.52 .08 F 58.35 41.59 .06 CT 52.09 47.80 .11
VOTE FOR NOT MORE THAN CHRISTINA SAPPEY (DEM ERIC ROE (REP)	GENER 1	RAL	ASSEM  ASSEI  AS	BLY  MBLY  TRIC		15,641 13,628 24 DISTRICT 6,005 4,280 6 TH DISTRI 17,109 15,700 36	53.40 46.52 .08 T 58.35 41.59 .06 CT 52.09 47.80 .11 48.08 49.38
VOTE FOR NOT MORE THAN CHRISTINA SAPPEY (DEM ERIC ROE (REP)	GENER 1 	RAL	ASSEM  ASSEM  ASSEM  DISC  CONTRACTOR	BLY		15,641 13,628 24 DISTRICT 6,005 4,280 6 TH DISTRI 17,109 15,700 36	53.40 46.52 .08 T 58.35 41.59 .06 CT 52.09 47.80 .11 48.08 49.38 1.05 1.41
VOTE FOR NOT MORE THAN CHRISTINA SAPPEY (DEM ERIC ROE (REP)	GENER 1		ASSEM  ASSEI  AS	BLY  MBLY  TRIC		15,641 13,628 24 DISTRICT 6,005 4,280 6 TH DISTRI 17,109 15,700 36 22,066 22,662 484 648 36	53.40 46.52 .08 T 58.35 41.59 .06 CT 52.09 47.80 .11 48.08 49.38 1.05 1.41
VOTE FOR NOT MORE THAN CHRISTINA SAPPEY (DEM ERIC ROE (REP)	GENEF 1 	RAL	ASSEM  ASSEM  ASSEM  ASSEM  TREDY	BLY  MBLY  TRIC	160TH	15,641 13,628 24 I DISTRICT 6,005 4,280 6 TH DISTRI 17,109 15,700 36 22,066 22,662 484 648 36	53.40 46.52 .08 T 58.35 41.59 .06 CT 52.09 47.80 .11 48.08 49.38 1.05 1.41 .08
VOTE FOR NOT MORE THAN CHRISTINA SAPPEY (DEM ERIC ROE (REP)	GENER 1	RAL	ASSEM  ASSEI  ASSEI  ASSEI  TREDY	BLY  TRICE  TRIC	160TH	15,641 13,628 24 I DISTRICT 6,005 4,280 6 TH DISTRI 17,109 15,700 36 22,066 22,662 484 648 36	53.40 46.52 .08 T 58.35 41.59 .06 CT 52.09 47.80 .11 48.08 49.38 1.05 1.41 .08
VOTE FOR NOT MORE THAN CHRISTINA SAPPEY (DEM ERIC ROE (REP)	GENEF 1 GENER 1 GENE 1 1 GENE 1 1 GENE 1 1 GENE 1 1 1 GENE 1 1 1 1 1 1 1 1 1 1 1 1 1 1 1 1 1 1	RAL	ASSEM  ASSE  ASSE   TREDY	BLY  TRICE  TRIC	160TH	15,641 13,628 24 DISTRICT 6,005 4,280 6 TH DISTRI 17,109 15,700 36 22,066 22,662 484 648 36	53.40 46.52 .08 T 58.35 41.59 .06 CT 52.09 47.80 .11 48.08 49.38 1.05 1.41 .08
VOTE FOR NOT MORE THAN CHRISTINA SAPPEY (DEM ERIC ROE (REP)	GENEF 1	RAL	ASSEM  ASSEI  ASSEI  ASSEI  TREDY	BLY  TRICE  TRIC	160TH	15,641 13,628 24 I DISTRICT 6,005 4,280 6 TH DISTRI 17,109 15,700 36 22,066 22,662 484 648 36	53.40 46.52 .08 T 58.35 41.59 .06 CT 52.09 47.80 .11 48.08 49.38 1.05 1.41 .08
VOTE FOR NOT MORE THAN CHRISTINA SAPPEY (DEM ERIC ROE (REP)	GENER 1		ASSEM  ASSEI  ASSEI  TREDY	BLY	160TH	15,641 13,628 24 I DISTRICT 6,005 4,280 6 IH DISTRI 17,109 15,700 36 22,066 22,662 484 648 36 WNSHIP 9,048 6,863 20	53.40 46.52 .08 7 58.35 41.59 .06 CT 52.09 47.80 .11 48.08 49.38 1.05 1.41 .08
VOTE FOR NOT MORE THAN CHRISTINA SAPPEY (DEM ERIC ROE (REP)	GENER  GENER  1  GENER  1		ASSEM  ASSEI  ASSEI  ASSEI  TREDY	BLY	160TH	15,641 13,628 24 I DISTRICT 6,005 4,280 6 TH DISTRI 17,109 15,700 36 22,066 22,662 484 648 36 WNSHIP 9,048 6,863 20	53.40 46.52 .08 7 58.35 41.59 .06 CT 52.09 47.80 .11 48.08 49.38 1.05 1.41 .08
VOTE FOR NOT MORE THAN CHRISTINA SAPPEY (DEM ERIC ROE (REP)	1 )		ASSEM  ASSEI  ASSEI  TREDY	BLY	160TH	15,641 13,628 24 I DISTRICT 6,005 4,280 6 TH DISTRI 17,109 15,700 36 22,066 22,662 484 648 36 WNSHIP 9,048 6,863 20 1,056 571	53.40 46.52 .08 7 58.35 41.59 .06 CT 52.09 47.80 .11 48.08 49.38 1.05 1.41 .08 56.79 43.08 .13
VOTE FOR NOT MORE THAN CHRISTINA SAPPEY (DEM ERIC ROE (REP)	1 )		ASSEM  ASSEI  ASSEI  ASSEI  TREDY	BLY  MBLY  TRIC   FFRI	160TH	15,641 13,628 24 I DISTRICT 6,005 4,280 6 TH DISTRI 17,109 15,700 36 22,066 22,662 484 648 36 WNSHIP 9,048 6,863 20 1,056 571	53.40 46.52 .08 7 58.35 41.59 .06 CT 52.09 47.80 .11 48.08 49.38 1.05 1.41 .08 56.79 43.08 .13
VOTE FOR NOT MORE THAN CHRISTINA SAPPEY (DEM ERIC ROE (REP)	1 )		ASSEM  ASSEI  ASSEI  TREDY	BLY  MBLY  TRIC   FFRI	160TH	15,641 13,628 24 I DISTRICT 6,005 4,280 6 TH DISTRI 17,109 15,700 36 22,066 22,662 484 648 36 WNSHIP 9,048 6,863 20 1,056 571	53.40 46.52 .08 7 58.35 41.59 .06 CT 52.09 47.80 .11 48.08 49.38 1.05 1.41 .08
VOTE FOR NOT MORE THAN CHRISTINA SAPPEY (DEM ERIC ROE (REP)	GENER  GENER  1  GENER  1		ASSEM  ASSEI  ASSEI  ASSEI  TREDY	BLY  TRICE  TRIC	160TH	15,641 13,628 24 I DISTRICT 6,005 4,280 6 TH DISTRI 17,109 15,700 36 22,066 22,662 484 648 36 WNSHIP 9,048 6,863 20 1,056 571 1,155 482	53.40 46.52 .08 7 58.35 41.59 .06 CT 52.09 47.80 .11 48.08 49.38 1.05 1.41 .08 56.79 43.08 .13 64.90 35.10
VOTE FOR NOT MORE THAN CHRISTINA SAPPEY (DEM ERIC ROE (REP)	1 )	RAL	ASSEM  ASSEI  ASSEI  TREDY	BLY  TRICE  TRIC	160TH	15,641 13,628 24 DISTRICT 6,005 4,280 6 TH DISTRI 17,109 15,700 36 22,066 22,662 484 648 36 WNSHIP 9,048 6,863 20 1,056 571 1,155 482	53.40 46.52 .08 7 58.35 41.59 .06 CT 52.09 47.80 .11 48.08 49.38 1.05 1.41 .08 56.79 43.08 .13

\*How do you explain the difference in Democrat straight party voters from the 2016 Presidential election to the 2018 Governor race? In 2016 in Chester County, 66,810 Democrats voted straight party. In 2018, 85,199 voted straight party. This means that 18,389 more Democrats voted straight party in the Midterm election than the Presidential election of 2016. Isn't turnout usually much higher in Presidential elections than Midterm elections?

The Republicans lost straight party voters from 2016 to 2018. In 2016, 67,333 straight party voters voted in the Presidential election. In 2018, 65,880 voted straight party. This is a loss of 1,453 straight party voters. Would this seem more natural?

In 2018, very strange precinct behaviors were noticed. Precincts that were historically Republican were suddenly voting Democrat. See the chart below:

### WHAT HAPPENED IN 2018 TO TURN REPUBLICAN PRECINCTS DEMOCRAT?



Why do so many Republican precincts that turned Democrat in 2018, turn back Republican again in 2019? Are these precinct behaviors natural? Is something else going on in the future 2022 Governor race as well?

**2022:** In 2022, the lowest/highest and lowest vote total patterns emerge for the third consecutive Governor's race, impacting Republican Gubernatorial Candidate Doug Mastriano. Mastriano received the lowest Republican vote total in 225 of 230 precincts. The difference in 2022 is this is the first Governor's race where mail-in ballots were used. Even with mail-in ballots, the patterns continued. What does this say to those in the Republican Party who think that more mail-in ballots are the answer to winning elections? See an example precinct below showing the lowest/highest and lowest vote total pattern:

# Precinct Summary Results Report 2022 General Election

OFFICIAL RESULTS

November 8, 2022

**Chester County** 

### 065 Charlestown

STATISTICS					
	TOTAL	Election Day	Absentee/M ail-in	Provisional	
Registered Voters - Total	4,714				
Ballots Cast - Total	3,304	2,225	1,048	31	
Ballots Cast - Blank	0	0	0	0	
Voter Turnout - Total	70.09%				

#### United States Senator

Vote For 1

	TOTAL	Election Day	Absentee/ Mail-in	Provisional
DEM John Fetterman	1,924	1,068	834	22
REP Mehmet Oz	1,282	1,079	196	7
LIB Erik Gerhardt	57	46	10	1
GRN Richard L. Weiss	14	11	2	1
KEY Daniel Wassmer	12	7	5	0
Write-In Totals	5	5	0	0

### Governor and Lieutenant Governor

Vote For 1

	TOTAL	Election Day	Absentee/ Mail-in	Provisional
DEM Josh Shapiro and Austin Davis	2,110	1,200	888	22
REP Douglas V. Mastriano and Carrie Lewis	1,125	975	144	6
LIB Matt Hackenburg and Tim McMaster	29	24	4	1
GRN Christina DiGiulio and Michael Bagdes-	12	10	1	1
KEY Joe Soloski and Nicole Shultz	7	4	3	0
Write-In Totals	4	4	0	0

Highest vote total of all Democrat candidates in this precinct.

Lowest vote total of all Republican candidates in this precinct.

### 065 Charlestown

### Representative in Congress 6th District

Vote For 1

	TOTAL	Election Day	Absentee/ Mail-in	Provisional
DEM Chrissy Houlahan	1,991	1,112	855	24
REP Guy Ciarrocchi	1,300	1,102	191	7
Write-In Totals	5	5	0	0

### Senator in the General Assembly 44th District

Vote For 1

	TOTAL	Election Day	Absentee/ Mail-in	Provisional
DEM Katie Muth	1,906	1,064	822	20
REP Jessica Florio	1,365	1,146	211	8
Write-In Totals	3	3	0	0

### Representative in the General Assembly 167th District

Vote For 1

	TOTAL	Election Day	Absentee/ Mail-in	Provisional
DEM Kristine C. Howard	1,917	1,061	835	21
REP Gail Newman	1,336	1,132	196	8
Write-In Totals	10	8	2	0

To see the above precinct report, <u>CLICK HERE</u>.

Which precincts in Chester County gave the Republican Governor Candidate the lowest vote total in 2022? See the following chart:

CHESTER COUNTY PRECINCTS	2022 WORST PERFORMING REPUBLICAN
0005 ATGLEN	GOVERNOR
0010 AVONDALE	GOVERNOR
0014 BIRMINGHAM 1	GOVERNOR
0015 BIRMINGHAM 2	GOVERNOR
0020 EAST BRADFORD N-1	GOVERNOR
0021 EAST BRADFORD N-2	GOVERNOR
0023 EAST BRADFORD S-1	GOVERNOR
0024 EAST BRADFORD S-2	GOVERNOR
0025 WEST BRADFORD 1	GOVERNOR
0030 WEST BRADFORD 2	GOVERNOR
0031 WEST BRADFORD 3	GOVERNOR
0032 WEST BRADFORD 4	GOVERNOR
0033 WEST BRADFORD 5	GOVERNOR
0035 EAST BRANDYWINE N-1	GOVERNOR
0036 EAST BRANDYWINE N-2	GOVERNOR
0038 EAST BRANDYWINE S	GOVERNOR
0040 WEST BRANDYWINE E	GOVERNOR
0041 WEST BRANDYWINE E-2	GOVERNOR
0043 WEST BRANDYWINE W	GOVERNOR
0045 CALN 1	GOVERNOR
0053 CALN 3	GOVERNOR
0054 CALN 4	GOVERNOR
0055 EAST CALN 1	GOVERNOR
0056 EAST CALN 2	GOVERNOR

0060 WEST CALN 1	COVERNOR
0060 WEST CALN 1 0061 WEST CALN 2	GOVERNOR GOVERNOR
0065 CHARLESTOWN	GOVERNOR
0070 COATESVILLE 1	GOVERNOR
0140 S COATESVILLE 0145 NORTH COVENTRY EAST	GOVERNOR
	GOVERNOR
0150 NORTH COVENTRY MID	GOVERNOR
0155 NORTH COVENTRY W-1	GOVERNOR
0156 NORTH COVENTRY W-2	GOVERNOR
0160 EAST COVENTRY 1	GOVERNOR
0165 EAST COVENTRY 2	GOVERNOR
0170 SOUTH COVENTRY	GOVERNOR
0175 E DOWNINGTOWN E	GOVERNOR
0180 E DOWNINGTOWN W	GOVERNOR
0185 W DOWNINGTOWN N	GOVERNOR
0190 W DOWNINGTOWN S	GOVERNOR
0195 EASTTOWN 1	GOVERNOR
0198 EASTTOWN 2	GOVERNOR
0201 EASTTOWN 3	GOVERNOR
0204 EASTTOWN 4	GOVERNOR
0207 EASTTOWN 5	GOVERNOR
0210 EASTTOWN 6	GOVERNOR
0213 EASTTOWN 7	GOVERNOR
0215 ELK	GOVERNOR
0220 ELVERSON	GOVERNOR
0225 EAST FALLOWFIELD E	GOVERNOR
0230 EAST FALLOWFIELD W	GOVERNOR
0235 WEST FALLOWFIELD	GOVERNOR
0240 FRANKLIN	GOVERNOR
0243 EAST GOSHEN 1	GOVERNOR
0244 EAST GOSHEN 2	GOVERNOR
0245 EAST GOSHEN 3	GOVERNOR
0246 EAST GOSHEN 4	GOVERNOR
0247 EAST GOSHEN 5	GOVERNOR
0248 EAST GOSHEN 6	GOVERNOR
0249 EAST GOSHEN 7	GOVERNOR
0250 EAST GOSHEN 8	GOVERNOR
0251 EAST GOSHEN 9	GOVERNOR
0255 WEST GOSHEN N-1	GOVERNOR
0260 WEST GOSHEN N-2	GOVERNOR
0261 WEST GOSHEN N-3	GOVERNOR
0262 WEST GOSHEN N-4	GOVERNOR
0265 WEST GOSHEN M-1	GOVERNOR
0270 WEST GOSHEN M-2	GOVERNOR
0275 WEST GOSHEN S-1	GOVERNOR
0280 WEST GOSHEN S-2	GOVERNOR
0285 WEST GOSHEN S-3	GOVERNOR
0286 WEST GOSHEN S-4	GOVERNOR
0290 HIGHLAND	GOVERNOR
0295 HONEY BROOK BORO	GOVERNOR
0300 HONEY BROOK TWP 1	GOVERNOR
0301 HONEY BROOK TWP 2	GOVERNOR
0305 KENNETT SQ. NORTH	GOVERNOR
0310 KENNETT SQUARE S-1	GOVERNOR
0315 KENNETT SQUARE S-2	GOVERNOR
0320 KENNETT TWP-1	GOVERNOR
0325 KENNETT TWP-2	GOVERNOR
0328 KENNETT TWP 3	GOVERNOR

0329 KENNETT TWP-4	GOVERNOR
0330 LONDON BRITAIN	GOVERNOR
0335 LONDONDERRY	GOVERNOR
0340 LONDON GROVE CH	GOVERNOR
0345 LONDON GROVE ST	GOVERNOR
0350 MALVERN	GOVERNOR
0355 EAST MARLBOROUGH E	GOVERNOR
0356 EAST MARLBOROUGH S	GOVERNOR
0360 EAST MARLBOROUGH W	GOVERNOR
0365 WEST MARLBOROUGH	GOVERNOR
0370 MODENA	GOVERNOR
0375 EAST NANTMEAL	GOVERNOR
0380 WEST NANTMEAL	GOVERNOR
0385 NEW GARDEN NORTH	GOVERNOR
0390 NEW GARDEN NORTH	GOVERNOR
0391 NEW GARDEN SOUTH-2	GOVERNOR
0395 NEW LONDON	GOVERNOR
0400 NEWLIN	GOVERNOR
0405 EAST NOTTINGHAM	GOVERNOR
0405 EAST NOTTINGHAM W	GOVERNOR
0410 WEST NOTTINGHAM W	GOVERNOR
0415 OXFORD EAST	GOVERNOR
0420 OXFORD WEST	GOVERNOR
0425 LOWER OXFORD E	GOVERNOR
0430 LOWER OXFORD WEST	GOVERNOR
0435 UPPER OXFORD	GOVERNOR
0445 PARKESBURG SOUTH	GOVERNOR
0450 PENN	GOVERNOR
0453 PENNSBURY N-1	GOVERNOR
0454 PENNSBURY NORTH-2	GOVERNOR
0456 PENNSBURY SOUTH-1	GOVERNOR
0457 PENNSBURY SOUTH-2	GOVERNOR
0461 PHOENIXVILLE NORTH-1	GOVERNOR
0462 PHOENIXVILLE NORTH-2	GOVERNOR
0463 PHOENIXVILLE NORTH-3	GOVERNOR
0467 PHOENIXVILLE M-1	GOVERNOR
0468 PHOENIXVILLE M-2	GOVERNOR
0469 PHOENIXVILLE M-3	GOVERNOR
0472 PHOENIXVILLE EAST-1	GOVERNOR
0473 PHOENIXVILLE EAST-2	GOVERNOR
0474 PHOENIXVILLE EAST-3	GOVERNOR
0477 PHOENIXVILLE WEST-1	GOVERNOR
0478 PHOENIXVILLE WEST-2	GOVERNOR
0479 PHOENIXVILLE WEST-3	GOVERNOR
0515 EAST PIKELAND 1	GOVERNOR
0520 EAST PIKELAND 2	GOVERNOR
0521 EAST PIKELAND 3	GOVERNOR
0525 WEST PIKELAND	GOVERNOR
0530 POCOPSON	GOVERNOR
0535 SADSBURY NORTH	GOVERNOR
0540 SADSBURY SOUTH	GOVERNOR
0545 WEST SADSBURY	GOVERNOR
0550 SCHUYLKILL 1	GOVERNOR
0555 SCHUYLKILL 2	GOVERNOR
0556 SCHUYLKILL 3	GOVERNOR
0558 SCHUYLKILL 4	GOVERNOR
0560 SPRING CITY 1	GOVERNOR
0565 SPRING CITY 2	GOVERNOR
0570 SPRING CITY 3	GOVERNOR

1575 SPRING CITY 4		
0581 THORNBURY 2 0595 TREDYFFRIN EAST-1 0596 TREDYFFRIN EAST-2 0596 TREDYFRIN EAST-3 0596 TREDYFRIN EAST-4 0600 TREDYFRIN EAST-5 0600 TREDYFRIN EAST-5 0600 TREDYFRIN EAST-5 0600 TREDYFRIN EAST-5 0600 TREDYFRIN MID-1 0614 TREDYFRIN MID-1 0615 TREDYFRIN MID-3 0616 TREDYFRIN MID-3 0616 TREDYFRIN MID-3 0616 TREDYFRIN MID-4 0618 TREDYFRIN MID-5 0619 TREDYFRIN MID-5 0619 TREDYFRIN MID-5 0619 TREDYFRIN MID-7 0619 TREDYFRIN MID-7 0619 TREDYFRIN MID-7 0620 TREDYFRIN MID-7 0620 TREDYFRIN MID-7 0620 TREDYFRIN MID-7 0630 TREDYFRIN WEST-2 0640 TREDYFRIN WEST-2 0640 TREDYFRIN WEST-2 0640 TREDYFRIN WEST-3 0640 TREDYFRIN WES		
0585 TREDYFRIN EAST-1 0590 TREDYFRIN EAST-2 0595 TREDYFRIN EAST-3 0600 TREDYFRIN EAST-3 0600 TREDYFRIN EAST-5 0600 TREDYFRIN MID-1 0600 TREDYFRIN MID-1 0615 TREDYFRIN MID-2 0616 TREDYFRIN MID-3 0617 TREDYFRIN MID-3 0617 TREDYFRIN MID-5 0617 TREDYFRIN MID-5 0618 TREDYFRIN MID-5 0619 TREDYFRIN MID-5 0619 TREDYFRIN MID-7 0600 TREDYFRIN WEST-1 0600 TREDYFRIN WEST-1 0600 TREDYFRIN WEST-2 0600 TREDYFRIN WEST-3 0600 TREDYFRIN		
0.590 TREDYFRIN EAST-2 0.595 TREDYFRIN EAST-3 0.595 TREDYFRIN EAST-4 0.595 TREDYFRIN EAST-4 0.600 TREDYFRIN EAST-5 0.614 TREDYFRIN EAST-5 0.614 TREDYFRIN EAST-5 0.614 TREDYFRIN MID-1 0.615 TREDYFRIN MID-2 0.615 TREDYFRIN MID-2 0.615 TREDYFRIN MID-3 0.616 TREDYFRIN MID-3 0.617 TREDYFRIN MID-3 0.618 TREDYFRIN MID-5 0.618 TREDYFRIN MID-5 0.618 TREDYFRIN MID-5 0.618 TREDYFRIN MID-6 0.618 TREDYFRIN MID-7 0.619 TREDYFRIN MID-7 0.610 TREDYFRIN MID-7 0.610 TREDYFRIN MID-7 0.620 TREDYFRIN MID-7 0.620 TREDYFRIN WEST-1 0.600 TREDYFRIN WEST-1 0.600 TREDYFRIN WEST-1 0.600 TREDYFRIN WEST-2 0.600 TREDYFRIN WEST-2 0.600 TREDYFRIN WEST-2 0.600 TREDYFRIN WEST-3 0.600 TREDYFRI		GOVERNOR
0595 TREDYFFRIN EAST-3         GOVERNOR           0600 TREDYFFRIN EAST-5         GOVERNOR           0614 TREDYFFRIN EAST-5         GOVERNOR           0615 TREDYFFRIN MID-1         GOVERNOR           0616 TREDYFFRIN MID-2         GOVERNOR           0616 TREDYFFRIN MID-3         GOVERNOR           0617 TREDYFRIN MID-4         GOVERNOR           0618 TREDYFFRIN MID-5         GOVERNOR           0619 TREDYFFRIN MID-7         GOVERNOR           0620 TREDYFRIN MID-7         GOVERNOR           0630 TREDYFFRIN WEST-1         GOVERNOR           0635 TREDYFFRIN WEST-2         GOVERNOR           0640 TREDYFFRIN WEST-3         GOVERNOR           0645 TREDYFFRIN WEST-3         GOVERNOR           0645 TREDYFFRIN WEST-4         GOVERNOR           0645 TREDYFFRIN WEST-5         GOVERNOR           0654 DWCHLAN 1         GOVERNOR           0655 UWCHLAN 3         GOVERNOR           0656 UWCHLAN 3         GOVERNOR           0656 UWCHLAN 6         GOVERNOR           0658 UWCHLAN 6         GOVERNOR           0658 UWCHLAN 7         GOVERNOR           0660 UWCHLAN 8         GOVERNOR           0661 UWCHLAN 9         GOVERNOR           0662 UPPER UWCHLAN 1         GOVERNOR		
0600 TREDYFFRIN EAST-4 0605 TREDYFFRIN MID-1 06015 TREDYFFRIN MID-1 0615 TREDYFFRIN MID-2 0616 TREDYFFRIN MID-3 0616 TREDYFRIN MID-3 0616 TREDYFRIN MID-3 0616 TREDYFRIN MID-3 0617 TREDYFRIN MID-4 0618 TREDYFFRIN MID-5 0618 TREDYFFRIN MID-5 0618 TREDYFFRIN MID-5 0619 TREDYFFRIN MID-6 0620 TREDYFRIN MID-7 0620 TREDYFRIN MID-7 0620 TREDYFRIN MID-7 0630 TREDYFRIN WEST-1 0630 TREDYFRIN WEST-2 0630 TREDYFRIN WEST-2 0640 TREDYFRIN WEST-3 0640 TREDYFRIN WEST-3 0645 TREDYFRIN WEST-3 0655 UWCHLAN 1 0655 UWCHLAN 1 0655 UWCHLAN 3 0656 UWCHLAN 4 0657 UWCHLAN 5 0658 UWCHLAN 6 0659 UWCHLAN 7 0658 UWCHLAN 7 0658 UWCHLAN 8 0669 UWCHLAN 9 0660 UWCHLAN 9 0660 UWCHLAN 9 0660 UWCHLAN 1 0660 UWCHLAN 1 0660 UWCHLAN 1 0660 UWCHLAN 1 0660 UWCHLAN 3 0660 UWCHLAN 1 0660 UWCHLAN 3 0660 UWCHLAN 1 0660 UWCHLAN 1 0660 UWCHLAN 1 0660 UWCHLAN 3 0600 UWCHLAN 1 0660 UWCHLAN 3 0600 UWCHLAN 1 0660 UWCHLAN 1 0660 UWCHLAN 3 0600 UWCHLAN 1 0660 UWCHLAN 3 0600 UWCHLAN 1 0660 UWCHLAN 3 0600 UWCHLAN 3 0600 UWCHLAN 1 0660 UWCHLAN 3 0600 UWCHLAN 3 0600 UWCHLAN 1 0660 UWCHLAN 3 0600 UWCHLAN 3 0600 UWCHLAN 1 0660 UWCHLAN 3 0600 UWCHLAN 3 0600 UWCHLAN 3 0600 UWCHLAN 3 0600 UWCHLAN 1 0600 UWCHLAN 3 0600 UWCH	0590 TREDYFFRIN EAST-2	GOVERNOR
0605 TREDYFRIN MID-1 0614 TREDYFRIN MID-2 0616 TREDYFRIN MID-2 0616 TREDYFRIN MID-3 0616 TREDYFRIN MID-3 0616 TREDYFRIN MID-3 0617 TREDYFRIN MID-4 0618 TREDYFRIN MID-4 0618 TREDYFRIN MID-5 0619 TREDYFRIN MID-5 0619 TREDYFRIN MID-6 0620 TREDYFRIN MID-7 0630 TREDYFRIN MID-7 0630 TREDYFRIN MID-7 0630 TREDYFRIN MID-7 0630 TREDYFRIN WEST-1 0630 TREDYFRIN WEST-2 0640 TREDYFRIN WEST-2 0640 TREDYFRIN WEST-3 0640 TREDYFRIN WEST-3 0640 TREDYFRIN WEST-3 0641 TREDYFRIN WEST-3 0641 TREDYFRIN WEST-4 0645 TREDYFRIN WEST-5 0640 TREDYFRIN WEST-5 0653 UWCHLAN 1 0654 UWCHLAN 2 0656 UWCHLAN 3 0656 UWCHLAN 3 0656 UWCHLAN 4 0657 UWCHLAN 5 0658 UWCHLAN 6 0658 UWCHLAN 7 0660 UWCHLAN 8 0658 UWCHLAN 8 0661 UWCHLAN 9 0661 UWCHLAN 1 0660 UWCHLAN 2 0660 UWCHLAN 1 0660 UWCHLAN 1 0660 UWCHLAN 1 0600 UWCHLA	0595 TREDYFFRIN EAST-3	GOVERNOR
0614 TREDYFFRIN MID-1 0615 TREDYFFRIN MID-2 0616 TREDYFFRIN MID-3 GOVERNOR 0616 TREDYFFRIN MID-3 GOVERNOR 0617 TREDYFFRIN MID-3 GOVERNOR 0618 TREDYFFRIN MID-5 GOVERNOR 0619 TREDYFFRIN MID-5 GOVERNOR 0619 TREDYFFRIN MID-6 GOVERNOR 0620 TREDYFFRIN MID-7 GOVERNOR 0630 TREDYFFRIN WID-7 GOVERNOR 0630 TREDYFFRIN WEST-1 GOVERNOR 0631 TREDYFFRIN WEST-2 GOVERNOR 0631 TREDYFFRIN WEST-3 GOVERNOR 0640 TREDYFFRIN WEST-3 GOVERNOR 0640 TREDYFFRIN WEST-3 GOVERNOR 0641 TREDYFFRIN WEST-3 GOVERNOR 0647 TREDYFFRIN WEST-3 GOVERNOR 0647 TREDYFFRIN WEST-4 GOVERNOR 0653 UWCHLAN 1 GOVERNOR 0655 UWCHLAN 2 GOVERNOR 0655 UWCHLAN 3 GOVERNOR 0656 UWCHLAN 4 GOVERNOR 0656 UWCHLAN 5 GOVERNOR 0650 UWCHLAN 6 GOVERNOR 0650 UWCHLAN 7 GOVERNOR 0660 UWCHLAN 9 GOVERNOR 0660 UWCHLAN 1 GOVERNOR 0660 UWCHLAN 9 GOVERNOR 0660 UWCHLAN 1 GOVERNOR 0660 UWCHLAN 9 GOVERNOR 0660 UWCHLAN 1 GOVERNOR 0660 UWCHLAN 1 GOVERNOR 0660 UWCHLAN 3 GOVERNOR 0660 UWCHLAN 3 GOVERNOR 0660 UWCHLAN 9 GOVERNOR 0660 UWCHLAN 1 GOVERNOR 0660 UWCHLAN 1 GOVERNOR 0660 UWCHLAN 3 GOVERNOR 0660 UWCHLAN 3 GOVERNOR 0660 UWCHLAN 1 GOVERNOR 0660 UWCHLAN 3 GOVERNOR 0670 VALLEY N-3 GOVERNOR 0670 VALEY N-3 GOVERNOR 0700 WARWING WEST 0700 WARWING WES	0600 TREDYFFRIN EAST-4	GOVERNOR
0615 TREDYFFRIN MID - 2 0616 TREDYFFRIN MID-3 0617 TREDYFFRIN MID-4 0618 TREDYFFRIN MID-5 0618 TREDYFFRIN MID-5 0618 TREDYFFRIN MID-5 0619 TREDYFFRIN MID-6 0620 TREDYFFRIN MID-7 0630 TREDYFFRIN MID-7 0630 TREDYFFRIN MEST-1 0635 TREDYFFRIN WEST-2 0640 TREDYFFRIN WEST-2 0640 TREDYFFRIN WEST-3 0641 TREDYFFRIN WEST-3 0641 TREDYFFRIN WEST-4 0643 TREDYFFRIN WEST-4 0645 TREDYFFRIN WEST-4 06464 TREDYFFRIN WEST-5 0654 TREDYFFRIN WEST-5 0654 TREDYFFRIN WEST-6 0655 TREDYFFRIN WEST-6 0656 TREDYFFRIN WEST-7 0656 TREDYFFRIN WEST-7 0656 TREDYFFRIN WEST-8 0656 TREDYFFRIN WEST-8 0656 TREDYFFRIN WEST-9 0656 TREDYFRIN WEST-9 0657 TREDYFRIN WEST-9 0656 TREDYFRIN WEST-9 0656 TREDYFRIN WEST-9 0657 TREDYFRIN WEST-9 0656 TREDYFRIN WEST-9 0657 TREDYFRIN WEST-	0605 TREDYFFRIN EAST-5	GOVERNOR
0616 TREDYFFRIN MID-3 0617 TREDYFFRIN MID-5 0618 TREDYFFRIN MID-5 0619 TREDYFFRIN MID-5 0620 TREDYFFRIN MID-6 0630 TREDYFFRIN MID-7 0630 TREDYFFRIN MID-7 0630 TREDYFFRIN WEST-1 0635 TREDYFFRIN WEST-2 0640 TREDYFFRIN WEST-3 0640 TREDYFFRIN WEST-4 0654 TREDYFFRIN WEST-5 0654 UWCHLAN 1 0654 UWCHLAN 2 0655 UWCHLAN 3 0656 UWCHLAN 3 0656 UWCHLAN 3 0656 UWCHLAN 4 0657 UWCHLAN 6 0659 UWCHLAN 7 0660 UWCHLAN 7 0660 UWCHLAN 8 0660 UWCHLAN 9 0661 UWCHLAN 9 0660 UWCHLAN 9 0660 UWCHLAN 9 0660 UWCHLAN 1 0660 UWCHLAN 1 0660 UWCHLAN 1 06060 UWCHLAN 1	0614 TREDYFFRIN MID-1	GOVERNOR
0617 TREDYFFRIN MID-4 0618 TREDYFFRIN MID-5 0618 TREDYFFRIN MID-5 0619 TREDYFFRIN MID-6 0620 TREDYFFRIN MID-7 0630 TREDYFFRIN MID-7 0630 TREDYFFRIN MEST-1 0630 TREDYFFRIN WEST-2 0640 TREDYFFRIN WEST-3 0640 TREDYFFRIN WEST-3 0645 TREDYFFRIN WEST-3 0645 TREDYFFRIN WEST-4 0645 TREDYFFRIN WEST-4 0651 WCHLAN 1 0652 UWCHLAN 2 0653 UWCHLAN 3 0654 UWCHLAN 3 0656 UWCHLAN 3 0656 UWCHLAN 4 0656 UWCHLAN 5 0658 UWCHLAN 6 0659 UWCHLAN 7 0650 UWCHLAN 8 0650 UWCHLAN 8 0659 UWCHLAN 9 0660 UWCHLAN 8 0650 UWCHLAN 9 0660 UWCHLAN 1 0660 UWCHLAN 9 0660 UWCHLAN 1 0660 UWCHLAN 9 0660 UWCHLAN 1 0660 UWCHLAN 1 0670 VALLEY N-1 0660 UPPER UWCHLAN 1 0670 VALLEY N-1 0670 VALLEY N-2 0670 VALLEY N-3 0670 VALLEY N-3 0670 VALLEY N-3 0670 VALLEY N-3 0680 EAST VINCENT 1 0681 EAST VINCENT 2 0682 EAST VINCENT 1 0682 EAST VINCENT 1 0683 EAST VINCENT 1 0693 WEST VINCENT 1 0694 WEST WEST 0604 PRIOR 1 0795 WARMICK EAST 0604 PRIOR 1 0795 WARMICK EAST 0604 PRIOR 1 0796 WARMICK WEST 0604 PRIOR 1 0797 WARMICK WEST 0604 PRIOR 1 0798 WEST WHITELAND 1 0798 WEST WHITELAND 2 0798 WEST WHITELAND 1 0798 WEST WHITELAND 2 0798 WEST WHITELAND 3 0759 WEST WHITELAND 3 0750 WEST WHITELAND 3 0600 WEST WHITELAND 3	0615 TREDYFFRIN MID - 2	GOVERNOR
0619 TREDYFFRIN MID-5 0619 TREDYFFRIN MID-7 0620 TREDYFFRIN MID-7 0630 TREDYFFRIN MEST-1 0631 TREDYFFRIN WEST-1 0631 TREDYFFRIN WEST-2 0640 TREDYFFRIN WEST-2 0640 TREDYFFRIN WEST-3 0645 TREDYFFRIN WEST-3 0645 TREDYFFRIN WEST-3 0647 TREDYFFRIN WEST-4 0647 TREDYFFRIN WEST-5 0654 UWCHAN 1 0654 UWCHAN 2 0655 UWCHAN 3 0655 UWCHAN 3 0656 UWCHAN 4 0656 UWCHAN 4 0656 UWCHAN 5 0656 UWCHAN 6 0657 UWCHAN 7 0650 UWCHAN 7 0650 UWCHAN 7 0650 UWCHAN 8 0660 UWCHAN 9 0660 UWCHAN 9 0660 UWCHAN 9 0660 UWCHAN 9 0660 UWCHAN 1 0660 UWCHAN 9 0660 UWCH	0616 TREDYFFRIN MID-3	GOVERNOR
0619 TREDYFFRIN MID-6 0620 TREDYFFRIN MID-7 0630 TREDYFFRIN WEST-1 0630 TREDYFFRIN WEST-1 0630 TREDYFFRIN WEST-2 0640 TREDYFRIN WEST-3 0640 TREDYFRIN WEST-3 0640 TREDYFRIN WEST-3 0645 TREDYFRIN WEST-4 0645 TREDYFRIN WEST-5 0653 UWCHLAN 1 0654 UWCHLAN 2 0655 UWCHLAN 3 0655 UWCHLAN 3 0656 UWCHLAN 4 0657 UWCHLAN 5 0658 UWCHLAN 5 0658 UWCHLAN 6 0658 UWCHLAN 7 0669 UWCHLAN 7 0660 UWCHLAN 8 0660 UWCHLAN 8 0660 UWCHLAN 9 0660 UWCHLAN 9 0660 UWCHLAN 8 0660 UWCHLAN 9 0660 UPER UWCHLAN 1 0600 UWCHLAN 9 0660 UPER UWCHLAN 1 0600 UWCHLAN 9 0660 UPER UWCHLAN 1 0600 UPER UWCHLAN 1 0600 UPER UWCHLAN 2 0600 UPER UWCHLAN 2 0600 UPER UWCHLAN 3 0600 UPER UWCHLAN 3 0600 UPER UWCHLAN 1 0600 UPER UWCHLAN 3 0600 UPER UWCHLAN 1 0600 UPER UWC	0617 TREDYFFRIN MID-4	GOVERNOR
0620 TREDYFFRIN WEST-1 0630 TREDYFFRIN WEST-2 0631 TREDYFFRIN WEST-2 0640 TREDYFRIN WEST-3 0640 TREDYFRIN WEST-3 0641 TREDYFRIN WEST-4 0647 TREDYFFRIN WEST-5 0654 UWCHLAN 1 0654 UWCHLAN 2 0655 UWCHLAN 3 0656 UWCHLAN 3 0656 UWCHLAN 3 0656 UWCHLAN 4 0657 UWCHLAN 6 0659 UWCHLAN 7 0669 UWCHLAN 7 0660 UWCHLAN 8 0660 UWCHLAN 8 0600 ENDOR 9 0660 UWCHLAN 1 0600 UWCHAN 1 0600 UWCHLAN 1 0	0618 TREDYFFRIN MID-5	GOVERNOR
0630 TREDYFFRIN WEST-1 0635 TREDYFFRIN WEST-2 060VERNOR 0643 TREDYFRIN WEST-3 06040 TREDYFRIN WEST-4 0643 TREDYFRIN WEST-5 0645 TREDYFRIN WEST-5 0647 TREDYFRIN WEST-5 0657 UWCHLAN 1 0658 UWCHLAN 2 0658 UWCHLAN 2 0659 UWCHLAN 3 0650 UWCHLAN 4 0658 UWCHLAN 5 0658 UWCHLAN 6 0659 UWCHLAN 7 0660 UWCHLAN 7 0660 UWCHLAN 8 0601 UWCHLAN 8 0601 UWCHLAN 9 0661 UWCHLAN 9 0660 UWCHLAN 1 0660 UWCHLAN 1 0660 UWCHLAN 1 0660 UWCHLAN 3 0600 UWCHLAN 8 0600 UWCHLAN 9 0660 UWCHLAN 9 0660 UWCHLAN 9 0660 UWCHLAN 9 0660 UWCHLAN 1 0600 UWCHLAN 9 0660 UPER UWCHLAN 1 0607 UPER UWCHLAN 3 0608 UPER UWCHLAN 3 0609 URST VINCENT 1 0608 LAST VINCENT 1 0608 LAST VINCENT 1 0608 LAST VINCENT 2 0608 LAST VINCENT 1 0608 LAST VINCENT 1 0609 UWST VINCENT 2 060 UWST VINCENT 1 060 UWST VINTELAND 1 060 UWST VINTELAND 1 060 UWST VINTELAND 1 060 UWST VINTELAND 2 060 UWST VINTELAND 3	0619 TREDYFFRIN MID-6	GOVERNOR
0635 TREDYFFRIN WEST-2 0640 TREDYFFRIN WEST-3 0641 TREDYFFRIN WEST-4 0647 TREDYFFRIN WEST-5 0654 SWENDRYFRIN WEST-5 0654 SWENDRYFRIN WEST-5 0655 UWCHLAN 1 0656 UWCHLAN 2 0656 UWCHLAN 3 0656 UWCHLAN 3 0656 UWCHLAN 4 0657 UWCHLAN 5 0658 UWCHLAN 6 0659 UWCHLAN 7 0660 UWCHLAN 8 0660 UWCHLAN 9 0660 UWCHLAN 9 0661 UWCHLAN 9 0660 UWCHLAN 1 0660 UWCHLAN 3 06060 UWCHLAN 1 0606	0620 TREDYFFRIN MID-7	GOVERNOR
0640 TREDYFRIN WEST-3 0645 TREDYFRIN WEST-4 0647 TREDYFRIN WEST-5 06052 UWCHLAN 1 0653 UWCHLAN 2 0654 UWCHLAN 2 0656 UWCHLAN 3 0656 UWCHLAN 3 0656 UWCHLAN 4 0656 UWCHLAN 5 0658 UWCHLAN 5 0658 UWCHLAN 6 0659 UWCHLAN 7 0650 UWCHLAN 7 0660 UWCHLAN 7 0660 UWCHLAN 9 0661 UWCHLAN 9 0661 UWCHLAN 9 0661 UWCHLAN 9 0665 UPER UWCHLAN 1 06060 UWCHLAN 3 06060 UPER UWCHLAN 1 06060 UPER UWCHLAN 2 06060 UPER UWCHLAN 3 06060 UPER UWCHLAN 3 0607 UPER UWCHLAN 3 0607 UPER UWCHLAN 3 0607 UPER UWCHLAN 3 0607 UPER UWCHLAN 3 06080 UPER UWCHLAN 3 0609 UWCHLAN 3 0609 UWCHLAN 3 0600 UPER UWCHLA	0630 TREDYFFRIN WEST-1	GOVERNOR
0645 TREDYFRIN WEST-4 0647 TREDYFRIN WEST-5 06054 UWCHLAN 1 0654 UWCHLAN 2 0655 UWCHLAN 3 0656 UWCHLAN 3 0656 UWCHLAN 4 0657 UWCHLAN 5 0658 UWCHLAN 5 0658 UWCHLAN 6 0659 UWCHLAN 6 0659 UWCHLAN 7 0660 UWCHLAN 8 0660 UWCHLAN 8 0660 UWCHLAN 9 0660 UWCHLAN 9 0660 UWCHLAN 1 0660 UWCHLAN 9 0660 UWCHLAN 1 0660 UWCHLAN 1 0660 UWCHLAN 2 0660 UWCHLAN 3 06060 UWCHLAN 3 06060 UWCHLAN 3 06060 UPER UWCHLAN 1 06060 UPER UWCHLAN 1 06070 VALLEY N-1 06070 VALLEY N-1 0670 VALLEY N-2 0672 VALLEY N-3 0672 VALL	0635 TREDYFFRIN WEST-2	GOVERNOR
0647 TREDYFFRIN WEST-5 0653 UWCHLAN 1 0654 UWCHLAN 2 0655 UWCHLAN 3 0656 UWCHLAN 3 0656 UWCHLAN 4 0657 UWCHLAN 6 0658 UWCHLAN 6 0658 UWCHLAN 6 0658 UWCHLAN 7 0658 UWCHLAN 7 0660 UWCHLAN 8 0660 UWCHLAN 9 0661 UWCHLAN 9 0661 UWCHLAN 9 0665 UPER UWCHLAN 1 0666 UPER UWCHLAN 2 0667 UPER UWCHLAN 2 0667 UPER UWCHLAN 3 0670 VALLEY N-1 0671 VALLEY N-2 0680 EAST VINCENT 1 0681 EAST VINCENT 3 0680 EAST VINCENT 4 0681 EAST VINCENT 4 0682 EAST VINCENT 4 0683 EAST VINCENT 1 0684 EAST VINCENT 1 0685 UPER UWCHLAN 3 0670 VALLEY N-1 0680 EAST VINCENT 1 0681 EAST VINCENT 1 0681 EAST VINCENT 1 0682 EAST VINCENT 1 0682 EAST VINCENT 1 0683 EAST VINCENT 1 0693 WEST VINCENT 2 0690 WEST VINCENT 2 0690 WEST WINCENT 2 0700 WARWICK EAST 0700 WARWICK EAST 0700 WARWICK WEST 0710 WEST GROVE 2 0720 WESTOWN 1 0725 WESTOWN 3 0734 WESTOWN 3 0734 WESTOWN 5 0735 EAST WHITELAND 1 0756 WEST WHITELAND 2 0756 WEST WHITELAND 1 0756 WEST WHITELAND 1 0756 WEST WHITELAND 1 0756 WEST WHITELAND 2 0756 WEST WHITELAND 2 0756 WEST WHITELAND 2 0756 WEST WHITELAND 2 0756 WEST WHITELAND 3 0756 WEST WHITELAND 6 0756 WEST WHITELAND 6 0756 WEST WHITELAND 6 0756 WEST WHITELAND 3 0756 WEST WHITELAND 6 0756 WEST WHITELAND 6 0756 WEST WHITELAND 6 0756 WEST WHITELAND 3 0756 WEST WHITELAND 6 0756 WEST WHITELAND 3 0756 WEST WHITELAND 6	0640 TREDYFFRIN WEST-3	GOVERNOR
0653 UWCHLAN 1         GOVERNOR           0654 UWCHLAN 2         GOVERNOR           0655 UWCHLAN 3         GOVERNOR           0656 UWCHLAN 4         GOVERNOR           0656 UWCHLAN 5         GOVERNOR           0658 UWCHLAN 6         GOVERNOR           0659 UWCHLAN 7         GOVERNOR           0661 UWCHLAN 8         GOVERNOR           0661 UWCHLAN 9         GOVERNOR           0665 UPPER UWCHLAN 1         GOVERNOR           0666 UPPER UWCHLAN 2         GOVERNOR           0667 UPPER UWCHLAN 3         GOVERNOR           0670 VALLEY N-1         GOVERNOR           0671 VALLEY N-2         GOVERNOR           0672 VALLEY N-3         GOVERNOR           0680 EAST VINCENT 1         GOVERNOR           0681 EAST VINCENT 1         GOVERNOR           0682 EAST VINCENT 2         GOVERNOR           0683 EAST VINCENT 3         GOVERNOR           0693 WEST VINCENT 4         GOVERNOR           0693 WEST VINCENT 5         GOVERNOR           0693 WEST VINCENT 6         GOVERNOR           0700 WARWICK EAST         GOVERNOR           0700 WARWICK WEST         GOVERNOR           0710 WEST GROVE 1         GOVERNOR           0725 WESTIOWN 3	0645 TREDYFFRIN WEST-4	GOVERNOR
0654 UWCHLAN 2         GOVERNOR           0655 UWCHLAN 3         GOVERNOR           0656 UWCHLAN 4         GOVERNOR           0657 UWCHLAN 5         GOVERNOR           0658 UWCHLAN 6         GOVERNOR           0659 UWCHLAN 8         GOVERNOR           0660 UWCHLAN 9         GOVERNOR           0661 UWCHLAN 9         GOVERNOR           0665 UPPER UWCHLAN 1         GOVERNOR           0665 UPPER UWCHLAN 2         GOVERNOR           0667 UPPER UWCHLAN 3         GOVERNOR           0670 VALLEY N-1         GOVERNOR           0671 VALLEY N-2         GOVERNOR           0672 VALLEY N-3         GOVERNOR           0681 EAST VINCENT 1         GOVERNOR           0681 EAST VINCENT 2         GOVERNOR           0682 EAST VINCENT 3         GOVERNOR           0683 EAST VINCENT 4         GOVERNOR           0690 WEST VINCENT 5         GOVERNOR           0693 WEST VINCENT 6         GOVERNOR           0693 WEST VINCENT 7         GOVERNOR           0700 WARWICK EAST         GOVERNOR           0705 WARWICK WEST         GOVERNOR           0710 WEST GROVE 1         GOVERNOR           0720 WESTTOWN 2         GOVERNOR           0733 WESTTOWN 4 <td< td=""><td>0647 TREDYFFRIN WEST-5</td><td>GOVERNOR</td></td<>	0647 TREDYFFRIN WEST-5	GOVERNOR
0655 UWCHLAN 3 0656 UWCHLAN 4 0657 UWCHLAN 5 0658 UWCHLAN 5 0658 UWCHLAN 6 0658 UWCHLAN 7 0658 UWCHLAN 7 0669 UWCHLAN 7 0660 UWCHLAN 8 0660 UWCHLAN 8 0660 UWCHLAN 9 0665 UPPER UWCHLAN 1 0665 UPPER UWCHLAN 1 0666 UPPER UWCHLAN 2 0666 UPPER UWCHLAN 3 0670 VALLEY N-1 0671 VALLEY N-2 0672 VALLEY N-3 0682 EAST VINCENT 1 0683 EAST VINCENT 1 0683 EAST VINCENT 4 0693 WEST VINCENT 1 0693 WEST GROVE 2 0700 WARWICK EAST 0700 WARWICK EAST 0700 WARWICK WEST 0710 WEST GROVE 1 0720 WEST GROVE 2 0720 WESTTOWN 1 0730 WEST TOWN 4 0730 WEST TOWN 5 0731 EAST WHITELAND 1 0752 EAST WHITELAND 5 0756 WEST WHITELAND 6 0759 WEST WHITELAND 6 0756 WEST WHITELAND 6 0750 WEST WHITELAND 3 0700 WEST WHITELAND 3	0653 UWCHLAN 1	GOVERNOR
0656 UWCHLAN 4         GOVERNOR           0657 UWCHLAN 5         GOVERNOR           0658 UWCHLAN 7         GOVERNOR           0659 UWCHLAN 8         GOVERNOR           0660 UWCHLAN 8         GOVERNOR           0661 UWCHLAN 9         GOVERNOR           0661 UWCHLAN 1         GOVERNOR           0665 UPPER UWCHLAN 1         GOVERNOR           0666 UPPER UWCHLAN 2         GOVERNOR           0667 UPPER UWCHLAN 3         GOVERNOR           0667 UPPER UWCHLAN 3         GOVERNOR           0670 VALLEY N-1         GOVERNOR           0671 VALLEY N-2         GOVERNOR           0672 VALLEY N-3         GOVERNOR           0680 EAST VINCENT 1         GOVERNOR           0681 EAST VINCENT 2         GOVERNOR           0682 EAST VINCENT 3         GOVERNOR           0683 EAST VINCENT 4         GOVERNOR           0690 WEST VINCENT 1         GOVERNOR           0693 WEST VINCENT 2         GOVERNOR           0695 WALLACE         GOVERNOR           0700 WARWICK EAST         GOVERNOR           0710 WAST GROVE 1         GOVERNOR           0714 WEST GROVE 2         GOVERNOR           0720 WESTTOWN 1         GOVERNOR           0730 WESTTOWN 2	0654 UWCHLAN 2	GOVERNOR
0657 UWCHLAN 5         GOVERNOR           0658 UWCHLAN 6         GOVERNOR           0659 UWCHLAN 7         GOVERNOR           0660 UWCHLAN 8         GOVERNOR           0661 UWCHLAN 9         GOVERNOR           0665 UPPER UWCHLAN 1         GOVERNOR           0665 UPPER UWCHLAN 2         GOVERNOR           0667 UPPER UWCHLAN 3         GOVERNOR           0670 VALLEY N-1         GOVERNOR           0671 VALLEY N-2         GOVERNOR           0672 VALLEY N-3         GOVERNOR           0680 EAST VINCENT 1         GOVERNOR           0681 EAST VINCENT 2         GOVERNOR           0682 EAST VINCENT 3         GOVERNOR           0683 EAST VINCENT 4         GOVERNOR           0693 WEST VINCENT 1         GOVERNOR           0693 WEST VINCENT 2         GOVERNOR           0693 WEST VINCENT 2         GOVERNOR           0695 WALLACE         GOVERNOR           0700 WARWICK EAST         GOVERNOR           0710 WEST GROVE 1         GOVERNOR           0712 WEST GROVE 2         GOVERNOR           0725 WESTTOWN 1         GOVERNOR           0733 WESTTOWN 3         GOVERNOR           0733 WESTTOWN 4         GOVERNOR           0735 EAST WHITELAND 1	0655 UWCHLAN 3	GOVERNOR
0658 UWCHLAN 6         GOVERNOR           0659 UWCHLAN 7         GOVERNOR           0660 UWCHLAN 8         GOVERNOR           0661 UWCHLAN 9         GOVERNOR           0665 UPPER UWCHLAN 1         GOVERNOR           0666 UPPER UWCHLAN 2         GOVERNOR           0666 UPPER UWCHLAN 3         GOVERNOR           0667 UPPER UWCHLAN 3         GOVERNOR           0670 VALLEY N-1         GOVERNOR           0671 VALLEY N-2         GOVERNOR           0672 VALLEY N-3         GOVERNOR           0680 EAST VINCENT 1         GOVERNOR           0681 EAST VINCENT 2         GOVERNOR           0682 EAST VINCENT 3         GOVERNOR           0683 EAST VINCENT 4         GOVERNOR           0690 WEST VINCENT 1         GOVERNOR           0690 WEST VINCENT 1         GOVERNOR           0695 WALLACE         GOVERNOR           0700 WARWICK EAST         GOVERNOR           0710 WEST GROVE 1         GOVERNOR           0710 WEST GROVE 1         GOVERNOR           0712 WEST GROVE 2         GOVERNOR           0720 WESTOWN 1         GOVERNOR           0733 WESTOWN 2         GOVERNOR           0733 WESTOWN 3         GOVERNOR           0735 EAST WHITELAND 1	0656 UWCHLAN 4	GOVERNOR
0659 UWCHLAN 7         GOVERNOR           0660 UWCHLAN 8         GOVERNOR           0661 UWCHLAN 9         GOVERNOR           0665 UPPER UWCHLAN 1         GOVERNOR           0666 UPPER UWCHLAN 2         GOVERNOR           0667 UPPER UWCHLAN 3         GOVERNOR           0670 VALLEY N-1         GOVERNOR           0671 VALLEY N-2         GOVERNOR           0672 VALLEY N-3         GOVERNOR           0681 EAST VINCENT 1         GOVERNOR           0681 EAST VINCENT 2         GOVERNOR           0682 EAST VINCENT 3         GOVERNOR           0683 EAST VINCENT 4         GOVERNOR           0690 WEST VINCENT 1         GOVERNOR           0693 WEST VINCENT 2         GOVERNOR           0695 WALLACE         GOVERNOR           0700 WARWICK EAST         GOVERNOR           0710 WEST GROVE 1         GOVERNOR           0715 WEST GROVE 2         GOVERNOR           0715 WEST GROVE 2         GOVERNOR           0720 WESTIOWN 1         GOVERNOR           0725 WESTIOWN 2         GOVERNOR           0725 WESTIOWN 3         GOVERNOR           0730 WESTOWN 4         GOVERNOR           0734 WESTOWN 5         GOVERNOR           0735 EAST WHITELAND 1	0657 UWCHLAN 5	GOVERNOR
0660 UWCHLAN 8         GOVERNOR           0661 UWCHLAN 9         GOVERNOR           0665 UPPER UWCHLAN 1         GOVERNOR           0666 UPPER UWCHLAN 2         GOVERNOR           0667 UPPER UWCHLAN 3         GOVERNOR           0670 VALLEY N-1         GOVERNOR           0671 VALLEY N-2         GOVERNOR           0672 VALLEY N-3         GOVERNOR           0680 EAST VINCENT 1         GOVERNOR           0681 EAST VINCENT 2         GOVERNOR           0682 EAST VINCENT 3         GOVERNOR           0683 EAST VINCENT 4         GOVERNOR           0690 WEST VINCENT 1         GOVERNOR           0695 WALLACE         GOVERNOR           0695 WALLACE         GOVERNOR           0700 WARWICK WEST         GOVERNOR           0705 WARWICK WEST         GOVERNOR           0710 WEST GROVE 1         GOVERNOR           0720 WESTIOWN 1         GOVERNOR           0725 WESTIOWN 2         GOVERNOR           0725 WESTIOWN 3         GOVERNOR           0733 WESTIOWN 4         GOVERNOR           0734 WESTIOWN 5         GOVERNOR           0735 EAST WHITELAND 1         GOVERNOR           0740 EAST WHITELAND 3         GOVERNOR           0750 EAST WHITELAND 6	0658 UWCHLAN 6	GOVERNOR
0661 UWCHLAN 9         GOVERNOR           0665 UPPER UWCHLAN 1         GOVERNOR           0666 UPPER UWCHLAN 2         GOVERNOR           0667 UPPER UWCHLAN 3         GOVERNOR           0670 VALLEY N-1         GOVERNOR           0671 VALLEY N-2         GOVERNOR           0672 VALLEY N-3         GOVERNOR           0680 EAST VINCENT 1         GOVERNOR           0681 EAST VINCENT 2         GOVERNOR           0682 EAST VINCENT 3         GOVERNOR           0683 EAST VINCENT 4         GOVERNOR           0690 WEST VINCENT 1         GOVERNOR           0693 WEST VINCENT 2         GOVERNOR           0693 WEST VINCENT 2         GOVERNOR           0693 WEST VINCENT 3         GOVERNOR           0700 WARWICK EAST         GOVERNOR           0700 WARWICK WEST         GOVERNOR           0710 WEST GROVE 1         GOVERNOR           0710 WEST GROVE 1         GOVERNOR           0720 WESTTOWN 1         GOVERNOR           0720 WESTTOWN 2         GOVERNOR           0730 WESTTOWN 3         GOVERNOR           0730 WESTTOWN 4         GOVERNOR           0734 WESTTOWN 5         GOVERNOR           0735 EAST WHITELAND 1         GOVERNOR           0740 EAST WHI	0659 UWCHLAN 7	GOVERNOR
0665 UPPER UWCHLAN 1         GOVERNOR           0666 UPPER UWCHLAN 2         GOVERNOR           0667 UPPER UWCHLAN 3         GOVERNOR           0670 VALLEY N-1         GOVERNOR           0671 VALLEY N-2         GOVERNOR           0672 VALLEY N-3         GOVERNOR           0680 EAST VINCENT 1         GOVERNOR           0681 EAST VINCENT 2         GOVERNOR           0682 EAST VINCENT 3         GOVERNOR           0683 EAST VINCENT 4         GOVERNOR           0690 WEST VINCENT 1         GOVERNOR           0693 WEST VINCENT 2         GOVERNOR           0695 WALLACE         GOVERNOR           0700 WARWICK EAST         GOVERNOR           0710 WEST GROVE 1         GOVERNOR           0710 WEST GROVE 2         GOVERNOR           0720 WESTOWN 1         GOVERNOR           0720 WESTOWN 2         GOVERNOR           0720 WESTOWN 3         GOVERNOR           0733 WESTOWN 4         GOVERNOR           0734 WESTOWN 5         GOVERNOR           0735 EAST WHITELAND 1         GOVERNOR           0740 EAST WHITELAND 3         GOVERNOR           0750 EAST WHITELAND 4         GOVERNOR           0735 EAST WHITELAND 5         GOVERNOR           0750 WEST WH	0660 UWCHLAN 8	GOVERNOR
0665 UPPER UWCHLAN 1         GOVERNOR           0666 UPPER UWCHLAN 2         GOVERNOR           0667 UPPER UWCHLAN 3         GOVERNOR           0670 VALLEY N-1         GOVERNOR           0671 VALLEY N-2         GOVERNOR           0672 VALLEY N-3         GOVERNOR           0680 EAST VINCENT 1         GOVERNOR           0681 EAST VINCENT 2         GOVERNOR           0682 EAST VINCENT 3         GOVERNOR           0683 EAST VINCENT 4         GOVERNOR           0690 WEST VINCENT 1         GOVERNOR           0693 WEST VINCENT 2         GOVERNOR           0695 WALLACE         GOVERNOR           0700 WARWICK EAST         GOVERNOR           0710 WEST GROVE 1         GOVERNOR           0710 WEST GROVE 2         GOVERNOR           0720 WESTOWN 1         GOVERNOR           0720 WESTOWN 2         GOVERNOR           0720 WESTOWN 3         GOVERNOR           0733 WESTOWN 4         GOVERNOR           0734 WESTOWN 5         GOVERNOR           0735 EAST WHITELAND 1         GOVERNOR           0740 EAST WHITELAND 3         GOVERNOR           0750 EAST WHITELAND 4         GOVERNOR           0735 EAST WHITELAND 5         GOVERNOR           0750 WEST WH	0661 UWCHLAN 9	GOVERNOR
0666 UPPER UWCHLAN 2         GOVERNOR           0667 UPPER UWCHLAN 3         GOVERNOR           0670 VALLEY N-1         GOVERNOR           0671 VALLEY N-2         GOVERNOR           0672 VALLEY N-3         GOVERNOR           0680 EAST VINCENT 1         GOVERNOR           0681 EAST VINCENT 2         GOVERNOR           0682 EAST VINCENT 3         GOVERNOR           0683 EAST VINCENT 4         GOVERNOR           0683 EAST VINCENT 1         GOVERNOR           0690 WEST VINCENT 2         GOVERNOR           0693 WEST VINCENT 2         GOVERNOR           0695 WALLACE         GOVERNOR           0700 WARWICK EAST         GOVERNOR           0710 WEST GROVE 1         GOVERNOR           0715 WEST GROVE 2         GOVERNOR           0725 WESTTOWN 1         GOVERNOR           0725 WESTTOWN 2         GOVERNOR           0730 WESTTOWN 3         GOVERNOR           0730 WESTTOWN 4         GOVERNOR           0734 WESTTOWN 5         GOVERNOR           0735 EAST WHITELAND 1         GOVERNOR           0740 EAST WHITELAND 3         GOVERNOR           0750 EAST WHITELAND 5         GOVERNOR           0750 WEST WHITELAND 6         GOVERNOR           0759 WES		
0667 UPPER UWCHLAN 3         GOVERNOR           0670 VALLEY N-1         GOVERNOR           0671 VALLEY N-2         GOVERNOR           0672 VALLEY N-3         GOVERNOR           0680 EAST VINCENT 1         GOVERNOR           0681 EAST VINCENT 2         GOVERNOR           0682 EAST VINCENT 3         GOVERNOR           0683 EAST VINCENT 4         GOVERNOR           0690 WEST VINCENT 1         GOVERNOR           0693 WEST VINCENT 2         GOVERNOR           0695 WALLACE         GOVERNOR           0700 WARWICK EAST         GOVERNOR           0710 WEST GROVE 1         GOVERNOR           0710 WEST GROVE 2         GOVERNOR           0715 WEST GROVE 2         GOVERNOR           0725 WESTTOWN 1         GOVERNOR           0725 WESTTOWN 2         GOVERNOR           0730 WESTTOWN 3         GOVERNOR           0734 WESTTOWN 4         GOVERNOR           0734 WESTTOWN 5         GOVERNOR           0735 EAST WHITELAND 1         GOVERNOR           0740 EAST WHITELAND 2         GOVERNOR           0745 EAST WHITELAND 4         GOVERNOR           0750 EAST WHITELAND 5         GOVERNOR           0750 WEST WHITELAND 6         GOVERNOR           0759 WEST		
0670 VALLEY N-1       GOVERNOR         0671 VALLEY N-2       GOVERNOR         0672 VALLEY N-3       GOVERNOR         0680 EAST VINCENT 1       GOVERNOR         0681 EAST VINCENT 2       GOVERNOR         0682 EAST VINCENT 3       GOVERNOR         0683 EAST VINCENT 4       GOVERNOR         0690 WEST VINCENT 1       GOVERNOR         0693 WEST VINCENT 2       GOVERNOR         0695 WALLACE       GOVERNOR         0700 WARWICK EAST       GOVERNOR         0710 WEST GROVE 1       GOVERNOR         0710 WEST GROVE 1       GOVERNOR         0720 WESTROWN 1       GOVERNOR         0720 WESTROWN 2       GOVERNOR         0730 WESTROWN 3       GOVERNOR         0733 WESTROWN 4       GOVERNOR         0734 WESTROWN 5       GOVERNOR         0735 EAST WHITELAND 1       GOVERNOR         0740 EAST WHITELAND 2       GOVERNOR         0750 EAST WHITELAND 5       GOVERNOR         0752 EAST WHITELAND 6       GOVERNOR         0759 WEST WHITELAND 1       GOVERNOR         0750 WEST WHITELAND 2       GOVERNOR         0750 WEST WHITELAND 1       GOVERNOR         0750 WEST WHITELAND 2       GOVERNOR         0750 WEST WHITEL		
0671 VALLEY N-2       GOVERNOR         0672 VALLEY N-3       GOVERNOR         0680 EAST VINCENT 1       GOVERNOR         0681 EAST VINCENT 2       GOVERNOR         0682 EAST VINCENT 3       GOVERNOR         0683 EAST VINCENT 4       GOVERNOR         0690 WEST VINCENT 1       GOVERNOR         0693 WEST VINCENT 2       GOVERNOR         0695 WALLACE       GOVERNOR         0700 WARWICK EAST       GOVERNOR         0710 WEST GROVE 1       GOVERNOR         0710 WEST GROVE 2       GOVERNOR         0720 WESTTOWN 1       GOVERNOR         0720 WESTTOWN 2       GOVERNOR         0730 WESTTOWN 3       GOVERNOR         0733 WESTTOWN 4       GOVERNOR         0734 WESTTOWN 5       GOVERNOR         0740 EAST WHITELAND 1       GOVERNOR         0745 EAST WHITELAND 2       GOVERNOR         0750 EAST WHITELAND 4       GOVERNOR         0750 EAST WHITELAND 5       GOVERNOR         0750 EAST WHITELAND 6       GOVERNOR         0759 WEST WHITELAND 1       GOVERNOR         0750 WEST WHITELAND 2       GOVERNOR         0750 WEST WHITELAND 3       GOVERNOR		
0672 VALLEY N-3       GOVERNOR         0680 EAST VINCENT 1       GOVERNOR         0681 EAST VINCENT 2       GOVERNOR         0682 EAST VINCENT 3       GOVERNOR         0683 EAST VINCENT 4       GOVERNOR         0690 WEST VINCENT 1       GOVERNOR         0693 WEST VINCENT 2       GOVERNOR         0695 WALLACE       GOVERNOR         0700 WARWICK EAST       GOVERNOR         0710 WEST GROVE 1       GOVERNOR         0710 WEST GROVE 2       GOVERNOR         0720 WESTTOWN 1       GOVERNOR         0720 WESTTOWN 2       GOVERNOR         0730 WESTTOWN 3       GOVERNOR         0734 WESTTOWN 4       GOVERNOR         0734 WESTTOWN 5       GOVERNOR         0740 EAST WHITELAND 1       GOVERNOR         0740 EAST WHITELAND 2       GOVERNOR         0750 EAST WHITELAND 4       GOVERNOR         0751 EAST WHITELAND 5       GOVERNOR         0754 EAST WHITELAND 6       GOVERNOR         0754 EAST WHITELAND 6       GOVERNOR         0759 WEST WHITELAND 1       GOVERNOR         0759 WEST WHITELAND 2       GOVERNOR         0750 WEST WHITELAND 3       GOVERNOR		
0680 EAST VINCENT 1         GOVERNOR           0681 EAST VINCENT 2         GOVERNOR           0682 EAST VINCENT 3         GOVERNOR           0683 EAST VINCENT 4         GOVERNOR           0690 WEST VINCENT 1         GOVERNOR           0693 WEST VINCENT 2         GOVERNOR           0695 WALLACE         GOVERNOR           0700 WARWICK EAST         GOVERNOR           0705 WARWICK WEST         GOVERNOR           0710 WEST GROVE 1         GOVERNOR           0715 WEST GROVE 2         GOVERNOR           0720 WESTTOWN 1         GOVERNOR           0730 WESTTOWN 2         GOVERNOR           0733 WESTTOWN 3         GOVERNOR           0734 WESTTOWN 4         GOVERNOR           0734 WESTTOWN 5         GOVERNOR           0735 EAST WHITELAND 1         GOVERNOR           0740 EAST WHITELAND 2         GOVERNOR           0750 EAST WHITELAND 5         GOVERNOR           0752 EAST WHITELAND 6         GOVERNOR           0754 EAST WHITELAND 6         GOVERNOR           0759 WEST WHITELAND 1         GOVERNOR           0750 EAST WHITELAND 2         GOVERNOR           0754 EAST WHITELAND 3         GOVERNOR           0750 WEST WHITELAND 2         GOVERNOR	*** = 11 === 1 11 =	
0681 EAST VINCENT 2       GOVERNOR         0682 EAST VINCENT 3       GOVERNOR         0683 EAST VINCENT 4       GOVERNOR         0690 WEST VINCENT 1       GOVERNOR         0693 WEST VINCENT 2       GOVERNOR         0695 WALLACE       GOVERNOR         0700 WARWICK EAST       GOVERNOR         0705 WARWICK WEST       GOVERNOR         0710 WEST GROVE 1       GOVERNOR         0715 WEST GROVE 2       GOVERNOR         0720 WESTTOWN 1       GOVERNOR         0730 WESTTOWN 2       GOVERNOR         0733 WESTTOWN 4       GOVERNOR         0734 WESTTOWN 5       GOVERNOR         0735 EAST WHITELAND 1       GOVERNOR         0740 EAST WHITELAND 2       GOVERNOR         0750 EAST WHITELAND 4       GOVERNOR         0752 EAST WHITELAND 5       GOVERNOR         0754 EAST WHITELAND 6       GOVERNOR         0759 WEST WHITELAND 1       GOVERNOR         0759 WEST WHITELAND 2       GOVERNOR         0750 WEST WHITELAND 3       GOVERNOR         0750 WEST WHITELAND 3       GOVERNOR         0750 WEST WHITELAND 3       GOVERNOR		
0682 EAST VINCENT 3       GOVERNOR         0683 EAST VINCENT 4       GOVERNOR         0690 WEST VINCENT 1       GOVERNOR         0693 WEST VINCENT 2       GOVERNOR         0695 WALLACE       GOVERNOR         0700 WARWICK EAST       GOVERNOR         0710 WEST GROVE 1       GOVERNOR         0710 WEST GROVE 2       GOVERNOR         0720 WESTTOWN 1       GOVERNOR         0725 WESTTOWN 2       GOVERNOR         0730 WESTTOWN 3       GOVERNOR         0733 WESTTOWN 4       GOVERNOR         0734 WESTTOWN 5       GOVERNOR         0735 EAST WHITELAND 1       GOVERNOR         0745 EAST WHITELAND 2       GOVERNOR         0750 EAST WHITELAND 4       GOVERNOR         0752 EAST WHITELAND 5       GOVERNOR         0754 EAST WHITELAND 6       GOVERNOR         0759 WEST WHITELAND 1       GOVERNOR         0759 WEST WHITELAND 1       GOVERNOR         0759 WEST WHITELAND 2       GOVERNOR         0750 WEST WHITELAND 3       GOVERNOR         0750 WEST WHITELAND 3       GOVERNOR         0751 WEST WHITELAND 3       GOVERNOR		
0683 EAST VINCENT 4       GOVERNOR         0690 WEST VINCENT 1       GOVERNOR         0693 WEST VINCENT 2       GOVERNOR         0695 WALLACE       GOVERNOR         0700 WARWICK EAST       GOVERNOR         0710 WEST GROVE 1       GOVERNOR         0710 WEST GROVE 2       GOVERNOR         0720 WESTTOWN 1       GOVERNOR         0725 WESTTOWN 2       GOVERNOR         0730 WESTTOWN 3       GOVERNOR         0733 WESTTOWN 4       GOVERNOR         0734 WESTTOWN 5       GOVERNOR         0735 EAST WHITELAND 1       GOVERNOR         0740 EAST WHITELAND 2       GOVERNOR         0750 EAST WHITELAND 3       GOVERNOR         0752 EAST WHITELAND 5       GOVERNOR         0754 EAST WHITELAND 6       GOVERNOR         0759 WEST WHITELAND 1       GOVERNOR         0759 WEST WHITELAND 2       GOVERNOR         0760 WEST WHITELAND 3       GOVERNOR         0761 WEST WHITELAND 3       GOVERNOR		
0690 WEST VINCENT 1       GOVERNOR         0693 WEST VINCENT 2       GOVERNOR         0695 WALLACE       GOVERNOR         0700 WARWICK EAST       GOVERNOR         0705 WARWICK WEST       GOVERNOR         0710 WEST GROVE 1       GOVERNOR         0715 WEST GROVE 2       GOVERNOR         0720 WESTTOWN 1       GOVERNOR         0725 WESTTOWN 2       GOVERNOR         0730 WESTTOWN 3       GOVERNOR         0733 WESTTOWN 4       GOVERNOR         0734 WESTTOWN 5       GOVERNOR         0735 EAST WHITELAND 1       GOVERNOR         0740 EAST WHITELAND 2       GOVERNOR         0750 EAST WHITELAND 3       GOVERNOR         0752 EAST WHITELAND 4       GOVERNOR         0754 EAST WHITELAND 5       GOVERNOR         0759 WEST WHITELAND 1       GOVERNOR         0759 WEST WHITELAND 2       GOVERNOR         0760 WEST WHITELAND 3       GOVERNOR         0761 WEST WHITELAND 3       GOVERNOR		
0693 WEST VINCENT 2       GOVERNOR         0695 WALLACE       GOVERNOR         0700 WARWICK EAST       GOVERNOR         0705 WARWICK WEST       GOVERNOR         0710 WEST GROVE 1       GOVERNOR         0715 WEST GROVE 2       GOVERNOR         0720 WESTTOWN 1       GOVERNOR         0725 WESTTOWN 2       GOVERNOR         0730 WESTTOWN 3       GOVERNOR         0733 WESTTOWN 4       GOVERNOR         0734 WESTTOWN 5       GOVERNOR         0735 EAST WHITELAND 1       GOVERNOR         0740 EAST WHITELAND 2       GOVERNOR         0745 EAST WHITELAND 3       GOVERNOR         0750 EAST WHITELAND 5       GOVERNOR         0754 EAST WHITELAND 6       GOVERNOR         0759 WEST WHITELAND 1       GOVERNOR         0759 WEST WHITELAND 2       GOVERNOR         0760 WEST WHITELAND 3       GOVERNOR		
0695 WALLACE       GOVERNOR         0700 WARWICK EAST       GOVERNOR         0705 WARWICK WEST       GOVERNOR         0710 WEST GROVE 1       GOVERNOR         0715 WEST GROVE 2       GOVERNOR         0720 WESTTOWN 1       GOVERNOR         0725 WESTTOWN 2       GOVERNOR         0730 WESTTOWN 3       GOVERNOR         0733 WESTTOWN 4       GOVERNOR         0734 WESTTOWN 5       GOVERNOR         0735 EAST WHITELAND 1       GOVERNOR         0740 EAST WHITELAND 2       GOVERNOR         0750 EAST WHITELAND 4       GOVERNOR         0752 EAST WHITELAND 5       GOVERNOR         0754 EAST WHITELAND 6       GOVERNOR         0759 WEST WHITELAND 1       GOVERNOR         0760 WEST WHITELAND 2       GOVERNOR         0761 WEST WHITELAND 3       GOVERNOR		
0700 WARWICK EAST       GOVERNOR         0705 WARWICK WEST       GOVERNOR         0710 WEST GROVE 1       GOVERNOR         0715 WEST GROVE 2       GOVERNOR         0720 WESTTOWN 1       GOVERNOR         0725 WESTTOWN 2       GOVERNOR         0730 WESTTOWN 3       GOVERNOR         0733 WESTTOWN 4       GOVERNOR         0734 WESTTOWN 5       GOVERNOR         0735 EAST WHITELAND 1       GOVERNOR         0740 EAST WHITELAND 2       GOVERNOR         0750 EAST WHITELAND 4       GOVERNOR         0752 EAST WHITELAND 5       GOVERNOR         0759 WEST WHITELAND 1       GOVERNOR         0759 WEST WHITELAND 2       GOVERNOR         0760 WEST WHITELAND 3       GOVERNOR         0761 WEST WHITELAND 3       GOVERNOR		
0705 WARWICK WEST       GOVERNOR         0710 WEST GROVE 1       GOVERNOR         0715 WEST GROVE 2       GOVERNOR         0720 WESTTOWN 1       GOVERNOR         0725 WESTTOWN 2       GOVERNOR         0730 WESTTOWN 3       GOVERNOR         0733 WESTTOWN 4       GOVERNOR         0734 WESTTOWN 5       GOVERNOR         0735 EAST WHITELAND 1       GOVERNOR         0740 EAST WHITELAND 2       GOVERNOR         0750 EAST WHITELAND 3       GOVERNOR         0752 EAST WHITELAND 5       GOVERNOR         0754 EAST WHITELAND 6       GOVERNOR         0759 WEST WHITELAND 1       GOVERNOR         0760 WEST WHITELAND 2       GOVERNOR         0761 WEST WHITELAND 3       GOVERNOR		
0710 WEST GROVE 1         GOVERNOR           0715 WEST GROVE 2         GOVERNOR           0720 WESTTOWN 1         GOVERNOR           0725 WESTTOWN 2         GOVERNOR           0730 WESTTOWN 3         GOVERNOR           0733 WESTTOWN 4         GOVERNOR           0734 WESTTOWN 5         GOVERNOR           0735 EAST WHITELAND 1         GOVERNOR           0740 EAST WHITELAND 2         GOVERNOR           0750 EAST WHITELAND 4         GOVERNOR           0752 EAST WHITELAND 5         GOVERNOR           0759 WEST WHITELAND 1         GOVERNOR           0759 WEST WHITELAND 2         GOVERNOR           0760 WEST WHITELAND 3         GOVERNOR           0761 WEST WHITELAND 3         GOVERNOR		
0715 WEST GROVE 2  0720 WESTTOWN 1  GOVERNOR  0725 WESTTOWN 2  GOVERNOR  0730 WESTTOWN 3  GOVERNOR  0733 WESTTOWN 4  GOVERNOR  0734 WESTTOWN 5  GOVERNOR  0740 EAST WHITELAND 1  GOVERNOR  0745 EAST WHITELAND 3  GOVERNOR  0750 EAST WHITELAND 5  GOVERNOR  0752 EAST WHITELAND 6  GOVERNOR  0759 WEST WHITELAND 1  GOVERNOR  0760 WEST WHITELAND 2  GOVERNOR  0761 WEST WHITELAND 3  GOVERNOR  0761 WEST WHITELAND 3  GOVERNOR  0761 WEST WHITELAND 3  GOVERNOR  GOVERNOR  GOVERNOR  GOVERNOR  GOVERNOR  GOVERNOR  GOVERNOR		
0720 WESTTOWN 1 GOVERNOR 0725 WESTTOWN 2 GOVERNOR 0730 WESTTOWN 3 GOVERNOR 0733 WESTTOWN 4 GOVERNOR 0734 WESTTOWN 5 GOVERNOR 0735 EAST WHITELAND 1 GOVERNOR 0740 EAST WHITELAND 2 GOVERNOR 0745 EAST WHITELAND 3 GOVERNOR 0750 EAST WHITELAND 4 GOVERNOR 0752 EAST WHITELAND 5 GOVERNOR 0754 EAST WHITELAND 6 GOVERNOR 0759 WEST WHITELAND 1 GOVERNOR 0760 WEST WHITELAND 2 GOVERNOR 0761 WEST WHITELAND 3 GOVERNOR		
0725 WESTTOWN 2 0730 WESTTOWN 3 GOVERNOR 0733 WESTTOWN 4 GOVERNOR 0734 WESTTOWN 5 GOVERNOR 0740 EAST WHITELAND 1 GOVERNOR 0745 EAST WHITELAND 3 GOVERNOR 0750 EAST WHITELAND 4 GOVERNOR 0752 EAST WHITELAND 5 GOVERNOR 0754 EAST WHITELAND 6 GOVERNOR 0759 WEST WHITELAND 1 GOVERNOR 0760 WEST WHITELAND 2 GOVERNOR 0761 WEST WHITELAND 3 GOVERNOR 0761 WEST WHITELAND 3		
0730 WESTTOWN 3 GOVERNOR 0733 WESTTOWN 4 GOVERNOR 0734 WESTTOWN 5 GOVERNOR 0735 EAST WHITELAND 1 GOVERNOR 0740 EAST WHITELAND 2 GOVERNOR 0745 EAST WHITELAND 3 GOVERNOR 0750 EAST WHITELAND 4 GOVERNOR 0752 EAST WHITELAND 5 GOVERNOR 0754 EAST WHITELAND 6 GOVERNOR 0759 WEST WHITELAND 1 GOVERNOR 0760 WEST WHITELAND 2 GOVERNOR 0761 WEST WHITELAND 3		
0733 WESTTOWN 4  0734 WESTTOWN 5  0735 EAST WHITELAND 1  0740 EAST WHITELAND 2  0745 EAST WHITELAND 3  0750 EAST WHITELAND 4  0752 EAST WHITELAND 5  0754 EAST WHITELAND 6  0759 WEST WHITELAND 1  0760 WEST WHITELAND 2  0761 WEST WHITELAND 3  GOVERNOR  GOVERNOR  GOVERNOR  GOVERNOR  GOVERNOR  GOVERNOR  GOVERNOR  GOVERNOR		
0734 WESTTOWN 5 0735 EAST WHITELAND 1 0740 EAST WHITELAND 2 0745 EAST WHITELAND 3 0750 EAST WHITELAND 4 0752 EAST WHITELAND 5 0754 EAST WHITELAND 6 0759 WEST WHITELAND 1 0760 WEST WHITELAND 2 0761 WEST WHITELAND 3		
0735 EAST WHITELAND 1 0740 EAST WHITELAND 2 0745 EAST WHITELAND 3 0750 EAST WHITELAND 4 0752 EAST WHITELAND 5 0754 EAST WHITELAND 6 0759 WEST WHITELAND 1 0760 WEST WHITELAND 2 0761 WEST WHITELAND 3		
0740 EAST WHITELAND 2 0745 EAST WHITELAND 3 0750 EAST WHITELAND 4 0752 EAST WHITELAND 5 0754 EAST WHITELAND 6 0759 WEST WHITELAND 1 0760 WEST WHITELAND 2 0761 WEST WHITELAND 3 GOVERNOR GOVERNOR GOVERNOR GOVERNOR		
0745 EAST WHITELAND 3 0750 EAST WHITELAND 4 0752 EAST WHITELAND 5 0754 EAST WHITELAND 6 0759 WEST WHITELAND 1 0760 WEST WHITELAND 2 0761 WEST WHITELAND 3 GOVERNOR GOVERNOR GOVERNOR		
0750 EAST WHITELAND 4 0752 EAST WHITELAND 5 0754 EAST WHITELAND 6 0759 WEST WHITELAND 1 0760 WEST WHITELAND 2 0761 WEST WHITELAND 3 GOVERNOR 0760 GOVERNOR 0761 WEST WHITELAND 3		
0752 EAST WHITELAND 5 GOVERNOR 0754 EAST WHITELAND 6 GOVERNOR 0759 WEST WHITELAND 1 GOVERNOR 0760 WEST WHITELAND 2 GOVERNOR 0761 WEST WHITELAND 3 GOVERNOR		
0754 EAST WHITELAND 6 GOVERNOR 0759 WEST WHITELAND 1 GOVERNOR 0760 WEST WHITELAND 2 GOVERNOR 0761 WEST WHITELAND 3 GOVERNOR		
0759 WEST WHITELAND 1 GOVERNOR 0760 WEST WHITELAND 2 GOVERNOR 0761 WEST WHITELAND 3 GOVERNOR		
0760 WEST WHITELAND 2 GOVERNOR 0761 WEST WHITELAND 3 GOVERNOR		
0761 WEST WHITELAND 3 GOVERNOR		
0/62 WEST WHITELAND 4 GOVERNOR		
	0/62 WEST WHITELAND 4	GOVERNOR

OZCO MEST MULTEL AND E	COVERNOR
0763 WEST WHITELAND 5	GOVERNOR
0764 WEST WHITELAND 6	GOVERNOR
0765 WEST WHITELAND 7	GOVERNOR
0770 WILLISTOWN NORTH-1	GOVERNOR
0775 WILLISTOWN NORTH-2	GOVERNOR
0780 WILLISTOWN NORTH-3	GOVERNOR
0785 WILLISTOWN NORTH-4	GOVERNOR
0790 WILLISTOWN NORTH-5	GOVERNOR
0795 WILLISTOWN NORTH-6	GOVERNOR
0800 WILLISTOWN SOUTH-1	GOVERNOR
0805 WILLISTOWN SOUTH-2	GOVERNOR
0806 WILLISTOWN SOUTH-3	GOVERNOR
0810 WEST CHESTER 1	GOVERNOR
0820 WEST CHESTER 2-E	GOVERNOR
0825 WEST CHESTER 2-W	GOVERNOR
0835 WEST CHESTER 3	GOVERNOR
0842 WEST CHESTER 4	GOVERNOR
0846 WEST CHESTER 5	GOVERNOR
0850 WEST CHESTER 6	GOVERNOR
0860 WEST CHESTER 7	GOVERNOR
0050 CALN 2	GOVERNOR, US SENATOR
0080 COATESVILLE 2	GOVERNOR, US SENATOR
0090 COATESVILLE 3	REP G.A. 74TH DIST
0100 COATESVILLE 4	REP G.A. 74TH DIST
0110 COATESVILLE 4-2	US SENATOR, CONGRESS 6TH DIST
0120 COATESVILLE 5	GOVERNOR, CONGRESS 6TH DIST
0440 PARKESBURG NORTH	US SENATOR
0675 VALLEY SOUTH	US SENATOR

In the above analysis, the Republican Governor Candidate Mastriano has the lowest vote total of all Republican candidates in 225 of 230 precincts. This is very similar to what happened in 2014 with Republican Candidate Corbett, and in 2018 with Republican Candidate Wagner.

The consistency in this is alarming, and answers are needed as to what is going on in Pennsylvania's Governor elections. This is now three separate Governor races with three separate candidates showing the same pattern. Do Republicans in Chester County despise **all** of their Governor candidates?

Once again we see the Coatesville precincts breaking the pattern, just as we saw in 2018. We also saw a Parkesburg precinct in 2018, though not the same one. Valley South and Caln 2 are also in the Coatesville area. What is going on in these precincts that causes them to not follow the pattern?

One additional race appears in yellow in 2022, which is the Representative of the General Assembly for the 74<sup>th</sup> District. This district covers the Coatesville area.

More data was run on the 2022 General Election, see below for more information:

The 2022 election results were different from 2014 and 2018, due to the use of mail-in ballots. A breakdown of the total votes, in-person election day votes and mail-in ballot votes are seen in the election results posted by Chester County. The <u>lowest vote total analysis</u> was conducted again on the <u>Republican candidates</u> just in the in-person election day votes, and then in just the mail-in ballot votes. What was found was shocking. See the chart below:

	TOTAL VOTES	ELECTION DAY VOTES	MAIL-IN VOTES
HESTER COUNTY PRECINCTS	2022 WORST PERFORMING REPUBLICAN	2022 ELECTION DAY WORST PERFORMING REPUBLICAN	2022 M.I.B. WORST PERFORMING REPUBLICAN
005 ATGLEN	GOVERNOR	GOVERNOR	GOVERNOR
010 AVONDALE	GOVERNOR	GOVERNOR	US SENATOR
14 BIRMINGHAM 1	GOVERNOR	GOVERNOR	GOVERNOR
15 BIRMINGHAM 2	GOVERNOR	GOVERNOR	GOVERNOR
20 EAST BRADFORD N-1	GOVERNOR	GOVERNOR	GOVERNOR
21 EAST BRADFORD N-2	GOVERNOR	GOVERNOR	GOVERNOR
23 EAST BRADFORD S-1	GOVERNOR	GOVERNOR	GOVERNOR
24 EAST BRADFORD S-2	GOVERNOR	GOVERNOR	GOVERNOR
25 WEST BRADFORD 1	GOVERNOR	GOVERNOR	GOVERNOR
30 WEST BRADFORD 2	GOVERNOR	GOVERNOR	GOVERNOR
31 WEST BRADFORD 3	GOVERNOR	GOVERNOR	GOVERNOR
32 WEST BRADFORD 4	GOVERNOR	GOVERNOR	GOVERNOR
33 WEST BRADFORD 5	GOVERNOR	GOVERNOR	GOVERNOR
35 EAST BRANDYWINE N-1	GOVERNOR	GOVERNOR	GOVERNOR
36 EAST BRANDYWINE N-2	GOVERNOR	GOVERNOR	GOVERNOR
38 EAST BRANDYWINE S	GOVERNOR	GOVERNOR	GOVERNOR
40 WEST BRANDYWINE E	GOVERNOR	GOVERNOR	GOVERNOR
41 WEST BRANDYWINE E-2	GOVERNOR	GOVERNOR	GOVERNOR
43 WEST BRANDYWINE W	GOVERNOR	GOVERNOR	GOVERNOR
45 CALN 1	GOVERNOR	GOVERNOR	GOVERNOR
53 CALN 3	GOVERNOR	GOVERNOR	GOVERNOR
54 CALN 4	GOVERNOR	GOVERNOR	GOVERNOR
55 EAST CALN 1	GOVERNOR	GOVERNOR	GOVERNOR
56 EAST CALN 2			
	GOVERNOR	GOVERNOR	US SENATOR
60 WEST CALN 1	GOVERNOR	GOVERNOR	GOVERNOR
61 WEST CALN 2	GOVERNOR	GOVERNOR	GOVERNOR
65 CHARLESTOWN	GOVERNOR	GOVERNOR	GOVERNOR
70 COATESVILLE 1	GOVERNOR	GOVERNOR, US SENATOR	GOVERNOR
40 S COATESVILLE	GOVERNOR	GOVERNOR	GOVERNOR
45 NORTH COVENTRY EAST	GOVERNOR	GOVERNOR	GOVERNOR
50 NORTH COVENTRY MID	GOVERNOR	GOVERNOR	GOVERNOR
55 NORTH COVENTRY W-1	GOVERNOR	GOVERNOR	GOVERNOR
56 NORTH COVENTRY W-2	GOVERNOR	GOVERNOR	GOVERNOR
60 EAST COVENTRY 1	GOVERNOR	GOVERNOR	GOVERNOR
65 EAST COVENTRY 2	GOVERNOR	GOVERNOR	GOVERNOR
70 SOUTH COVENTRY	GOVERNOR	GOVERNOR	GOVERNOR
75 E DOWNINGTOWN E	GOVERNOR	GOVERNOR	GOVERNOR
80 E DOWNINGTOWN W	GOVERNOR	GOVERNOR	GOVERNOR
85 W DOWNINGTOWN N	GOVERNOR	GOVERNOR	GOVERNOR
.90 W DOWNINGTOWN S	GOVERNOR	GOVERNOR	US SENATOR
.95 EASTTOWN 1	GOVERNOR	GOVERNOR	GOVERNOR
98 EASTTOWN 2	GOVERNOR	GOVERNOR	GOVERNOR
01 EASTTOWN 3	GOVERNOR	GOVERNOR	GOVERNOR
04 EASTTOWN 4	GOVERNOR	GOVERNOR	GOVERNOR
07 EASTTOWN 5	GOVERNOR	GOVERNOR	GOVERNOR
10 EASTTOWN 6	GOVERNOR	GOVERNOR	GOVERNOR
13 EASTTOWN 7	GOVERNOR	GOVERNOR	GOVERNOR
15 ELK	GOVERNOR	GOVERNOR	GOVERNOR, CONGRESS 6TH DIST
20 ELVERSON	GOVERNOR	GOVERNOR	GOVERNOR
25 EAST FALLOWFIELD E	GOVERNOR	GOVERNOR	GOVERNOR
30 EAST FALLOWFIELD W	GOVERNOR	GOVERNOR	GOVERNOR
35 WEST FALLOWFIELD	GOVERNOR	GOVERNOR	GOVERNOR
40 FRANKLIN	GOVERNOR	GOVERNOR	GOVERNOR
43 EAST GOSHEN 1	GOVERNOR	GOVERNOR	GOVERNOR
44 EAST GOSHEN 2	GOVERNOR	GOVERNOR	GOVERNOR
45 EAST GOSHEN 3	GOVERNOR	GOVERNOR	GOVERNOR
46 EAST GOSHEN 4	GOVERNOR	GOVERNOR	GOVERNOR
47 EAST GOSHEN 5	GOVERNOR	GOVERNOR	GOVERNOR
48 EAST GOSHEN 6	GOVERNOR	GOVERNOR	GOVERNOR
49 EAST GOSHEN 7	GOVERNOR	GOVERNOR	GOVERNOR
50 EAST GOSHEN 8	GOVERNOR	GOVERNOR	GOVERNOR
51 EAST GOSHEN 9	GOVERNOR	GOVERNOR	GOVERNOR
55 WEST GOSHEN N-1	GOVERNOR	GOVERNOR	GOVERNOR
60 WEST GOSHEN N-2	GOVERNOR	GOVERNOR	GOVERNOR
61 WEST GOSHEN N-3	GOVERNOR	GOVERNOR	GOVERNOR
62 WEST GOSHEN N-4	GOVERNOR	GOVERNOR	GOVERNOR
65 WEST GOSHEN M-1	GOVERNOR	GOVERNOR	GOVERNOR, US SENATOR
70 WEST GOSHEN M-2	GOVERNOR	GOVERNOR	GOVERNOR
75 WEST GOSHEN S-1	GOVERNOR	GOVERNOR	GOVERNOR
80 WEST GOSHEN S-2	GOVERNOR	GOVERNOR	GOVERNOR
85 WEST GOSHEN S-3	GOVERNOR	GOVERNOR	GOVERNOR
86 WEST GOSHEN S-4	GOVERNOR	GOVERNOR	GOVERNOR
90 HIGHLAND	GOVERNOR	GOVERNOR	GOVERNOR
295 HONEY BROOK BORO	GOVERNOR	GOVERNOR	GOVERNOR

0300 HONEY BROOK TWP 1	GOVERNOR	GOVERNOR	GOVERNOR
0301 HONEY BROOK TWP 2	GOVERNOR	GOVERNOR	GOVERNOR
0305 KENNETT SQ. NORTH	GOVERNOR	GOVERNOR	GOVERNOR
0310 KENNETT SQUARE S-1	GOVERNOR	GOVERNOR	GOVERNOR
-			
0315 KENNETT SQUARE S-2	GOVERNOR	GOVERNOR	GOVERNOR
0320 KENNETT TWP-1	GOVERNOR	GOVERNOR	GOVERNOR
0325 KENNETT TWP-2	GOVERNOR	GOVERNOR	GOVERNOR
0328 KENNETT TWP 3	GOVERNOR	GOVERNOR	GOVERNOR
0329 KENNETT TWP-4	GOVERNOR	GOVERNOR	GOVERNOR
0330 LONDON BRITAIN	GOVERNOR	GOVERNOR	GOVERNOR
0335 LONDONDERRY	GOVERNOR	GOVERNOR	GOVERNOR
0340 LONDON GROVE CH	GOVERNOR	GOVERNOR	GOVERNOR
0345 LONDON GROVE S	GOVERNOR	GOVERNOR	GOVERNOR
0350 MALVERN	GOVERNOR		
		GOVERNOR	GOVERNOR
0355 EAST MARLBOROUGH E	GOVERNOR	GOVERNOR	GOVERNOR
0356 EAST MARLBOROUGH S	GOVERNOR	GOVERNOR	GOVERNOR
0360 EAST MARLBOROUGH W	GOVERNOR	GOVERNOR	GOVERNOR
0365 WEST MARLBOROUGH	GOVERNOR	GOVERNOR	CONGRESS 6TH DIST
0370 MODENA	GOVERNOR	GOVERNOR	GOVERNOR
0375 EAST NANTMEAL	GOVERNOR	GOVERNOR	GOVERNOR
0380 WEST NANTMEAL	GOVERNOR	GOVERNOR	GOVERNOR, CONGRESS 6TH DIST
385 NEW GARDEN NORTH	GOVERNOR	GOVERNOR	GOVERNOR
390 NEW GARDEN SOUTH-1	GOVERNOR	GOVERNOR	GOVERNOR
0391 NEW GARDEN SOUTH-2	GOVERNOR	GOVERNOR	GOVERNOR
395 NEW LONDON	GOVERNOR	GOVERNOR	GOVERNOR
0400 NEWLIN	GOVERNOR	GOVERNOR	GOVERNOR
0405 EAST NOTTINGHAM	GOVERNOR	GOVERNOR	GOVERNOR
0406 EAST NOTTINGHAM W	GOVERNOR	GOVERNOR	GOVERNOR
0410 WEST NOTTINGHAM	GOVERNOR	GOVERNOR	GOVERNOR
0415 OXFORD EAST	GOVERNOR	GOVERNOR	GOVERNOR
0420 OXFORD WEST	GOVERNOR	GOVERNOR	GOVERNOR
0425 LOWER OXFORD E	GOVERNOR	GOVERNOR	GOVERNOR
0430 LOWER OXFORD WEST	GOVERNOR	GOVERNOR	GOVERNOR
0435 UPPER OXFORD	GOVERNOR	GOVERNOR	GOVERNOR
0445 PARKESBURG SOUTH	GOVERNOR	GOVERNOR	GOVERNOR
0450 PENN	GOVERNOR	GOVERNOR	GOVERNOR
0453 PENNSBURY N-1	GOVERNOR	GOVERNOR	GOVERNOR
0454 PENNSBURY NORTH-2	GOVERNOR	GOVERNOR	GOVERNOR, CONGRESS 6TH DIST
0456 PENNSBURY SOUTH-1	GOVERNOR	GOVERNOR	GOVERNOR
0457 PENNSBURY SOUTH-2	GOVERNOR	GOVERNOR	GOVERNOR
0461 PHOENIXVILLE NORTH-1	GOVERNOR	GOVERNOR	GOVERNOR, US SENATOR
0462 PHOENIXVILLE NORTH-2	GOVERNOR	GOVERNOR	US SENATOR
0463 PHOENIXVILLE NORTH-3	GOVERNOR	GOVERNOR	GOVERNOR
0467 PHOENIXVILLE M-1	GOVERNOR	GOVERNOR	GOVERNOR
0468 PHOENIXVILLE M-2	GOVERNOR	GOVERNOR	GOVERNOR
0469 PHOENIXVILLE M-3	GOVERNOR	GOVERNOR	GOVERNOR, US SENATOR
0472 PHOENIXVILLE EAST-1	GOVERNOR	GOVERNOR	GOVERNOR
0473 PHOENIXVILLE EAST-2	GOVERNOR	GOVERNOR	GOVERNOR
0474 PHOENIXVILLE EAST-3	GOVERNOR	GOVERNOR	GOVERNOR
		GOVERNOR	GOVERNOR
0477 PHOENIXVILLE WEST-1	GOVERNOR	GOVERNOR	GOVERNOR
0478 PHOENIXVILLE WEST-2	GOVERNOR	GOVERNOR	GOVERNOR
0479 PHOENIXVILLE WEST-3	GOVERNOR	GOVERNOR	GOVERNOR
0515 EAST PIKELAND 1	GOVERNOR	GOVERNOR	GOVERNOR
0520 EAST PIKELAND 2	GOVERNOR	GOVERNOR	GOVERNOR
0521 EAST PIKELAND 3	GOVERNOR	GOVERNOR	GOVERNOR
0525 WEST PIKELAND	GOVERNOR	GOVERNOR	GOVERNOR
0530 POCOPSON	GOVERNOR	GOVERNOR	GOVERNOR
1535 SADSBURY NORTH	GOVERNOR	GOVERNOR	GOVERNOR
540 SADSBURY SOUTH	GOVERNOR	GOVERNOR	GOVERNOR
545 WEST SADSBURY	GOVERNOR	GOVERNOR	GOVERNOR
1550 SCHUYLKILL 1	GOVERNOR	GOVERNOR	GOVERNOR
555 SCHUYLKILL 2	GOVERNOR	GOVERNOR	GOVERNOR
556 SCHUYLKILL 3	GOVERNOR	GOVERNOR	GOVERNOR
1558 SCHUYLKILL 4	GOVERNOR	GOVERNOR	GOVERNOR
560 SPRING CITY 1	GOVERNOR	GOVERNOR	GOVERNOR
565 SPRING CITY 2	GOVERNOR	GOVERNOR, US SENATOR	GOVERNOR, REP G.A. 26TH DIST
570 SPRING CITY 3	GOVERNOR	GOVERNOR	GOVERNOR
575 SPRING CITY 4	GOVERNOR	GOVERNOR	GOVERNOR
580 THORNBURY 1	GOVERNOR	GOVERNOR	GOVERNOR
581 THORNBURY 2	GOVERNOR	GOVERNOR	GOVERNOR
585 TREDYFFRIN EAST-1	GOVERNOR	GOVERNOR	GOVERNOR
590 TREDYFFRIN EAST-2	GOVERNOR	GOVERNOR	GOVERNOR
595 TREDYFFRIN EAST-3	GOVERNOR	GOVERNOR	
ועבה ו ובה ו בעים ו ווא בעים ו וויבה ו וויבה ו בעים ו וויבה וויבה בעים ו			GOVERNOR
	GOVERNOR	GOVERNOR	GOVERNOR
		GOVERNOR	GOVERNOR
600 TREDYFFRIN EAST-4	GOVERNOR		
600 TREDYFFRIN EAST-4 605 TREDYFFRIN EAST-5	GOVERNOR		GOVERNOR
600 TREDYFFRIN EAST-4 605 TREDYFFRIN EAST-5 614 TREDYFFRIN MID-1	GOVERNOR	GOVERNOR	
600 TREDYFFRIN EAST-4 605 TREDYFFRIN EAST-5 614 TREDYFFRIN MID-1		GOVERNOR GOVERNOR	GOVERNOR
600 TREDYFFRIN EAST-4 1605 TREDYFFRIN EAST-5 1614 TREDYFFRIN MID-1 1615 TREDYFFRIN MID - 2	GOVERNOR GOVERNOR	GOVERNOR	GOVERNOR
1600 TREDYFFRIN EAST-4 1605 TREDYFFRIN EAST-5 1614 TREDYFFRIN MID-1 1615 TREDYFFRIN MID - 2 1616 TREDYFFRIN MID-3	GOVERNOR GOVERNOR GOVERNOR	GOVERNOR GOVERNOR	GOVERNOR GOVERNOR
600 TREDYFFRIN EAST-4 605 TREDYFFRIN EAST-5 614 TREDYFFRIN MID-1 615 TREDYFFRIN MID - 2 616 TREDYFFRIN MID-3 617 TREDYFFRIN MID-4	GOVERNOR GOVERNOR GOVERNOR GOVERNOR	GOVERNOR GOVERNOR GOVERNOR	GOVERNOR GOVERNOR GOVERNOR
600 TREDYFFRIN EAST-4 605 TREDYFFRIN EAST-5 614 TREDYFFRIN MID-1 615 TREDYFFRIN MID - 2 616 TREDYFFRIN MID-3 617 TREDYFFRIN MID-4	GOVERNOR GOVERNOR GOVERNOR	GOVERNOR GOVERNOR	GOVERNOR GOVERNOR
0600 TREDYFFRIN EAST-4 0605 TREDYFFRIN EAST-5 0614 TREDYFFRIN MID-1 0615 TREDYFFRIN MID - 2 0616 TREDYFFRIN MID-3 0617 TREDYFFRIN MID-4	GOVERNOR GOVERNOR GOVERNOR	GOVERNOR GOVERNOR	GOVERNOR GOVERNOR
0600 TREDYFFRIN EAST-4 0605 TREDYFFRIN EAST-5 0614 TREDYFFRIN MID-1 0615 TREDYFFRIN MID - 2 0616 TREDYFFRIN MID-3	GOVERNOR GOVERNOR GOVERNOR GOVERNOR	GOVERNOR GOVERNOR GOVERNOR	GOVERNOR GOVERNOR GOVERNOR

0675 VALLEY SOUTH	US SENATOR	US SENATOR	GOVERNOR
0440 PARKESBURG NORTH	US SENATOR	US SENATOR	GOVERNOR
0120 COATESVILLE 5	GOVERNOR, CONGRESS 6TH DIST	CONGRESS 6TH DIST	GOVERNOR
0110 COATESVILLE 4-2	US SENATOR, CONGRESS 6TH DIST	REP G.A. 74TH DIST	GOVERNOR, US SENATOR, CONGRESS 6TH
0100 COATESVILLE 4	REP G.A. 74TH DIST	REP G.A. 74TH DIST	GOVERNOR, US SENATOR
0090 COATESVILLE 3	REP G.A. 74TH DIST	REP G.A. 74TH DIST	US SENATOR
0080 COATESVILLE 2	GOVERNOR, US SENATOR	GOVERNOR	US SENATOR, CONGRESS 6TH
0050 CALN 2	GOVERNOR, US SENATOR	GOVERNOR, US SENATOR	US SENATOR
0860 WEST CHESTER 7	GOVERNOR	GOVERNOR	GOVERNOR
0850 WEST CHESTER 6	GOVERNOR	GOVERNOR	GOVERNOR
0846 WEST CHESTER 5	GOVERNOR	GOVERNOR	
			GOVERNOR
0842 WEST CHESTER 4	GOVERNOR	GOVERNOR	GOVERNOR
0835 WEST CHESTER 3	GOVERNOR	GOVERNOR	GOVERNOR
0825 WEST CHESTER 2-W	GOVERNOR	GOVERNOR	GOVERNOR
0820 WEST CHESTER 2-E	GOVERNOR	GOVERNOR	GOVERNOR
0810 WEST CHESTER 1	GOVERNOR	GOVERNOR	GOVERNOR
0806 WILLISTOWN SOUTH-3	GOVERNOR	GOVERNOR	GOVERNOR
1805 WILLISTOWN SOUTH-2	GOVERNOR	GOVERNOR	GOVERNOR
1800 WILLISTOWN SOUTH-1	GOVERNOR	GOVERNOR	GOVERNOR
795 WILLISTOWN NORTH-6	GOVERNOR	GOVERNOR	CONGRESS 6TH DIST
790 WILLISTOWN NORTH-5	GOVERNOR	GOVERNOR	GOVERNOR
785 WILLISTOWN NORTH-4	GOVERNOR	GOVERNOR	GOVERNOR
780 WILLISTOWN NORTH-3	GOVERNOR	GOVERNOR	GOVERNOR
775 WILLISTOWN NORTH-2	GOVERNOR	GOVERNOR	GOVERNOR
770 WILLISTOWN NORTH-1	GOVERNOR	GOVERNOR	GOVERNOR
765 WEST WHITELAND 7	GOVERNOR	GOVERNOR	GOVERNOR
764 WEST WHITELAND 6	GOVERNOR	GOVERNOR	GOVERNOR
763 WEST WHITELAND 5	GOVERNOR	GOVERNOR	GOVERNOR
762 WEST WHITELAND 4	GOVERNOR	GOVERNOR	GOVERNOR
761 WEST WHITELAND 3	GOVERNOR	GOVERNOR	GOVERNOR
760 WEST WHITELAND 2	GOVERNOR	GOVERNOR	GOVERNOR
759 WEST WHITELAND 1	GOVERNOR	GOVERNOR	GOVERNOR
754 EAST WHITELAND 6	GOVERNOR	GOVERNOR	GOVERNOR
752 EAST WHITELAND 5	GOVERNOR	GOVERNOR	GOVERNOR
750 EAST WHITELAND 4	GOVERNOR	GOVERNOR	GOVERNOR
745 EAST WHITELAND 3	GOVERNOR	GOVERNOR	GOVERNOR
740 EAST WHITELAND 2	GOVERNOR	GOVERNOR	GOVERNOR
735 EAST WHITELAND 1	GOVERNOR	GOVERNOR	GOVERNOR
734 WESTTOWN 5	GOVERNOR	GOVERNOR	GOVERNOR
733 WESTTOWN 4	GOVERNOR	GOVERNOR	GOVERNOR
730 WESTTOWN 3	GOVERNOR	GOVERNOR	GOVERNOR
725 WESTTOWN 2	GOVERNOR	GOVERNOR	GOVERNOR
720 WESTTOWN 1	GOVERNOR	GOVERNOR	GOVERNOR
715 WEST GROVE 2	GOVERNOR	GOVERNOR	GOVERNOR, US SENATOR, CONGRESS 6TH
710 WEST GROVE 1	GOVERNOR	GOVERNOR	GOVERNOR, CONGRESS 6TH DIST
705 WARWICK WEST	GOVERNOR	GOVERNOR	GOVERNOR, SENATOR 44TH DISTRICT
700 WARWICK EAST	GOVERNOR	GOVERNOR	GOVERNOR
695 WALLACE	GOVERNOR	GOVERNOR	GOVERNOR
693 WEST VINCENT 2	GOVERNOR	GOVERNOR	GOVERNOR
1690 WEST VINCENT 1	GOVERNOR	GOVERNOR	GOVERNOR
0683 EAST VINCENT 4	GOVERNOR	GOVERNOR	GOVERNOR
0682 EAST VINCENT 3	GOVERNOR	GOVERNOR	GOVERNOR
0681 EAST VINCENT 2	GOVERNOR	GOVERNOR	GOVERNOR
0680 EAST VINCENT 1	GOVERNOR	GOVERNOR	GOVERNOR
0672 VALLEY N-3	GOVERNOR	GOVERNOR	GOVERNOR
0671 VALLEY N-2	GOVERNOR	GOVERNOR	GOVERNOR
1670 VALLEY N-1	GOVERNOR	GOVERNOR	GOVERNOR
0667 UPPER UWCHLAN 3	GOVERNOR	GOVERNOR	GOVERNOR
0666 UPPER UWCHLAN 2	GOVERNOR	GOVERNOR	GOVERNOR
1665 UPPER UWCHLAN 1	GOVERNOR	GOVERNOR	GOVERNOR
0661 UWCHLAN 9	GOVERNOR	GOVERNOR	GOVERNOR
660 UWCHLAN 8	GOVERNOR	GOVERNOR	GOVERNOR
659 UWCHLAN 7	GOVERNOR	GOVERNOR	GOVERNOR
658 UWCHLAN 6	GOVERNOR	GOVERNOR	GOVERNOR
657 UWCHLAN 5	GOVERNOR	GOVERNOR	GOVERNOR
1656 UWCHLAN 4	GOVERNOR	GOVERNOR	GOVERNOR
1655 UWCHLAN 3	GOVERNOR	GOVERNOR	GOVERNOR
0654 UWCHLAN 2	GOVERNOR	GOVERNOR	GOVERNOR
0653 UWCHLAN 1	GOVERNOR GOVERNOR	GOVERNOR	GOVERNOR GOVERNOR
0645 TREDYFFRIN WEST-4 0647 TREDYFFRIN WEST-5	GOVERNOR	GOVERNOR GOVERNOR	GOVERNOR
640 TREDYFFRIN WEST-3	GOVERNOR	GOVERNOR	GOVERNOR
	GOVERNOR	GOVERNOR	GOVERNOR
	COVERNOR	COVERNOR	COVERNOR
630 TREDYFFRIN WEST-1 635 TREDYFFRIN WEST-2	GOVERNOR	GOVERNOR	GOVERNOR

TOTAL VOTES	ELECTION DAY VOTES	MAIL-IN VOTES
GOVERNOR IS THE LOWEST VOTE TOTAL IN 225/230 PRECINC	S GOVERNOR IS THE LOWEST VOTE TOTAL IN 224/230 PRECINCTS	GOVERNOR IS THE LOWEST VOTE TOTAL IN 221/230 PRECINCTS
US SENATOR IS THE LOWEST VOTE TOTAL IN 5/230 PRECINCTS	US SENATOR IS THE LOWEST VOTE TOTAL IN 5/230 PRECINCTS	US SENATOR IS THE LOWEST VOTE TOTAL IN 13/230 PRECINCTS
CONGRESS 6TH DIST IS THE LOWEST VOTE TOTAL IN 2 PRECIN	CTS REP G.A. 74TH DIST IS THE LOWEST VOTE TOTAL IN 3 PRECINCTS	CONGRESS 6TH DIST IS THE LOWEST VOTE TOTAL IN 9/230 PRECINCTS
REP G.A. 74TH DIST IS THE LOWEST VOTE TOTAL IN 2 PRECINC	CONGRESS 6TH DIST IS THE LOWEST VOTE TOTAL IN 1 PRECINCT	
0080 COATESVILLE 2	0070 COATESVILLE 1	0010 AVONDALE
0090 COATESVILLE 3	0565 SPRING CITY 2	0056 EAST CALN 2
0100 COATESVILLE 4	0050 CALN 2	0190 W DOWNINGTOWN S
0110 COATESVILLE 4-2	0090 COATESVILLE 3	0215 ELK
0120 COATESVILLE 5	0100 COATESVILLE 4	0265 WEST GOSHEN M-1
0440 PARKESBURG NORTH	0110 COATESVILLE 4-2	0365 WEST MARLBOROUGH
0675 VALLEY SOUTH	0120 COATESVILLE 5	0380 WEST NANTMEAL
	0440 PARKESBURG NORTH	0454 PENNSBURY NORTH-2
	0675 VALLEY SOUTH	0461 PHOENIXVILLE NORTH-1
		0469 PHOENIXVILLE M-3
		0565 SPRING CITY 2
		0705 WARWICK WEST
		0710 WEST GROVE 1
		0715 WEST GROVE 2
		0795 WILLISTOWN NORTH-6
		0050 CALN 2
		0080 COATESVILLE 2
		0090 COATESVILLE 3
		0100 COATESVILLE 4
		0110 COATESVILLE 4-2

The above shows something very important. For the in-person election day votes, 224 of 230 precincts gave the Republican governor candidate the lowest vote total out of all the Republican candidates on the ballot (with three ties). Is that natural? For the mail-in votes, 221 of 230 precincts gave the Republican governor candidate the lowest vote total (with 12 ties) out of all the Republican candidates on the ballot. Could this be natural also?

Could there be two separate algorithms running – one for the election day votes, and one for the mail-in ballot votes? Could these algorithms be taking votes off Mastriano and adding them to Shapiro? How do you explain each category, both election day and mail-in ballot votes, having the Republican governor candidate with the lowest vote total across almost every precinct?

A report was published in 2023 by an accomplished data analyst and software developer who had obtained 2020 cast vote records from hundreds of counties throughout 27 states in the country. According to this report, which focused on the first nine of the 27 states, evidence from the cast vote records shows that mail-in ballot votes were indeed manipulated in 2020. In the "Summary of Findings," it is stated: "These findings demonstrate proof that the mail-in votes in the 2020 General elections in those states were altered via a software algorithm." To see the Fingerprints of Fraud report by Jeffrey O'Donnell showing this, CLICK HERE. Does mail-in ballot vote manipulation explain the low vote total patterns shown for the Republican Governor Candidate Mastriano in 2022, since mail-in ballots were part of this election?

If algorithms are running on the in-person election day votes, would it be happening on the precinct voting machines in Chester County? Are the USB sticks from Voter Services that are preprogrammed for each precinct each election preloaded with votes or an algorithm? Would this algorithm keep the total number of voters who show up the same but shift votes around between candidates that no one would be able to see?

Where would mail-in ballot algorithms be run if they are occuring? Would this be happening at the central counting area in Chester County on the mail-in ballot tabulators? Are the USB sticks from Voter Services that are preprogrammed for each mail-in ballot tabulator preloaded with an algorithm? Would an algorithm there keep the total number of voters who voted the same but shift votes around between candidates that no one would be able to see?

Another important takeaway is doing this analysis finds precincts that do not match the pattern. If an algorithm was running, why didn't the "yellow" precincts follow the pattern? Was something different going on at these precincts to change the vote total pattern? Should these precincts be asked about what went on there during this election? Note that precincts 565 Spring City 2, 050 Caln 2, 090 Coatesville 3, 100 Coatesville 4, and 110

Coatesville 4-2 don't follow the pattern in either the election day nor the mail-in ballot categories. What happened at these precincts that this outcome was achieved? What is going on in the Coatesville and surrounding area precincts in general, since they appear not matching the pattern in the final total outcome, the election day outcome and the mail-in outcome?

Now let's look at which Democratic candidate received the highest vote total in the 2022 General Election:

CHESTER COUNTY PRECINCTS	2022 HIGHEST PERFORMING DEMOCRAT
0005 ATGLEN	GOVERNOR
0010 AVONDALE	GOVERNOR
0014 BIRMINGHAM 1	GOVERNOR
0015 BIRMINGHAM 2	GOVERNOR
0020 EAST BRADFORD N-1	GOVERNOR
0021 EAST BRADFORD N-2	GOVERNOR
0023 EAST BRADFORD S-1	GOVERNOR
0023 EAST BRADFORD S-2	GOVERNOR
	GOVERNOR
0025 WEST BRADFORD 1	
0030 WEST BRADFORD 2	GOVERNOR
0031 WEST BRADFORD 3	GOVERNOR
0032 WEST BRADFORD 4	GOVERNOR
0033 WEST BRADFORD 5	GOVERNOR
0035 EAST BRANDYWINE N-1	GOVERNOR
0036 EAST BRANDYWINE N-2	GOVERNOR
0038 EAST BRANDYWINE S	GOVERNOR
0040 WEST BRANDYWINE E	GOVERNOR
0041 WEST BRANDYWINE E-2	GOVERNOR
0043 WEST BRANDYWINE W	GOVERNOR
0045 CALN 1	GOVERNOR
0043 CALN 1 0053 CALN 3	GOVERNOR
0054 CALN 4	GOVERNOR
0055 EAST CALN 1	GOVERNOR
0056 EAST CALN 2	GOVERNOR
0060 WEST CALN 1	GOVERNOR
0061 WEST CALN 2	GOVERNOR
0065 CHARLESTOWN	GOVERNOR
0140 S COATESVILLE	GOVERNOR
0145 NORTH COVENTRY EAST	GOVERNOR
0150 NORTH COVENTRY MID	GOVERNOR
0155 NORTH COVENTRY W-1	GOVERNOR
0156 NORTH COVENTRY W-2	GOVERNOR
0160 EAST COVENTRY 1	GOVERNOR
0165 EAST COVENTRY 2	GOVERNOR
0170 SOUTH COVENTRY	GOVERNOR
0175 E DOWNINGTOWN E	GOVERNOR
0180 E DOWNINGTOWN W	GOVERNOR
0185 W DOWNINGTOWN N	GOVERNOR
0190 W DOWNINGTOWN S	GOVERNOR
0195 EASTTOWN 1	GOVERNOR
0198 EASTTOWN 2	GOVERNOR
0201 EASTTOWN 3	GOVERNOR
0204 EASTTOWN 4	GOVERNOR
0207 EASTTOWN 5	GOVERNOR
0210 EASTTOWN 6	GOVERNOR
0213 EASTTOWN 7	GOVERNOR
0215 ELK	GOVERNOR
0220 ELVERSON	GOVERNOR
0225 EAST FALLOWFIELD E	GOVERNOR
0230 EAST FALLOWFIELD W	GOVERNOR
0235 WEST FALLOWFIELD	GOVERNOR
0240 FRANKLIN	GOVERNOR
0243 EAST GOSHEN 1	GOVERNOR
0244 EAST GOSHEN 2	GOVERNOR
0245 EAST GOSHEN 3	GOVERNOR
0246 EAST GOSHEN 4	GOVERNOR
0247 EAST GOSHEN 5	GOVERNOR
0248 EAST GOSHEN 6	GOVERNOR

0249 EAST GOSHEN 7	GOVERNOR
0250 EAST GOSHEN 8	GOVERNOR
0251 EAST GOSHEN 9	GOVERNOR
0255 WEST GOSHEN N-1	GOVERNOR
0260 WEST GOSHEN N-2	GOVERNOR
0261 WEST GOSHEN N-3	GOVERNOR
0262 WEST GOSHEN N-4	GOVERNOR
0265 WEST GOSHEN M-1	GOVERNOR
0270 WEST GOSHEN M-2	GOVERNOR
0275 WEST GOSHEN S-1	GOVERNOR
0280 WEST GOSHEN S-2	GOVERNOR
0285 WEST GOSHEN S-3	GOVERNOR
0286 WEST GOSHEN S-4	GOVERNOR
0290 HIGHLAND	GOVERNOR
0295 HONEY BROOK BORO	GOVERNOR
0300 HONEY BROOK TWP 1	GOVERNOR
0301 HONEY BROOK TWP 2	GOVERNOR
0305 KENNETT SQ. NORTH	GOVERNOR
0310 KENNETT SQUARE S-1	GOVERNOR
0315 KENNETT SQUARE S-2	GOVERNOR
0320 KENNETT TWP-1	GOVERNOR
0325 KENNETT TWP-2	GOVERNOR
0328 KENNETT TWP 3	GOVERNOR
0329 KENNETT TWP-4	GOVERNOR
0330 LONDON BRITAIN	GOVERNOR
0335 LONDONDERRY	GOVERNOR
0340 LONDON GROVE CH	GOVERNOR
0345 LONDON GROVE S	GOVERNOR
0350 MALVERN	GOVERNOR
0355 EAST MARLBOROUGH E	GOVERNOR
0356 EAST MARLBOROUGH S	GOVERNOR
0360 EAST MARLBOROUGH W	GOVERNOR
0365 WEST MARLBOROUGH	GOVERNOR
0370 MODENA	GOVERNOR
0375 EAST NANTMEAL	GOVERNOR
0380 WEST NANTMEAL	GOVERNOR
0385 NEW GARDEN NORTH	GOVERNOR
0390 NEW GARDEN SOUTH-1	GOVERNOR
0391 NEW GARDEN SOUTH-2	GOVERNOR
0395 NEW LONDON	GOVERNOR
0400 NEWLIN	GOVERNOR
0405 EAST NOTTINGHAM	GOVERNOR
0406 EAST NOTTINGHAM W	GOVERNOR
0410 WEST NOTTINGHAM	GOVERNOR
0415 OXFORD EAST	GOVERNOR
0420 OXFORD WEST	GOVERNOR
0425 LOWER OXFORD E	GOVERNOR
0430 LOWER OXFORD WEST	GOVERNOR
0435 UPPER OXFORD	GOVERNOR
0445 PARKESBURG SOUTH	GOVERNOR
0450 PENN	GOVERNOR
0453 PENNSBURY N-1	GOVERNOR
0454 PENNSBURY NORTH-2	GOVERNOR
0456 PENNSBURY SOUTH-1	GOVERNOR
0457 PENNSBURY SOUTH-2	GOVERNOR
0461 PHOENIXVILLE NORTH-1	GOVERNOR
0462 PHOENIXVILLE NORTH-2	GOVERNOR
0463 PHOENIXVILLE NORTH-3	GOVERNOR
0467 PHOENIXVILLE M-1	GOVERNOR
0469 PHOENIXVILLE M-3	GOVERNOR
0472 PHOENIXVILLE EAST-1	GOVERNOR
0473 PHOENIXVILLE EAST-2	GOVERNOR
0474 PHOENIXVILLE EAST-3	GOVERNOR
0477 PHOENIXVILLE WEST-1	GOVERNOR

0478 PHOENXVILLE WEST-2 0478 PHOENXVILLE WEST-3 0502 PAST PIKELAND 1 0515 EAST PIKELAND 2 0520 EAST PIKELAND 3 0520 EAST PIKELAND 3 0525 WEST PIKELAND 4 0525 WEST PIKELAND 6 0525 WEST PIKELAND 6 0525 WEST PIKELAND 7 0525 WEST PIKELAND 8 0532 SASSBURY MORTH 9 0540 EAST PIKELAND 8 0540 EAST PIKELAND 8 0540 EAST PIKELAND 8 0540 EAST PIKELAND 9 0540 EAST SADSBURY 900TH 9 0545 WEST SADSBURY 900TH 9 0545 WEST SADSBURY 900TH 9 0555 SCHUYLKILL 1 90VERNOR 9 0555 SCHUYLKILL 1 90VERNOR 9 0556 SCHUYLKILL 2 90VERNOR 9 0556 SCHUYLKILL 3 90VERNOR 9 0556 SCHUYLKILL 3 90VERNOR 9 0556 SCHUYLKILL 4 90VERNOR 9 0556 SCHUYLL 4 90VERNOR 9		
0515 EAST PIKELAND 1 0520 EAST PIKELAND 2 0520 EAST PIKELAND 3 0525 WEST PIKELAND 3 0525 WEST PIKELAND 3 0525 WEST PIKELAND 3 0536 POCOPSON 0538 SADSBURY NORTH 0538 POCOPSON 0540 SADSBURY SOUTH 0545 WEST SADSBURY 9 0540 SADSBURY SOUTH 0550 SCHUY-KILL 1 0550 SCHUY-KILL 2 0550 SCHUY-KILL 2 0565 SCHUY-KILL 3 0565 SCHUY-KILL 3 0565 SCHUY-KILL 3 0565 SCHUY-KILL 3 0565 SCHUY-KILL 4 0565 SCHUY-KILL 4 0565 SCHUY-KILL 3 0565 SCHUY-KILL 3 0568 SCHUY-KILL 3 0576 SCHUY-KILL 3 0580 SPRING CITY 1 0565 SCHUY-KILL 3 0560 SPRING CITY 1 0565 SCHUY-KILL 3 0565 SCHUY-KILL 3 0570 SPRING CITY 1 0565 SCHUY-KILL 3 0565 SCHUY-KILL 3 0570 SPRING CITY 1 0565 SCHUY-KILL 3 0570 SPRING CITY 1 0565 SCHUY-KILL 3 0570 SPRING CITY 1 0565 SCHUY-KILL 3 0570 SPRING CITY 3 0570 SPR	0478 PHOENIXVILLE WEST-2	GOVERNOR
0521 EAST PIKELAND 2 0521 EAST PIKELAND 3 0525 WEST PIKELAND 3 0525 WEST PIKELAND 3 0525 WEST PIKELAND 3 0525 WEST PIKELAND 6 0526 WEST PIKELOND 6 0526 WEST PIKELOND 6 0526 WEST PIKELOND 6 0526 WEST	0479 PHOENIXVILLE WEST-3	GOVERNOR
0525 WEST PIKELAND 3 0525 WEST PIKELAND GOVERNOR 0530 POCOPSON 0530 POCOPSON 0530 POCOPSON 0530 POCOPSON 0530 POCOPSON 0530 POCOPSON 0540 SADSBURY NORTH 0540 WEST SADSBURY 0550 SCHUVKIKL 1 0550 SCHUVKIKL 2 0550 SCHUVKIKL 2 0555 SCHUVKIKL 3 0556 SCHUVKIKL 3 0556 SCHUVKIKL 3 0558 SCHUVKIKL 4 05056 SCHUVKIKL 4 05057 SPRING CITY 1 0565 SCHUVKIKL 3 0570 SPRING CITY 1 0565 SPRING CITY 1 0565 SPRING CITY 2 0570 SPRING CITY 3 0570 SPRING CITY 3 0570 SPRING CITY 4 0580 THORNBURY 2 0581 THORNBURY 2 0581 THORNBURY 2 0581 THORNBURY 2 0582 TREDYFRIN EAST-1 0590 TREDYFRIN EAST-2 0590 TREDYFRIN EAST-2 0591 TREDYFRIN EAST-3 0500 TREDYFRIN EAST-4 0600 TREDYFRIN EAST-4 0601 TREDYFRIN MID-1 0614 TREDYFRIN MID-1 0615 TREDYFRIN MID-2 0616 TREDYFRIN MID-3 0617 TREDYFRIN MID-3 0617 TREDYFRIN MID-3 0617 TREDYFRIN MID-3 0619 TREDYFRIN MID-3 0619 TREDYFRIN MID-3 0619 TREDYFRIN MID-3 0619 TREDYFRIN MID-3 0610 TREDYFRIN MID-3 0600 TREDYFRIN MID-3	0515 EAST PIKELAND 1	GOVERNOR
0525 WEST PIKELAND 0530 POCOPSON 0530 POCOPSON 0530 POCOPSON 0535 SADSBURY SOUTH 0540 SADSBURY SOUTH 0540 SADSBURY SOUTH 0550 SCHUVLKILL 1 0565 SCHUVLKILL 1 0565 SCHUVLKILL 2 0556 SCHUVLKILL 3 0555 SCHUVLKILL 3 0558 SCHUVLKILL 3 0565 SPRING CITY 1 0560 SPRING CITY 1 0560 SPRING CITY 2 0570 SPRING CITY 3 0570 SPRING CITY 3 0570 SPRING CITY 3 0570 SPRING CITY 3 0570 SPRING CITY 4 0570 SPRING CITY 4 0570 SPRING CITY 3 0570 SPRING CITY 4 0570 SPRING CITY 5 0570 SPRING CITY 5 0570 SPRING CITY 6 0570 SPRING CITY 7 0570 SPRING CITY 7 0570 SPRING CITY 8 0570 SPRING CITY 9 0570 SPRING SPRING SPRING SPRING SPRING SPRING SPRING SPRING SPRING SPRIN	0520 EAST PIKELAND 2	GOVERNOR
0.535 ADSBURY NORTH	0521 EAST PIKELAND 3	GOVERNOR
0535 SADSBURY NORTH 0540 SADSBURY OUTH 0540 SADSBURY OUTH 0545 WEST SADSBURY 0550 SCHUYLKILL 1 0506 SCHUYLKILL 2 0506 SCHUYLKILL 3 0506 SPRING CITY 1 0506 SPRING CITY 2 0570 SPRING CITY 2 0570 SPRING CITY 3 0570 SPRING CITY 3 0575 SPRING CITY 3 0575 SPRING CITY 3 0575 SPRING CITY 4 0570 SPRING CITY 4 0570 SPRING CITY 3 0576 SPRING CITY 3 0575 SPRING CITY 4 0570 SPRING CITY 3 0576 SPRING CITY 4 0576 SPRING CITY 4 0576 SPRING CITY 5 0576 SPRING CITY 5 0576 SPRING CITY 6 0576 SPRING CITY 7 0576 SPRING CITY 7 0576 SPRING CITY 7 0576 SPRING CITY 8 0576 SPRING CITY 8 0576 SPRING CITY 9 05	0525 WEST PIKELAND	GOVERNOR
GA45 NASBURY SOUTH	0530 POCOPSON	GOVERNOR
GOVERNOR	0535 SADSBURY NORTH	GOVERNOR
0559 SCHUYLKILL 1 0558 SCHUYLKILL 2 0558 SCHUYLKILL 3 0558 SCHUYLKILL 3 0558 SCHUYLKILL 4 0504 SCHUYLKILL 4 0504 SCHUYLKILL 4 0505 SRING CITY 1 0505 SRING CITY 1 0505 SRING CITY 2 0505 SRING CITY 2 0505 SRING CITY 3 0575 SPRING CITY 3 0575 SPRING CITY 3 0575 SPRING CITY 4 0580 THORNBURY 1 0581 THORNBURY 1 0581 THORNBURY 1 0581 THORNBURY 2 0590 TREDYFFRIN EAST-1 0590 TREDYFFRIN EAST-2 0590 TREDYFFRIN EAST-2 0590 TREDYFRIN EAST-3 0500 TREDYFRIN EAST-3 0500 TREDYFRIN EAST-4 0600 TREDYFRIN MID-1 0515 TREDYFRIN MID-1 0516 TREDYFFRIN MID-2 0516 TREDYFFRIN MID-3 0517 TREDYFFRIN MID-3 0517 TREDYFFRIN MID-4 0518 TREDYFFRIN MID-4 0518 TREDYFFRIN MID-5 0519 TREDYFFRIN MID-5 0519 TREDYFFRIN MID-5 0510 TREDYFRIN MID-6 0520 TREDYFFRIN MID-7 0530 TREDYFFRIN MID-7 0530 TREDYFFRIN MID-7 0530 TREDYFFRIN MID-7 0540 TREDYFFRIN MID-7 0550 TREDYFFRIN MID-7 0560 TREDYFFRIN MID-1 0570 TREDYFFRIN MID-1 0581 TREDYFFRIN MID-1 0582 TREDYFFRIN MID-5 0592 TREDYFFRIN MID-5 0593 TREDYFFRIN MID-5 0500 TREDYFFRIN MID-6 0600 TREDYFFRIN MID-7 0600 TREDYFFRIN MEST-2 0604 TREDYFFRIN MEST-2 0604 TREDYFRIN MEST-3 0604 TREDYFRIN MEST-4 0605 TREDYFRIN MEST-4 0605 TREDYFRIN MEST-5 0605 TREDYFRIN MEST-4 0606 TREDYFRIN MEST-4 0606 TREDYFRIN MEST-4 0606 TREDYFRIN MEST-4 0606 TREDYFRIN MEST-4 0607 TREDYFRIN MEST-4 0607 TREDYFRIN MEST-4 0608 TRED	0540 SADSBURY SOUTH	GOVERNOR
0555 SCHUYLKILL 2         GOVERNOR           0556 SCHUYLKILL 3         GOVERNOR           0558 SCHUYLKILL 4         GOVERNOR           0558 SCHUYLKILL 4         GOVERNOR           0565 SPRING CITY 2         GOVERNOR           0570 SPRING CITY 3         GOVERNOR           0575 SPRING CITY 4         GOVERNOR           0580 THORNBURY 1         GOVERNOR           0581 THORNBURY 2         GOVERNOR           0581 TREDYFFRIN EAST-1         GOVERNOR           0595 TREDYFFRIN EAST-3         GOVERNOR           0600 TREDYFFRIN EAST-3         GOVERNOR           0601 TREDYFFRIN EAST-4         GOVERNOR           0602 TREDYFFRIN EAST-5         GOVERNOR           0614 TREDYFFRIN MID-1         GOVERNOR           0614 TREDYFFRIN MID-2         GOVERNOR           0615 TREDYFFRIN MID-3         GOVERNOR           0616 TREDYFFRIN MID-3         GOVERNOR           0617 TREDYFFRIN MID-4         GOVERNOR           0618 TREDYFFRIN MID-5         GOVERNOR           0619 TREDYFFRIN MID-6         GOVERNOR           0620 TREDYFFRIN MID-7         GOVERNOR           0630 TREDYFFRIN WEST-1         GOVERNOR           0631 TREDYFFRIN WEST-3         GOVERNOR           0640 TREDYFFRIN WEST-3	0545 WEST SADSBURY	GOVERNOR
0558 SCHUYLKILL 3	0550 SCHUYLKILL 1	GOVERNOR
0558 SCHUYLKILL 4         GOVERNOR           0560 SPRING CITY 1         GOVERNOR           0560 SPRING CITY 2         GOVERNOR           0575 SPRING CITY 3         GOVERNOR           0575 SPRING CITY 4         GOVERNOR           0580 THORNBURY 1         GOVERNOR           0581 THORNBURY 2         GOVERNOR           0581 TREDYFERIN EAST-1         GOVERNOR           0595 TREDYFERIN EAST-3         GOVERNOR           0595 TREDYFERIN EAST-3         GOVERNOR           0600 TREDYFERIN EAST-4         GOVERNOR           0601 TREDYFERIN EAST-5         GOVERNOR           0601 TREDYFERIN MID-1         GOVERNOR           0614 TREDYFERIN MID-2         GOVERNOR           0615 TREDYFERIN MID-3         GOVERNOR           0616 TREDYFERIN MID-3         GOVERNOR           0617 TREDYFERIN MID-4         GOVERNOR           0618 TREDYFERIN MID-5         GOVERNOR           0619 TREDYFERIN MID-6         GOVERNOR           0620 TREDYFERIN MEST-1         GOVERNOR           0630 TREDYFERIN WEST-2         GOVERNOR           0631 TREDYFRIN WEST-3         GOVERNOR           0632 TREDYFERIN WEST-3         GOVERNOR           0631 TREDYFRIN WEST-3         GOVERNOR           0643 TREDYFRIN WEST-3 <td>0555 SCHUYLKILL 2</td> <td>GOVERNOR</td>	0555 SCHUYLKILL 2	GOVERNOR
0565 SPRING CITY 1 0505 SPRING CITY 2 0570 SPRING CITY 3 0575 SPRING CITY 3 0575 SPRING CITY 4 0580 THORNBURY 1 0580 THORNBURY 1 0581 THORNBURY 2 0580 THORNBURY 2 0590 TREDVFFRIN EAST-1 0590 TREDVFFRIN EAST-2 0595 TREDVFFRIN EAST-3 0590 TREDVFFRIN EAST-3 0590 TREDVFFRIN EAST-4 0590 TREDVFFRIN EAST-4 0600 TREDVFRIN EAST-5 0604 TREDVFRIN EAST-5 0604 TREDVFRIN EAST-6 0615 TREDVFRIN EAST-6 0615 TREDVFRIN EAST-7 0614 TREDVFRIN EAST-8 0615 TREDVFRIN EAST-8 0615 TREDVFRIN EAST-9 0616 TREDVFRIN EAST-9 0617 TREDVFRIN EAST-9 0618 TREDVFRIN MID-1 0619 TREDVFRIN MID-1 0619 TREDVFRIN MID-2 0619 TREDVFRIN MID-3 0619 TREDVFRIN MID-3 0619 TREDVFRIN MID-4 0619 TREDVFRIN MID-5 0619 TREDVFRIN MID-5 0619 TREDVFRIN MID-7 0620 TREDVFRIN MID-7 0630 TREDVFRIN WEST-1 0630 TREDVFRIN WEST-1 0630 TREDVFRIN WEST-1 0631 TREDVFRIN WEST-2 0640 TREDVFRIN WEST-3 0640 TREDVFRIN WEST-3 0640 TREDVFRIN WEST-3 0651 WCHLAN 1 0652 UWCHLAN 1 0654 UWCHLAN 2 0654 UWCHLAN 3 0605 UWCHLAN 4 0605 UWCHLAN 4 0605 UWCHLAN 6 0659 UWCHLAN 8 0606 UWCHLAN 9 0606 UWCHLAN 9 0606 UWCHLAN 9 0606 UWCHLAN 1 0606 UWCHLAN 9 0606 UWCHLAN 1 0606 UWCHLAN 3 0606 UWCHLAN 1 0606 UWCHLAN 1 0606 UWCHLAN 1 0606 UWCHLAN 3 0606 UWCHLAN 1 0606 UWCHLAN 1 0606 UWCHLAN 1 0606 UWCHLAN 1 0606 UWCHLAN 3 0606 UWCHLAN 1 0606 UWCHLAN 1 0606 UWCHLAN 1 0606 UWCHLAN 3 0606 UWCHLAN 1 0606 UWCHLAN 3 0606 UW	0556 SCHUYLKILL 3	GOVERNOR
0595 SPRING CITY 2 0590 SPRING CITY 3 0570 SPRING CITY 4 0590 THORNBURY 1 0580 THORNBURY 2 0585 TREDYFRIN EAST-1 0590 TREDYFRIN EAST-2 0590 TREDYFRIN EAST-3 0600 TREDYFRIN EAST-4 0600 TREDYFRIN EAST-5 0600 TREDYFRIN EAST-5 0600 TREDYFRIN EAST-5 0600 TREDYFRIN EAST-5 0601 TREDYFRIN MID-1 0602 TREDYFRIN MID-1 0614 TREDYFRIN MID-2 0615 TREDYFRIN MID-3 0616 TREDYFRIN MID-3 0617 TREDYFRIN MID-3 0618 TREDYFRIN MID-5 0618 TREDYFRIN MID-5 0619 TREDYFRIN MID-6 0620 TREDYFRIN MID-6 0630 TREDYFRIN MID-6 0630 TREDYFRIN MID-7 0630 TREDYFRIN MID-7 0630 TREDYFRIN WEST-1 0630 TREDYFRIN WEST-1 0630 TREDYFRIN WEST-2 0640 TREDYFRIN WEST-2 0641 TREDYFRIN WEST-3 0645 TREDYFRIN WEST-4 0645 TREDYFRIN WEST-4 0647 TREDYFRIN WEST-5 0600 WCRNOR 0651 UWCHLAN 1 0652 UWCHLAN 3 0600 WCRNOR 0653 UWCHLAN 3 0600 WCRNOR 0656 UWCHLAN 4 0600 WCRNOR 0659 UWCHLAN 5 0600 WCRNOR 0661 UWCHLAN 9 0665 UWCHLAN 9 0660 UWCHLAN 1 0600 WCRNOR 0661 UWCHLAN 1 0600 WCRNOR 0661 UWCHLAN 1 0600 WCRNOR 0661 UWCHLAN 3 0600 WCRNOR 0662 UWCHLAN 3 0600 WCRNOR 0663 UWCHLAN 1 0600 WCRNOR 0663 UWCHLAN 3 0600 WCRNOR 0660 UWCHLAN 1 0600 WCRNOR 0660 UWCHLAN 3 0600 WCRNOR 0672 VALLEY N-1 060	0558 SCHUYLKILL 4	GOVERNOR
0575 SPRING CITY 3 0580 THORNSURY 1 0580 THORNSURY 2 0580 THORNSURY 2 0590 TREDYFERIN EAST-1 0590 TREDYFERIN EAST-3 0590 TREDYFERIN EAST-3 0590 TREDYFERIN EAST-4 0590 TREDYFERIN EAST-4 0600 TREDYFERIN EAST-5 0600 TREDYFERIN EAST-5 0600 TREDYFERIN EAST-5 0600 TREDYFERIN EAST-6 0600 TREDYFERIN EAST-7 0600 TREDYFERIN EAST-8 0600 TREDYFERIN EAST-9 0600 TREDYFERIN MID-1 0600 TREDYFERIN MID-1 0614 TREDYFERIN MID-1 0615 TREDYFERIN MID-2 0616 TREDYFERIN MID-3 0600 TREDYFERIN MID-3 0600 TREDYFERIN MID-4 0619 TREDYFERIN MID-5 0619 TREDYFERIN MID-6 0620 TREDYFERIN WED-6 0620 TREDYFERIN WEST-1 0604 TREDYFERIN WEST-1 0604 TREDYFERIN WEST-2 0604 TREDYFERIN WEST-2 0604 TREDYFERIN WEST-3 0604 TREDYFERIN WEST-4 0645 TREDYFERIN WEST-5 0604 TREDYFERIN WEST-5 0605 UWCHLAN 1 0605 UWCHLAN 3 0605 UWCHLAN 3 0605 UWCHLAN 3 0605 UWCHLAN 4 0605 UWCHLAN 5 0605 UWCHLAN 6 0605 UWCHLAN 8 0606 UWCHLAN 8 0606 UWCHLAN 9 0606 UWCHLAN 1 0606 UWCHLAN 1 0606 UWCHLAN 1 0606 UWCHLAN 1 0606 UWCHLAN 3 0606 UWCHLAN 1 060	0560 SPRING CITY 1	GOVERNOR
0575 SPRING CITY 4 0580 THORNBURY 1 0581 THORNBURY 2 0581 THORNBURY 2 0581 TREDYFFRIN EAST-1 0590 TREDYFFRIN EAST-3 0590 TREDYFFRIN EAST-3 0590 TREDYFFRIN EAST-3 0590 TREDYFFRIN EAST-3 0600 TREDYFFRIN EAST-3 0600 TREDYFRIN EAST-5 0601 TREDYFRIN EAST-5 0601 TREDYFRIN EAST-5 0601 TREDYFRIN EAST-5 0602 TREDYFRIN EAST-6 0614 TREDYFRIN MID-1 0615 TREDYFRIN MID-2 0616 TREDYFRIN MID-2 0616 TREDYFRIN MID-3 0617 TREDYFRIN MID-3 0617 TREDYFRIN MID-3 0618 TREDYFRIN MID-5 0618 TREDYFRIN MID-5 0618 TREDYFRIN MID-5 0619 TREDYFRIN MID-6 0620 TREDYFRIN MID-7 0630 TREDYFRIN WEST-1 0630 TREDYFRIN WEST-1 0640 TREDYFRIN WEST-2 0640 TREDYFRIN WEST-3 0641 TREDYFRIN WEST-3 0645 TREDYFRIN WEST-4 0652 UWCHLAN 1 0652 UWCHLAN 2 0654 UWCHLAN 3 0654 UWCHLAN 3 0656 UWCHLAN 4 0656 UWCHLAN 5 0656 UWCHLAN 6 0659 UWCHLAN 7 0660 UWCHLAN 9 0665 UPPER UWCHLAN 1 0660 UWCHLAN 9 0660 UWCHLAN 1 0660 UWCHLAN 1 0660 UWCHLAN 1 0660 UWCHLAN 3 060 UWCHLAN 3 060 UWCHLAN 1 0660 UWCHLAN 3 060 UWCHLAN 3 060 UWCHLAN 1 0660 UWCHLAN 3 060 UWCHLAN	0565 SPRING CITY 2	GOVERNOR
0580 THORNBURY 1 GOVERNOR 0581 THORNBURY 2 GOVERNOR 0585 TREDYFFRIN EAST-1 GOVERNOR 0590 TREDYFFRIN EAST-3 GOVERNOR 0590 TREDYFFRIN EAST-4 GOVERNOR 0600 TREDYFFRIN EAST-4 GOVERNOR 0600 TREDYFFRIN EAST-5 GOVERNOR 0601 TREDYFFRIN EAST-5 GOVERNOR 0601 TREDYFFRIN EAST-5 GOVERNOR 0614 TREDYFFRIN MID-1 GOVERNOR 0615 TREDYFFRIN MID-2 GOVERNOR 0616 TREDYFFRIN MID-3 GOVERNOR 0617 TREDYFFRIN MID-4 GOVERNOR 0618 TREDYFFRIN MID-5 GOVERNOR 0619 TREDYFFRIN MID-5 GOVERNOR 0619 TREDYFFRIN MID-7 GOVERNOR 0619 TREDYFFRIN WID-7 GOVERNOR 0630 TREDYFFRIN WEST-1 GOVERNOR 0630 TREDYFFRIN WEST-2 GOVERNOR 0631 TREDYFFRIN WEST-2 GOVERNOR 0640 TREDYFFRIN WEST-3 GOVERNOR 0647 TREDYFFRIN WEST-4 GOVERNOR 0651 WCHAN 1 GOVERNOR 0653 UWCHLAN 1 GOVERNOR 0655 UWCHLAN 2 GOVERNOR 0656 UWCHLAN 3 GOVERNOR 0656 UWCHLAN 4 GOVERNOR 0659 UWCHLAN 5 GOVERNOR 0660 UWCHLAN 6 GOVERNOR 0660 UWCHLAN 9 GOVERNOR 0660 UWCHLAN 9 GOVERNOR 0660 UWCHLAN 9 GOVERNOR 0660 UWCHLAN 1 GOVERNOR 0660 UWCHLAN 1 GOVERNOR 0660 UWCHLAN 9 GOVERNOR 0660 UWCHLAN 9 GOVERNOR 0660 UWCHLAN 1 GOVERNOR 0660 UWCHLAN 1 GOVERNOR 0660 UWCHLAN 9 GOVERNOR 0660 UWCHLAN 1 GOVERNOR 0660 UWCHLAN 1 GOVERNOR 0660 UWCHLAN 1 GOVERNOR 0660 UWCHLAN 2 GOVERNOR 0660 UWCHLAN 3 GOVERNOR 0660 UWCHLAN 9 GOVERNOR 0660 UWCHLAN 9 GOVERNOR 0660 UWCHLAN 9 GOVERNOR 0660 UWCHLAN 1 GOVERNOR 0660 UWCHLAN 1 GOVERNOR 0660 UWCHLAN 2 GOVERNOR 0660 UWCHLAN 3 GOVERNOR 0660 UWCHLAN 1 GOVERNOR 0660 UWCHLAN 3 GOVERNOR 0660 UWCHLAN 1 GOVERNOR 0660 UWCHLAN 2 GOVERNOR 0660 UWCHLAN 3 GOVERNOR 0660 UWCHLAN 3 GOVERNOR 0660 UWCHLAN 3 GOVERNOR 0660 UWCHLAN 4 GOVERNOR 0660 UWCHLAN 5 GOVERNOR 0660 UWCHLAN 6 GOVERNOR 0670 WARWICK EAST GOVERNOR 0710 WEST GROVE 1 GOVERNOR 0710 WEST GROVE 1 GOVERNOR	0570 SPRING CITY 3	GOVERNOR
0581 THORNBURY 2         GOVERNOR           0580 TREDYFFRIN EAST-1         GOVERNOR           0590 TREDYFFRIN EAST-2         GOVERNOR           0595 TREDYFFRIN EAST-3         GOVERNOR           0600 TREDYFFRIN EAST-5         GOVERNOR           0605 TREDYFFRIN EAST-5         GOVERNOR           0614 TREDYFFRIN MID-1         GOVERNOR           0615 TREDYFFRIN MID-2         GOVERNOR           0616 TREDYFFRIN MID-3         GOVERNOR           0617 TREDYFFRIN MID-4         GOVERNOR           0618 TREDYFFRIN MID-5         GOVERNOR           0619 TREDYFFRIN MID-7         GOVERNOR           0620 TREDYFFRIN MID-7         GOVERNOR           0630 TREDYFFRIN WEST-1         GOVERNOR           0633 TREDYFFRIN WEST-2         GOVERNOR           0640 TREDYFFRIN WEST-3         GOVERNOR           0645 TREDYFFRIN WEST-3         GOVERNOR           0640 TREDYFFRIN WEST-3         GOVERNOR           0640 TREDYFRIN WEST-3         GOVERNOR           0641 TREDYFRIN WEST-3         GOVERNOR           0652 UWCHLAN 2         GOVERNOR           0653 UWCHLAN 3         GOVERNOR           0654 UWCHLAN 2         GOVERNOR           0655 UWCHLAN 3         GOVERNOR           0659 UWCHLAN 4 <t< td=""><td>0575 SPRING CITY 4</td><td>GOVERNOR</td></t<>	0575 SPRING CITY 4	GOVERNOR
0585 TREDYFFRIN EAST-1         GOVERNOR           0595 TREDYFFRIN EAST-2         GOVERNOR           0595 TREDYFFRIN EAST-3         GOVERNOR           0600 TREDYFFRIN EAST-4         GOVERNOR           0614 TREDYFFRIN EAST-5         GOVERNOR           0614 TREDYFFRIN MID-1         GOVERNOR           0615 TREDYFFRIN MID-2         GOVERNOR           0616 TREDYFFRIN MID-3         GOVERNOR           0617 TREDYFFRIN MID-4         GOVERNOR           0618 TREDYFFRIN MID-5         GOVERNOR           0619 TREDYFFRIN MID-7         GOVERNOR           0620 TREDYFFRIN MID-7         GOVERNOR           0630 TREDYFFRIN WEST-1         GOVERNOR           0635 TREDYFFRIN WEST-2         GOVERNOR           0640 TREDYFFRIN WEST-3         GOVERNOR           0641 TREDYFFRIN WEST-3         GOVERNOR           0642 TREDYFFRIN WEST-4         GOVERNOR           0643 TREDYFFRIN WEST-5         GOVERNOR           0653 UWCHLAN 1         GOVERNOR           0654 UWCHLAN 2         GOVERNOR           0655 UWCHLAN 3         GOVERNOR           0656 UWCHLAN 4         GOVERNOR           0659 UWCHLAN 5         GOVERNOR           0650 UWCHLAN 8         GOVERNOR           0660 UWCHLAN 9         GOVERN	0580 THORNBURY 1	GOVERNOR
0590 TREDYFFRIN EAST-2         GOVERNOR           0595 TREDYFFRIN EAST-3         GOVERNOR           0600 TREDYFFRIN EAST-4         GOVERNOR           0605 TREDYFFRIN BEAST-5         GOVERNOR           0614 TREDYFFRIN MID-1         GOVERNOR           0615 TREDYFFRIN MID-2         GOVERNOR           0616 TREDYFFRIN MID-3         GOVERNOR           0617 TREDYFFRIN MID-4         GOVERNOR           0618 TREDYFFRIN MID-5         GOVERNOR           0619 TREDYFFRIN MID-6         GOVERNOR           0620 TREDYFFRIN MID-7         GOVERNOR           0630 TREDYFFRIN WEST-1         GOVERNOR           0631 TREDYFFRIN WEST-2         GOVERNOR           0645 TREDYFFRIN WEST-3         GOVERNOR           0645 TREDYFFRIN WEST-3         GOVERNOR           0647 TREDYFFRIN WEST-5         GOVERNOR           0647 TREDYFFRIN WEST-5         GOVERNOR           0654 UWCHLAN 1         GOVERNOR           0655 UWCHLAN 3         GOVERNOR           0655 UWCHLAN 4         GOVERNOR           0659 UWCHLAN 5         GOVERNOR           0659 UWCHLAN 6         GOVERNOR           0650 UWCHLAN 8         GOVERNOR           0661 UWCHLAN 9         GOVERNOR           0662 UPPER UWCHLAN 1         GOVERNO	0581 THORNBURY 2	GOVERNOR
0590 TREDYFFRIN EAST-2         GOVERNOR           0595 TREDYFFRIN EAST-3         GOVERNOR           0600 TREDYFFRIN EAST-4         GOVERNOR           0605 TREDYFFRIN BEAST-5         GOVERNOR           0614 TREDYFFRIN MID-1         GOVERNOR           0615 TREDYFFRIN MID-2         GOVERNOR           0616 TREDYFFRIN MID-3         GOVERNOR           0617 TREDYFFRIN MID-4         GOVERNOR           0618 TREDYFFRIN MID-5         GOVERNOR           0619 TREDYFFRIN MID-6         GOVERNOR           0620 TREDYFFRIN MID-7         GOVERNOR           0630 TREDYFFRIN WEST-1         GOVERNOR           0631 TREDYFFRIN WEST-2         GOVERNOR           0645 TREDYFFRIN WEST-3         GOVERNOR           0645 TREDYFFRIN WEST-3         GOVERNOR           0647 TREDYFFRIN WEST-5         GOVERNOR           0647 TREDYFFRIN WEST-5         GOVERNOR           0654 UWCHLAN 1         GOVERNOR           0655 UWCHLAN 3         GOVERNOR           0655 UWCHLAN 4         GOVERNOR           0659 UWCHLAN 5         GOVERNOR           0659 UWCHLAN 6         GOVERNOR           0650 UWCHLAN 8         GOVERNOR           0661 UWCHLAN 9         GOVERNOR           0662 UPPER UWCHLAN 1         GOVERNO		
0595 TREDYFFRIN EAST-3         GOVERNOR           0600 TREDYFFRIN EAST-4         GOVERNOR           0605 TREDYFFRIN EAST-5         GOVERNOR           0614 TREDYFFRIN MID-1         GOVERNOR           0615 TREDYFFRIN MID-2         GOVERNOR           0616 TREDYFFRIN MID-3         GOVERNOR           0617 TREDYFFRIN MID-4         GOVERNOR           0618 TREDYFFRIN MID-5         GOVERNOR           0619 TREDYFFRIN MID-7         GOVERNOR           0620 TREDYFFRIN MID-7         GOVERNOR           0630 TREDYFFRIN WEST-1         GOVERNOR           0635 TREDYFFRIN WEST-2         GOVERNOR           0640 TREDYFFRIN WEST-3         GOVERNOR           0647 TREDYFFRIN WEST-4         GOVERNOR           0647 TREDYFFRIN WEST-5         GOVERNOR           0653 UWCHLAN 1         GOVERNOR           0654 UWCHLAN 2         GOVERNOR           0655 UWCHLAN 3         GOVERNOR           0655 UWCHLAN 4         GOVERNOR           0658 UWCHLAN 5         GOVERNOR           0658 UWCHLAN 6         GOVERNOR           0659 UWCHLAN 8         GOVERNOR           0661 UWCHLAN 9         GOVERNOR           0661 UWCHLAN 1         GOVERNOR           0662 UPPER UWCHLAN 1         GOVERNOR		
0600 TREDYFFRIN EAST-4 0605 TREDYFFRIN EAST-5 0604 TREDYFFRIN MID-1 0614 TREDYFFRIN MID-2 0615 TREDYFFRIN MID-2 0616 TREDYFFRIN MID-3 0617 TREDYFFRIN MID-3 0617 TREDYFFRIN MID-3 0618 TREDYFFRIN MID-5 0618 TREDYFFRIN MID-5 0619 TREDYFFRIN MID-5 0619 TREDYFFRIN MID-5 0619 TREDYFFRIN MID-6 0619 TREDYFFRIN MID-7 0630 TREDYFFRIN MID-7 0630 TREDYFFRIN WEST-1 0630 TREDYFFRIN WEST-2 0604 TREDYFFRIN WEST-2 0604 TREDYFFRIN WEST-3 0605 UWCHNOR 0635 UWCHLAN 1 0656 UWCHLAN 2 0656 UWCHLAN 3 0605 UWCHLAN 3 0605 UWCHLAN 4 0605 UWCHLAN 5 0605 UWCHLAN 6 0605 UWCHLAN 7 0606 UWCHLAN 8 0609 UWCHLAN 8 0609 UWCHLAN 9 0605 UWCHLAN 1 0606 UWCHLAN 1 0606 UWCHLAN 1 0606 UWCHLAN 2 0607 UWCHLAN 3 0608 UWCHLAN 1 0609 UWCHLAN 3 0600 UWCHLAN 1 0609 UWCHLON 1 0609 UWCHLON 1 0609 UWCHNOR 0610 UWCHLON 1 0609 UWCHLON 1 0609 UWCHNOR 0610 UWCHNO		
0605 TREDYFRIN EAST-5 0614 TREDYFRIN MID-1 0605 TREDYFRIN MID-2 0616 TREDYFRIN MID-3 0616 TREDYFRIN MID-3 0617 TREDYFRIN MID-3 0617 TREDYFRIN MID-4 0618 TREDYFRIN MID-5 0618 TREDYFRIN MID-5 0618 TREDYFRIN MID-6 0619 TREDYFRIN MID-6 0620 TREDYFRIN MID-7 0602 TREDYFRIN MID-7 0630 TREDYFRIN WEST-1 06030 TREDYFRIN WEST-2 0640 TREDYFRIN WEST-3 0645 TREDYFRIN WEST-3 0645 TREDYFRIN WEST-4 0647 TREDYFRIN WEST-5 0654 UWCHLAN 1 0654 UWCHLAN 2 0655 UWCHLAN 3 0656 UWCHLAN 4 0657 UWCHLAN 5 0658 UWCHLAN 6 0659 UWCHLAN 7 0660 UWCHLAN 8 0661 UWCHLAN 9 0665 UPPER UWCHLAN 1 0666 UPPER UWCHLAN 1 0666 UPPER UWCHLAN 1 0666 UPPER UWCHLAN 3 0670 VERNOR 0770 WEST VINCENT 1 060 VERNOR 0770 WEST GROVE 2 060 VERNOR 0710 WEST GROVE 2 060 VERNOR 0710 WEST GROVE 2 060 VERNOR		
0614 TREDYFFRIN MID-1 0615 TREDYFFRIN MID-2 0616 TREDYFFRIN MID-2 0616 TREDYFFRIN MID-3 0617 TREDYFFRIN MID-4 0618 TREDYFFRIN MID-5 0618 TREDYFFRIN MID-5 0619 TREDYFFRIN MID-5 0619 TREDYFFRIN MID-6 0620 TREDYFFRIN MID-7 0630 TREDYFFRIN WEST-1 0630 TREDYFFRIN WEST-2 0640 TREDYFFRIN WEST-2 0640 TREDYFFRIN WEST-3 0647 TREDYFFRIN WEST-3 0647 TREDYFFRIN WEST-4 0647 TREDYFFRIN WEST-5 0653 UWCHLAN 1 0655 UWCHLAN 2 0655 UWCHLAN 3 0606 UWCHLAN 3 0656 UWCHLAN 6 0659 UWCHLAN 6 0659 UWCHLAN 7 0660 UWCHLAN 9 0660 UWCHLAN 1 0600 UWCHAN 1 0600 UWCHLAN 1 0		
0615 TREDYFFRIN MID - 2         GOVERNOR           0616 TREDYFFRIN MID-3         GOVERNOR           0617 TREDYFFRIN MID-4         GOVERNOR           0618 TREDYFFRIN MID-5         GOVERNOR           0619 TREDYFFRIN MID-6         GOVERNOR           0620 TREDYFFRIN MID-7         GOVERNOR           0630 TREDYFFRIN WEST-1         GOVERNOR           0635 TREDYFFRIN WEST-2         GOVERNOR           0640 TREDYFFRIN WEST-3         GOVERNOR           0645 TREDYFFRIN WEST-4         GOVERNOR           0647 TREDYFFRIN WEST-5         GOVERNOR           0654 UWCHLAN 1         GOVERNOR           0654 UWCHLAN 2         GOVERNOR           0655 UWCHLAN 3         GOVERNOR           0656 UWCHLAN 4         GOVERNOR           0657 UWCHLAN 5         GOVERNOR           0658 UWCHLAN 6         GOVERNOR           0658 UWCHLAN 8         GOVERNOR           0661 UWCHLAN 9         GOVERNOR           0661 UWCHLAN 9         GOVERNOR           0662 UPPER UWCHLAN 1         GOVERNOR           0663 UPPER UWCHLAN 1         GOVERNOR           0663 UPPER UWCHLAN 3         GOVERNOR           0660 UPPER UWCHLAN 3         GOVERNOR           0660 UPPER UWCHLAN 3         GOVERNOR      <		
0616 TREDYFFRIN MID-3         GOVERNOR           0617 TREDYFFRIN MID-4         GOVERNOR           0618 TREDYFFRIN MID-5         GOVERNOR           0619 TREDYFFRIN MID-7         GOVERNOR           0620 TREDYFFRIN MID-7         GOVERNOR           0635 TREDYFFRIN WEST-1         GOVERNOR           0635 TREDYFFRIN WEST-2         GOVERNOR           0640 TREDYFFRIN WEST-3         GOVERNOR           0641 TREDYFFRIN WEST-4         GOVERNOR           0642 TREDYFFRIN WEST-5         GOVERNOR           0643 TREDYFRIN WEST-5         GOVERNOR           0644 TREDYFRIN WEST-6         GOVERNOR           0652 UWCHLAN 1         GOVERNOR           0653 UWCHLAN 2         GOVERNOR           0654 UWCHLAN 3         GOVERNOR           0655 UWCHLAN 4         GOVERNOR           0657 UWCHLAN 5         GOVERNOR           0658 UWCHLAN 6         GOVERNOR           0659 UWCHLAN 7         GOVERNOR           0660 UWCHLAN 8         GOVERNOR           0661 UWCHLAN 9         GOVERNOR           0662 UPPER UWCHLAN 1         GOVERNOR           0663 UPPER UWCHLAN 3         GOVERNOR           0670 VALLEY N-1         GOVERNOR           0672 VALLEY N-3         GOVERNOR		
0617 TREDYFFRIN MID-4 0618 TREDYFFRIN MID-5 0619 TREDYFFRIN MID-6 0620 TREDYFFRIN MID-7 0630 TREDYFFRIN MID-7 0630 TREDYFFRIN MEST-1 0630 TREDYFFRIN WEST-1 0635 TREDYFFRIN WEST-2 0640 TREDYFFRIN WEST-3 0640 TREDYFFRIN WEST-3 0645 TREDYFFRIN WEST-4 0647 TREDYFFRIN WEST-4 0652 UNCHLAN 1 0653 UNCHLAN 1 0654 UNCHLAN 2 0655 UNCHLAN 3 0656 UNCHLAN 4 0657 UNCHLAN 5 0658 UNCHLAN 6 0659 UNCHLAN 7 0659 UNCHLAN 8 0660 UNCHLAN 8 0661 UNCHLAN 9 0661 UNCHLAN 1 0666 UPPER UNCHLAN 1 0666 UPPER UNCHLAN 1 0666 UPPER UNCHLAN 3 0672 VALLEY N-1 0667 VALLEY N-1 0680 EAST VINCENT 1 0690 WESTIOWN 1 0690 WARNOR 0690 WESTIOWN 1 0690 WARNOR 0690 WESTIOWN 1		
0618 TREDYFFRIN MID-5         GOVERNOR           0619 TREDYFFRIN MID-6         GOVERNOR           0620 TREDYFFRIN MID-7         GOVERNOR           0630 TREDYFFRIN WEST-1         GOVERNOR           0635 TREDYFFRIN WEST-2         GOVERNOR           0640 TREDYFFRIN WEST-3         GOVERNOR           0645 TREDYFFRIN WEST-4         GOVERNOR           0647 TREDYFFRIN WEST-5         GOVERNOR           0653 UWCHLAN 1         GOVERNOR           0654 UWCHLAN 2         GOVERNOR           0655 UWCHLAN 3         GOVERNOR           0656 UWCHLAN 4         GOVERNOR           0658 UWCHLAN 5         GOVERNOR           0658 UWCHLAN 6         GOVERNOR           0659 UWCHLAN 7         GOVERNOR           0660 UWCHLAN 8         GOVERNOR           0661 UWCHLAN 9         GOVERNOR           0662 UPPER UWCHLAN 1         GOVERNOR           0663 UPPER UWCHLAN 2         GOVERNOR           0664 UPPER UWCHLAN 3         GOVERNOR           0665 UPPER UWCHLAN 3         GOVERNOR           0666 UPPER UWCHLAN 3         GOVERNOR           0667 VALLEY N-1         GOVERNOR           0670 VALLEY N-3         GOVERNOR           0681 EAST VINCENT 1         GOVERNOR		
0619 TREDYFFRIN MID-6         GOVERNOR           0620 TREDYFFRIN MID-7         GOVERNOR           0630 TREDYFFRIN WEST-1         GOVERNOR           0635 TREDYFFRIN WEST-2         GOVERNOR           0640 TREDYFFRIN WEST-3         GOVERNOR           0645 TREDYFFRIN WEST-4         GOVERNOR           0653 UWCHLAN 1         GOVERNOR           0654 UWCHLAN 2         GOVERNOR           0655 UWCHLAN 3         GOVERNOR           0656 UWCHLAN 4         GOVERNOR           0657 UWCHLAN 5         GOVERNOR           0658 UWCHLAN 6         GOVERNOR           0659 UWCHLAN 7         GOVERNOR           0660 UWCHLAN 8         GOVERNOR           0661 UWCHLAN 9         GOVERNOR           0665 UPPER UWCHLAN 1         GOVERNOR           0665 UPPER UWCHLAN 2         GOVERNOR           0666 UPPER UWCHLAN 3         GOVERNOR           0667 UPPER UWCHLAN 3         GOVERNOR           0667 UPPER UWCHLAN 3         GOVERNOR           0667 UPPER UWCHLAN 3         GOVERNOR           0668 LEAST VINCENT 1         GOVERNOR           0681 EAST VINCENT 2         GOVERNOR           0682 EAST VINCENT 3         GOVERNOR           0683 EAST VINCENT 4         GOVERNOR		
0620 TREDYFFRIN MID-7         GOVERNOR           0630 TREDYFFRIN WEST-1         GOVERNOR           0640 TREDYFFRIN WEST-2         GOVERNOR           0640 TREDYFFRIN WEST-3         GOVERNOR           0645 TREDYFFRIN WEST-4         GOVERNOR           0645 TREDYFFRIN WEST-5         GOVERNOR           0653 UWCHLAN 1         GOVERNOR           0654 UWCHLAN 2         GOVERNOR           0655 UWCHLAN 3         GOVERNOR           0656 UWCHLAN 4         GOVERNOR           0657 UWCHLAN 5         GOVERNOR           0658 UWCHLAN 6         GOVERNOR           0659 UWCHLAN 7         GOVERNOR           0660 UWCHLAN 8         GOVERNOR           0661 UWCHLAN 9         GOVERNOR           0665 UPPER UWCHLAN 1         GOVERNOR           0666 UPPER UWCHLAN 2         GOVERNOR           0666 UPPER UWCHLAN 3         GOVERNOR           0667 UPPER UWCHLAN 3         GOVERNOR           0667 VALLEY N-1         GOVERNOR           0670 VALLEY N-1         GOVERNOR           0681 EAST VINCENT 1         GOVERNOR           0681 EAST VINCENT 3         GOVERNOR           0682 EAST VINCENT 4         GOVERNOR           0693 WEST VINCENT 2         GOVERNOR           0693		
0630 TREDYFFRIN WEST-1         GOVERNOR           0635 TREDYFFRIN WEST-2         GOVERNOR           0640 TREDYFFRIN WEST-3         GOVERNOR           0645 TREDYFFRIN WEST-4         GOVERNOR           0647 TREDYFFRIN WEST-5         GOVERNOR           0653 UWCHLAN 1         GOVERNOR           0654 UWCHLAN 2         GOVERNOR           0655 UWCHLAN 3         GOVERNOR           0656 UWCHLAN 4         GOVERNOR           0657 UWCHLAN 5         GOVERNOR           0658 UWCHLAN 6         GOVERNOR           0659 UWCHLAN 7         GOVERNOR           0661 UWCHLAN 8         GOVERNOR           0661 UWCHLAN 9         GOVERNOR           0665 UPPER UWCHLAN 1         GOVERNOR           0666 UPPER UWCHLAN 2         GOVERNOR           0667 UPPER UWCHLAN 3         GOVERNOR           0667 UPPER UWCHLAN 3         GOVERNOR           0667 UPPER UWCHLAN 3         GOVERNOR           0670 VALLEY N-1         GOVERNOR           0670 VALLEY N-3         GOVERNOR           0681 EAST VINCENT 1         GOVERNOR           0682 EAST VINCENT 3         GOVERNOR           0683 EAST VINCENT 4         GOVERNOR           0693 WEST VINCENT 1         GOVERNOR           0693 W		
0635 TREDYFFRIN WEST-2         GOVERNOR           0640 TREDYFFRIN WEST-3         GOVERNOR           0645 TREDYFFRIN WEST-4         GOVERNOR           0647 TREDYFFRIN WEST-5         GOVERNOR           0653 UWCHLAN 1         GOVERNOR           0654 UWCHLAN 2         GOVERNOR           0655 UWCHLAN 3         GOVERNOR           0656 UWCHLAN 4         GOVERNOR           0657 UWCHLAN 5         GOVERNOR           0658 UWCHLAN 6         GOVERNOR           0659 UWCHLAN 7         GOVERNOR           0660 UWCHLAN 8         GOVERNOR           0661 UWCHLAN 9         GOVERNOR           0662 UPPER UWCHLAN 1         GOVERNOR           0663 UPPER UWCHLAN 2         GOVERNOR           0667 UPPER UWCHLAN 3         GOVERNOR           0667 UPPER UWCHLAN 3         GOVERNOR           0667 UPPER UWCHLAN 3         GOVERNOR           0670 VALLEY N-1         GOVERNOR           0680 EAST VINCENT 1         GOVERNOR           0681 EAST VINCENT 2         GOVERNOR           0682 EAST VINCENT 3         GOVERNOR           0683 EAST VINCENT 1         GOVERNOR           0693 WEST VINCENT 2         GOVERNOR           0690 WEST VINCENT 2         GOVERNOR           0695		
0640 TREDYFFRIN WEST-4         GOVERNOR           0645 TREDYFFRIN WEST-4         GOVERNOR           0647 TREDYFFRIN WEST-5         GOVERNOR           0653 UWCHLAN 1         GOVERNOR           0654 UWCHLAN 2         GOVERNOR           0655 UWCHLAN 3         GOVERNOR           0656 UWCHLAN 4         GOVERNOR           0657 UWCHLAN 5         GOVERNOR           0658 UWCHLAN 6         GOVERNOR           0659 UWCHLAN 7         GOVERNOR           0660 UWCHLAN 8         GOVERNOR           0661 UWCHLAN 9         GOVERNOR           0665 UPPER UWCHLAN 1         GOVERNOR           0666 UPPER UWCHLAN 2         GOVERNOR           0667 UPPER UWCHLAN 3         GOVERNOR           0667 UPPER UWCHLAN 3         GOVERNOR           0670 VALLEY N-1         GOVERNOR           0672 VALLEY N-3         GOVERNOR           0680 EAST VINCENT 1         GOVERNOR           0681 EAST VINCENT 2         GOVERNOR           0682 EAST VINCENT 3         GOVERNOR           0683 EAST VINCENT 4         GOVERNOR           0693 WEST VINCENT 1         GOVERNOR           0693 WEST VINCENT 2         GOVERNOR           0695 WALLACE         GOVERNOR           0700 WARWICK EAST <td></td> <td></td>		
0645 TREDYFFRIN WEST-5         GOVERNOR           0647 TREDYFFRIN WEST-5         GOVERNOR           0653 UWCHLAN 1         GOVERNOR           0654 UWCHLAN 2         GOVERNOR           0655 UWCHLAN 3         GOVERNOR           0656 UWCHLAN 4         GOVERNOR           0657 UWCHLAN 5         GOVERNOR           0658 UWCHLAN 6         GOVERNOR           0659 UWCHLAN 7         GOVERNOR           0660 UWCHLAN 8         GOVERNOR           0661 UWCHLAN 9         GOVERNOR           0665 UPPER UWCHLAN 1         GOVERNOR           0666 UPPER UWCHLAN 2         GOVERNOR           0667 UPPER UWCHLAN 3         GOVERNOR           0670 VALLEY N-1         GOVERNOR           0672 VALLEY N-3         GOVERNOR           0680 EAST VINCENT 1         GOVERNOR           0681 EAST VINCENT 2         GOVERNOR           0682 EAST VINCENT 3         GOVERNOR           0683 EAST VINCENT 4         GOVERNOR           0690 WEST VINCENT 1         GOVERNOR           0693 WEST VINCENT 2         GOVERNOR           0695 WALLACE         GOVERNOR           0700 WARWICK EAST         GOVERNOR           0710 WEST GROVE 1         GOVERNOR           0710 WEST GROVE 2		
0647 TREDYFFRIN WEST-5         GOVERNOR           0653 UWCHLAN 1         GOVERNOR           0654 UWCHLAN 2         GOVERNOR           0655 UWCHLAN 3         GOVERNOR           0656 UWCHLAN 4         GOVERNOR           0657 UWCHLAN 5         GOVERNOR           0658 UWCHLAN 6         GOVERNOR           0659 UWCHLAN 7         GOVERNOR           0660 UWCHLAN 8         GOVERNOR           0661 UWCHLAN 9         GOVERNOR           0665 UPPER UWCHLAN 1         GOVERNOR           0666 UPPER UWCHLAN 2         GOVERNOR           0667 UPPER UWCHLAN 3         GOVERNOR           0670 VALLEY N-1         GOVERNOR           0680 EAST VINCENT 1         GOVERNOR           0681 EAST VINCENT 2         GOVERNOR           0682 EAST VINCENT 3         GOVERNOR           0683 EAST VINCENT 4         GOVERNOR           0690 WEST VINCENT 1         GOVERNOR           0693 WEST VINCENT 2         GOVERNOR           0695 WALLACE         GOVERNOR           0700 WARWICK EAST         GOVERNOR           0710 WEST GROVE 1         GOVERNOR           0710 WEST GROVE 2         GOVERNOR           0720 WESTTOWN 1         GOVERNOR		
0653 UWCHLAN 1         GOVERNOR           0654 UWCHLAN 2         GOVERNOR           0655 UWCHLAN 3         GOVERNOR           0656 UWCHLAN 4         GOVERNOR           0657 UWCHLAN 5         GOVERNOR           0658 UWCHLAN 6         GOVERNOR           0659 UWCHLAN 7         GOVERNOR           0660 UWCHLAN 8         GOVERNOR           0661 UWCHLAN 9         GOVERNOR           0665 UPPER UWCHLAN 1         GOVERNOR           0666 UPPER UWCHLAN 2         GOVERNOR           0667 UPPER UWCHLAN 3         GOVERNOR           0667 UPPER UWCHLAN 3         GOVERNOR           0670 VALLEY N-1         GOVERNOR           0672 VALLEY N-3         GOVERNOR           0681 EAST VINCENT 1         GOVERNOR           0682 EAST VINCENT 2         GOVERNOR           0683 EAST VINCENT 3         GOVERNOR           0693 WEST VINCENT 1         GOVERNOR           0693 WEST VINCENT 2         GOVERNOR           0695 WALLACE         GOVERNOR           0700 WARWICK EAST         GOVERNOR           0710 WEST GROVE 1         GOVERNOR           0710 WEST GROVE 2         GOVERNOR           0720 WESTTOWN 1         GOVERNOR		
0654 UWCHLAN 2         GOVERNOR           0655 UWCHLAN 3         GOVERNOR           0656 UWCHLAN 4         GOVERNOR           0657 UWCHLAN 5         GOVERNOR           0658 UWCHLAN 6         GOVERNOR           0659 UWCHLAN 7         GOVERNOR           0660 UWCHLAN 8         GOVERNOR           0661 UWCHLAN 9         GOVERNOR           0665 UPPER UWCHLAN 1         GOVERNOR           0666 UPPER UWCHLAN 2         GOVERNOR           0667 UPPER UWCHLAN 3         GOVERNOR           0670 VALLEY N-1         GOVERNOR           0670 VALLEY N-3         GOVERNOR           0680 EAST VINCENT 1         GOVERNOR           0681 EAST VINCENT 2         GOVERNOR           0682 EAST VINCENT 3         GOVERNOR           0690 WEST VINCENT 1         GOVERNOR           0690 WEST VINCENT 1         GOVERNOR           0695 WALLACE         GOVERNOR           0700 WARWICK EAST         GOVERNOR           0710 WEST GROVE 1         GOVERNOR           0710 WEST GROVE 2         GOVERNOR           0720 WESTTOWN 1         GOVERNOR		
0655 UWCHLAN 3         GOVERNOR           0656 UWCHLAN 4         GOVERNOR           0657 UWCHLAN 5         GOVERNOR           0658 UWCHLAN 6         GOVERNOR           0659 UWCHLAN 7         GOVERNOR           0660 UWCHLAN 8         GOVERNOR           0661 UWCHLAN 9         GOVERNOR           0665 UPPER UWCHLAN 1         GOVERNOR           0666 UPPER UWCHLAN 2         GOVERNOR           0667 UPPER UWCHLAN 3         GOVERNOR           0670 VALLEY N-1         GOVERNOR           0670 VALLEY N-3         GOVERNOR           0680 EAST VINCENT 1         GOVERNOR           0681 EAST VINCENT 2         GOVERNOR           0682 EAST VINCENT 3         GOVERNOR           0683 EAST VINCENT 4         GOVERNOR           0690 WEST VINCENT 1         GOVERNOR           0693 WEST VINCENT 2         GOVERNOR           0695 WALLACE         GOVERNOR           0700 WARWICK EAST         GOVERNOR           0710 WEST GROVE 1         GOVERNOR           0715 WEST GROVE 2         GOVERNOR           0720 WESTTOWN 1         GOVERNOR		
0656 UWCHLAN 4         GOVERNOR           0657 UWCHLAN 5         GOVERNOR           0658 UWCHLAN 6         GOVERNOR           0659 UWCHLAN 7         GOVERNOR           0660 UWCHLAN 8         GOVERNOR           0661 UWCHLAN 9         GOVERNOR           0665 UPPER UWCHLAN 1         GOVERNOR           0666 UPPER UWCHLAN 2         GOVERNOR           0667 UPPER UWCHLAN 3         GOVERNOR           0670 VALLEY N-1         GOVERNOR           0672 VALLEY N-3         GOVERNOR           0680 EAST VINCENT 1         GOVERNOR           0681 EAST VINCENT 2         GOVERNOR           0682 EAST VINCENT 3         GOVERNOR           0683 EAST VINCENT 4         GOVERNOR           0693 WEST VINCENT 1         GOVERNOR           0693 WEST VINCENT 2         GOVERNOR           0695 WALLACE         GOVERNOR           0700 WARWICK EAST         GOVERNOR           0705 WARWICK WEST         GOVERNOR           0710 WEST GROVE 1         GOVERNOR           0715 WEST GROVE 2         GOVERNOR           0720 WESTTOWN 1         GOVERNOR		
0657 UWCHLAN 5         GOVERNOR           0658 UWCHLAN 6         GOVERNOR           0659 UWCHLAN 7         GOVERNOR           0660 UWCHLAN 8         GOVERNOR           0661 UWCHLAN 9         GOVERNOR           0665 UPPER UWCHLAN 1         GOVERNOR           0666 UPPER UWCHLAN 2         GOVERNOR           0667 UPPER UWCHLAN 3         GOVERNOR           0670 VALLEY N-1         GOVERNOR           0672 VALLEY N-3         GOVERNOR           0680 EAST VINCENT 1         GOVERNOR           0681 EAST VINCENT 2         GOVERNOR           0682 EAST VINCENT 3         GOVERNOR           0683 EAST VINCENT 4         GOVERNOR           0690 WEST VINCENT 1         GOVERNOR           0693 WEST VINCENT 2         GOVERNOR           0695 WALLACE         GOVERNOR           0700 WARWICK EAST         GOVERNOR           0700 WARWICK EAST         GOVERNOR           0710 WEST GROVE 1         GOVERNOR           0710 WEST GROVE 2         GOVERNOR           0720 WESTTOWN 1         GOVERNOR		
0658 UWCHLAN 6         GOVERNOR           0659 UWCHLAN 7         GOVERNOR           0660 UWCHLAN 8         GOVERNOR           0661 UWCHLAN 9         GOVERNOR           0665 UPPER UWCHLAN 1         GOVERNOR           0666 UPPER UWCHLAN 2         GOVERNOR           0667 UPPER UWCHLAN 3         GOVERNOR           0670 VALLEY N-1         GOVERNOR           0672 VALLEY N-3         GOVERNOR           0680 EAST VINCENT 1         GOVERNOR           0681 EAST VINCENT 2         GOVERNOR           0682 EAST VINCENT 3         GOVERNOR           0683 EAST VINCENT 4         GOVERNOR           0690 WEST VINCENT 1         GOVERNOR           0693 WEST VINCENT 2         GOVERNOR           0695 WALLACE         GOVERNOR           0700 WARWICK EAST         GOVERNOR           0705 WARWICK WEST         GOVERNOR           0710 WEST GROVE 1         GOVERNOR           0715 WEST GROVE 2         GOVERNOR           0720 WESTTOWN 1         GOVERNOR		
0659 UWCHLAN 7       GOVERNOR         0660 UWCHLAN 8       GOVERNOR         0661 UWCHLAN 9       GOVERNOR         0665 UPPER UWCHLAN 1       GOVERNOR         0666 UPPER UWCHLAN 2       GOVERNOR         0667 UPPER UWCHLAN 3       GOVERNOR         0670 VALLEY N-1       GOVERNOR         0672 VALLEY N-3       GOVERNOR         0680 EAST VINCENT 1       GOVERNOR         0681 EAST VINCENT 2       GOVERNOR         0682 EAST VINCENT 3       GOVERNOR         0683 EAST VINCENT 4       GOVERNOR         0690 WEST VINCENT 1       GOVERNOR         0693 WEST VINCENT 2       GOVERNOR         0695 WALLACE       GOVERNOR         0700 WARWICK EAST       GOVERNOR         0705 WARWICK WEST       GOVERNOR         0710 WEST GROVE 1       GOVERNOR         0715 WEST GROVE 2       GOVERNOR         0720 WESTTOWN 1       GOVERNOR		GOVERNOR
0660 UWCHLAN 8       GOVERNOR         0661 UWCHLAN 9       GOVERNOR         0665 UPPER UWCHLAN 1       GOVERNOR         0666 UPPER UWCHLAN 2       GOVERNOR         0667 UPPER UWCHLAN 3       GOVERNOR         0670 VALLEY N-1       GOVERNOR         0672 VALLEY N-3       GOVERNOR         0680 EAST VINCENT 1       GOVERNOR         0681 EAST VINCENT 2       GOVERNOR         0682 EAST VINCENT 3       GOVERNOR         0683 EAST VINCENT 4       GOVERNOR         0690 WEST VINCENT 1       GOVERNOR         0693 WEST VINCENT 2       GOVERNOR         0695 WALLACE       GOVERNOR         0700 WARWICK EAST       GOVERNOR         0705 WARWICK WEST       GOVERNOR         0710 WEST GROVE 1       GOVERNOR         0715 WEST GROVE 2       GOVERNOR         0720 WESTTOWN 1       GOVERNOR	0658 UWCHLAN 6	GOVERNOR
0661 UWCHLAN 9         GOVERNOR           0665 UPPER UWCHLAN 1         GOVERNOR           0666 UPPER UWCHLAN 2         GOVERNOR           0667 UPPER UWCHLAN 3         GOVERNOR           0670 VALLEY N-1         GOVERNOR           0672 VALLEY N-3         GOVERNOR           0680 EAST VINCENT 1         GOVERNOR           0681 EAST VINCENT 2         GOVERNOR           0682 EAST VINCENT 3         GOVERNOR           0690 WEST VINCENT 4         GOVERNOR           0690 WEST VINCENT 1         GOVERNOR           0693 WEST VINCENT 2         GOVERNOR           0695 WALLACE         GOVERNOR           0700 WARWICK EAST         GOVERNOR           0710 WEST GROVE 1         GOVERNOR           0715 WEST GROVE 2         GOVERNOR           0720 WESTTOWN 1         GOVERNOR	0659 UWCHLAN 7	GOVERNOR
0665 UPPER UWCHLAN 1       GOVERNOR         0666 UPPER UWCHLAN 2       GOVERNOR         0667 UPPER UWCHLAN 3       GOVERNOR         0670 VALLEY N-1       GOVERNOR         0672 VALLEY N-3       GOVERNOR         0680 EAST VINCENT 1       GOVERNOR         0681 EAST VINCENT 2       GOVERNOR         0682 EAST VINCENT 3       GOVERNOR         0683 EAST VINCENT 4       GOVERNOR         0690 WEST VINCENT 1       GOVERNOR         0693 WEST VINCENT 2       GOVERNOR         0695 WALLACE       GOVERNOR         0700 WARWICK EAST       GOVERNOR         0705 WARWICK WEST       GOVERNOR         0710 WEST GROVE 1       GOVERNOR         0715 WEST GROVE 2       GOVERNOR         0720 WESTTOWN 1       GOVERNOR	0660 UWCHLAN 8	GOVERNOR
0666 UPPER UWCHLAN 2         GOVERNOR           0667 UPPER UWCHLAN 3         GOVERNOR           0670 VALLEY N-1         GOVERNOR           0672 VALLEY N-3         GOVERNOR           0680 EAST VINCENT 1         GOVERNOR           0681 EAST VINCENT 2         GOVERNOR           0682 EAST VINCENT 3         GOVERNOR           0683 EAST VINCENT 4         GOVERNOR           0690 WEST VINCENT 1         GOVERNOR           0693 WEST VINCENT 2         GOVERNOR           0695 WALLACE         GOVERNOR           0700 WARWICK EAST         GOVERNOR           0705 WARWICK WEST         GOVERNOR           0710 WEST GROVE 1         GOVERNOR           0715 WEST GROVE 2         GOVERNOR           0720 WESTTOWN 1         GOVERNOR	0661 UWCHLAN 9	GOVERNOR
0667 UPPER UWCHLAN 3         GOVERNOR           0670 VALLEY N-1         GOVERNOR           0672 VALLEY N-3         GOVERNOR           0680 EAST VINCENT 1         GOVERNOR           0681 EAST VINCENT 2         GOVERNOR           0682 EAST VINCENT 3         GOVERNOR           0683 EAST VINCENT 4         GOVERNOR           0690 WEST VINCENT 1         GOVERNOR           0693 WEST VINCENT 2         GOVERNOR           0695 WALLACE         GOVERNOR           0700 WARWICK EAST         GOVERNOR           0705 WARWICK WEST         GOVERNOR           0710 WEST GROVE 1         GOVERNOR           0715 WEST GROVE 2         GOVERNOR           0720 WESTTOWN 1         GOVERNOR	0665 UPPER UWCHLAN 1	GOVERNOR
0670 VALLEY N-1       GOVERNOR         0672 VALLEY N-3       GOVERNOR         0680 EAST VINCENT 1       GOVERNOR         0681 EAST VINCENT 2       GOVERNOR         0682 EAST VINCENT 3       GOVERNOR         0683 EAST VINCENT 4       GOVERNOR         0690 WEST VINCENT 1       GOVERNOR         0693 WEST VINCENT 2       GOVERNOR         0695 WALLACE       GOVERNOR         0700 WARWICK EAST       GOVERNOR         0705 WARWICK WEST       GOVERNOR         0710 WEST GROVE 1       GOVERNOR         0715 WEST GROVE 2       GOVERNOR         0720 WESTTOWN 1       GOVERNOR		GOVERNOR
0672 VALLEY N-3       GOVERNOR         0680 EAST VINCENT 1       GOVERNOR         0681 EAST VINCENT 2       GOVERNOR         0682 EAST VINCENT 3       GOVERNOR         0683 EAST VINCENT 4       GOVERNOR         0690 WEST VINCENT 1       GOVERNOR         0693 WEST VINCENT 2       GOVERNOR         0695 WALLACE       GOVERNOR         0700 WARWICK EAST       GOVERNOR         0705 WARWICK WEST       GOVERNOR         0710 WEST GROVE 1       GOVERNOR         0715 WEST GROVE 2       GOVERNOR         0720 WESTTOWN 1       GOVERNOR	0667 UPPER UWCHLAN 3	GOVERNOR
0680 EAST VINCENT 1       GOVERNOR         0681 EAST VINCENT 2       GOVERNOR         0682 EAST VINCENT 3       GOVERNOR         0683 EAST VINCENT 4       GOVERNOR         0690 WEST VINCENT 1       GOVERNOR         0693 WEST VINCENT 2       GOVERNOR         0695 WALLACE       GOVERNOR         0700 WARWICK EAST       GOVERNOR         0705 WARWICK WEST       GOVERNOR         0710 WEST GROVE 1       GOVERNOR         0715 WEST GROVE 2       GOVERNOR         0720 WESTTOWN 1       GOVERNOR	0670 VALLEY N-1	GOVERNOR
0681 EAST VINCENT 2       GOVERNOR         0682 EAST VINCENT 3       GOVERNOR         0683 EAST VINCENT 4       GOVERNOR         0690 WEST VINCENT 1       GOVERNOR         0693 WEST VINCENT 2       GOVERNOR         0695 WALLACE       GOVERNOR         0700 WARWICK EAST       GOVERNOR         0705 WARWICK WEST       GOVERNOR         0710 WEST GROVE 1       GOVERNOR         0715 WEST GROVE 2       GOVERNOR         0720 WESTTOWN 1       GOVERNOR	0672 VALLEY N-3	GOVERNOR
0682 EAST VINCENT 3       GOVERNOR         0683 EAST VINCENT 4       GOVERNOR         0690 WEST VINCENT 1       GOVERNOR         0693 WEST VINCENT 2       GOVERNOR         0695 WALLACE       GOVERNOR         0700 WARWICK EAST       GOVERNOR         0705 WARWICK WEST       GOVERNOR         0710 WEST GROVE 1       GOVERNOR         0715 WEST GROVE 2       GOVERNOR         0720 WESTTOWN 1       GOVERNOR		
0683 EAST VINCENT 4       GOVERNOR         0690 WEST VINCENT 1       GOVERNOR         0693 WEST VINCENT 2       GOVERNOR         0695 WALLACE       GOVERNOR         0700 WARWICK EAST       GOVERNOR         0705 WARWICK WEST       GOVERNOR         0710 WEST GROVE 1       GOVERNOR         0715 WEST GROVE 2       GOVERNOR         0720 WESTTOWN 1       GOVERNOR		
0690 WEST VINCENT 1       GOVERNOR         0693 WEST VINCENT 2       GOVERNOR         0695 WALLACE       GOVERNOR         0700 WARWICK EAST       GOVERNOR         0705 WARWICK WEST       GOVERNOR         0710 WEST GROVE 1       GOVERNOR         0715 WEST GROVE 2       GOVERNOR         0720 WESTTOWN 1       GOVERNOR		
0693 WEST VINCENT 2         GOVERNOR           0695 WALLACE         GOVERNOR           0700 WARWICK EAST         GOVERNOR           0705 WARWICK WEST         GOVERNOR           0710 WEST GROVE 1         GOVERNOR           0715 WEST GROVE 2         GOVERNOR           0720 WESTTOWN 1         GOVERNOR		
0695 WALLACE         GOVERNOR           0700 WARWICK EAST         GOVERNOR           0705 WARWICK WEST         GOVERNOR           0710 WEST GROVE 1         GOVERNOR           0715 WEST GROVE 2         GOVERNOR           0720 WESTTOWN 1         GOVERNOR		
0700 WARWICK EAST GOVERNOR 0705 WARWICK WEST GOVERNOR 0710 WEST GROVE 1 GOVERNOR 0715 WEST GROVE 2 GOVERNOR 0720 WESTTOWN 1 GOVERNOR		
0705 WARWICK WEST GOVERNOR 0710 WEST GROVE 1 GOVERNOR 0715 WEST GROVE 2 GOVERNOR 0720 WESTTOWN 1 GOVERNOR		
0710 WEST GROVE 1 GOVERNOR 0715 WEST GROVE 2 GOVERNOR 0720 WESTTOWN 1 GOVERNOR		
0720 WESTTOWN 1 GOVERNOR		
	0715 WEST GROVE 2	GOVERNOR
0725 WESTTOWN 2 GOVERNOR		
	0725 WESTTOWN 2	GOVERNOR

0730 WESTTOWN 3	GOVERNOR
0733 WESTTOWN 4	GOVERNOR
0734 WESTTOWN 5	GOVERNOR
0735 EAST WHITELAND 1	GOVERNOR
0740 EAST WHITELAND 2	GOVERNOR
0745 EAST WHITELAND 3	GOVERNOR
0743 EAST WHITELAND 3	GOVERNOR
0750 EAST WHITELAND 4	GOVERNOR
0752 EAST WHITELAND 5	GOVERNOR
0759 WEST WHITELAND 1	GOVERNOR
0760 WEST WHITELAND 2	GOVERNOR
0761 WEST WHITELAND 3	GOVERNOR
0762 WEST WHITELAND 4	GOVERNOR
0763 WEST WHITELAND 5	GOVERNOR
0764 WEST WHITELAND 6	GOVERNOR
0765 WEST WHITELAND 7	GOVERNOR
0770 WILLISTOWN NORTH-1	GOVERNOR
0775 WILLISTOWN NORTH-2	GOVERNOR
0780 WILLISTOWN NORTH-3	GOVERNOR
0785 WILLISTOWN NORTH-4	GOVERNOR
0790 WILLISTOWN NORTH-5	GOVERNOR
0800 WILLISTOWN SOUTH-1	GOVERNOR
0805 WILLISTOWN SOUTH-2	GOVERNOR
0806 WILLISTOWN SOUTH-3	GOVERNOR
0810 WEST CHESTER 1	GOVERNOR
0820 WEST CHESTER 2-E	GOVERNOR
0825 WEST CHESTER 2-W	GOVERNOR
0835 WEST CHESTER 3 0842 WEST CHESTER 4	GOVERNOR
0846 WEST CHESTER 5	GOVERNOR GOVERNOR
0850 WEST CHESTER 6	GOVERNOR
0860 WEST CHESTER 7	GOVERNOR
0050 CALN 2	GOVERNOR
0440 PARKESBURG NORTH	GOVERNOR
0675 VALLEY SOUTH	GOVERNOR
0070 COATESVILLE 1	CONGRESS 6TH
0671 VALLEY N-2	CONGRESS 6TH
0110 COATESVILLE 4-2	CONGRESS 6TH
	CONGRESS 6TH
0120 COATESVILLE 5	
0468 PHOENIXVILLE M-2	GOVERNOR, CONGRESS 6TH
0080 COATESVILLE 2	GOVERNOR, CONGRESS 6TH
0090 COATESVILLE 3	CONGRESS 6TH, REP G.A. 74TH DIS
0100 COATESVILLE 4	GOVERNOR, CONG 6TH, REP G.A. 74TH DIS
0795 WILLISTOWN NORTH-6	REP G.A. 157TH DIST

The Democratic Governor Candidate Josh Shapiro received the highest vote total in 224 of 230 precincts in Chester County. The precincts in yellow that do not follow the pattern again include the Coatesville precincts, a Valley N-2 precinct which is in the Coatesville area, and a Phoenixville and Willistown precinct.

Which precincts had the lowest/highest pattern, causing concern for vote swapping? See the chart below:

CHESTER COUNTY PRECINCTS	2022 WORST PERFORMING REPUBLICAN	2022 HIGHEST PERFORMING DEMOCRAT
0005 ATGLEN	GOVERNOR	GOVERNOR
0010 AVONDALE	GOVERNOR	GOVERNOR
0014 BIRMINGHAM 1	GOVERNOR	GOVERNOR
0015 BIRMINGHAM 2	GOVERNOR	GOVERNOR
0020 EAST BRADFORD N-1	GOVERNOR	GOVERNOR
0021 EAST BRADFORD N-2	GOVERNOR	GOVERNOR
0023 EAST BRADFORD S-1	GOVERNOR	GOVERNOR
0024 EAST BRADFORD S-2	GOVERNOR	GOVERNOR
0025 WEST BRADFORD 1	GOVERNOR	GOVERNOR

0030 WEST BRADFORD 2	GOVERNOR	GOVERNOR
0031 WEST BRADFORD 3	GOVERNOR	GOVERNOR
0032 WEST BRADFORD 4	GOVERNOR	GOVERNOR
0033 WEST BRADFORD 5	GOVERNOR	GOVERNOR
0035 EAST BRANDYWINE N-1	GOVERNOR	GOVERNOR
0036 EAST BRANDYWINE N-2	GOVERNOR	GOVERNOR
0038 EAST BRANDYWINE S	GOVERNOR	GOVERNOR
0040 WEST BRANDYWINE E	GOVERNOR	GOVERNOR
0041 WEST BRANDYWINE E-2	GOVERNOR	GOVERNOR
0043 WEST BRANDYWINE W	GOVERNOR	GOVERNOR
0045 CALN 1	GOVERNOR	GOVERNOR
0053 CALN 3	GOVERNOR	GOVERNOR
0054 CALN 4	GOVERNOR	GOVERNOR
0055 EAST CALN 1	GOVERNOR	GOVERNOR
0056 EAST CALN 2	GOVERNOR	GOVERNOR
0060 WEST CALN 1	GOVERNOR	GOVERNOR
0060 WEST CALN 1 0061 WEST CALN 2	GOVERNOR	GOVERNOR
0065 CHARLESTOWN	GOVERNOR	GOVERNOR
0140 S COATESVILLE	GOVERNOR	GOVERNOR
0145 NORTH COVENTRY EAST	GOVERNOR	GOVERNOR
0150 NORTH COVENTRY MID	GOVERNOR	GOVERNOR
0155 NORTH COVENTRY W-1	GOVERNOR	GOVERNOR
0156 NORTH COVENTRY W-2	GOVERNOR	GOVERNOR
0160 EAST COVENTRY 1	GOVERNOR	GOVERNOR
0165 EAST COVENTRY 2	GOVERNOR	GOVERNOR
0170 SOUTH COVENTRY	GOVERNOR	GOVERNOR
0175 E DOWNINGTOWN E	GOVERNOR	GOVERNOR
0180 E DOWNINGTOWN W	GOVERNOR	GOVERNOR
0185 W DOWNINGTOWN N	GOVERNOR	GOVERNOR
0190 W DOWNINGTOWN S	GOVERNOR	GOVERNOR
0195 EASTTOWN 1	GOVERNOR	GOVERNOR
0198 EASTTOWN 2	GOVERNOR	GOVERNOR
0201 EASTTOWN 3	GOVERNOR	GOVERNOR
0204 EASTTOWN 4	GOVERNOR	GOVERNOR
0207 EASTTOWN 5	GOVERNOR	GOVERNOR
0210 EASTTOWN 6	GOVERNOR	GOVERNOR
0213 EASTTOWN 7	GOVERNOR	GOVERNOR
0215 ELK	GOVERNOR	GOVERNOR
0220 ELVERSON	GOVERNOR	GOVERNOR
0225 EAST FALLOWFIELD E	GOVERNOR	GOVERNOR
0230 EAST FALLOWFIELD W	GOVERNOR	GOVERNOR
0235 WEST FALLOWFIELD	GOVERNOR	GOVERNOR
0240 FRANKLIN	GOVERNOR	GOVERNOR
0243 EAST GOSHEN 1	GOVERNOR	GOVERNOR
0244 EAST GOSHEN 2	GOVERNOR	GOVERNOR
0245 EAST GOSHEN 3	GOVERNOR	GOVERNOR
0246 EAST GOSHEN 4	GOVERNOR	GOVERNOR
0247 EAST GOSHEN 5	GOVERNOR	GOVERNOR
0248 EAST GOSHEN 6	GOVERNOR	GOVERNOR
0249 EAST GOSHEN 7	GOVERNOR	GOVERNOR
0250 EAST GOSHEN 8	GOVERNOR	GOVERNOR
0251 EAST GOSHEN 9	GOVERNOR	GOVERNOR
0255 WEST GOSHEN N-1	GOVERNOR	GOVERNOR
0260 WEST GOSHEN N-2	GOVERNOR	GOVERNOR
0261 WEST GOSHEN N-3	GOVERNOR	GOVERNOR
0262 WEST GOSHEN N-4	GOVERNOR	GOVERNOR
0265 WEST GOSHEN M-1	GOVERNOR	GOVERNOR
0270 WEST GOSHEN M-2	GOVERNOR	GOVERNOR
0275 WEST GOSHEN S-1	GOVERNOR	GOVERNOR
0280 WEST GOSHEN S-2	GOVERNOR	GOVERNOR
0285 WEST GOSHEN S-3	GOVERNOR	GOVERNOR
0285 WEST GOSHEN S-3 0286 WEST GOSHEN S-4	GOVERNOR GOVERNOR	GOVERNOR GOVERNOR
0286 WEST GOSHEN S-4	GOVERNOR	GOVERNOR

0301 HONEY BROOK TWP 2GOVERNORGOVERNOR0305 KENNETT SQ. NORTHGOVERNORGOVERNOR0310 KENNETT SQUARE S-1GOVERNORGOVERNOR0315 KENNETT SQUARE S-2GOVERNORGOVERNOR0320 KENNETT TWP-1GOVERNORGOVERNOR	NOR NOR
0310 KENNETT SQUARE S-1 GOVERNOR GOVERNOR GOVERNOR GOVERNOR GOVERNOR	NOR
0315 KENNETT SQUARE S-2 GOVERNOR GOVERN	
	NOR
0320 KENNETT TWP-1 GOVERNOR GOVERN	NOIL
	NOR
0325 KENNETT TWP-2 GOVERNOR GOVERN	NOR
0328 KENNETT TWP 3 GOVERNOR GOVERN	
0329 KENNETT TWP-4 GOVERNOR GOVERN	
0330 LONDON BRITAIN GOVERNOR GOVERN	
0335 LONDONDERRY GOVERNOR GOVERN	
0340 LONDON GROVE CH GOVERNOR GOVERN	
0345 LONDON GROVE S GOVERNOR GOVERN	
0350 MALVERN GOVERNOR GOVERN	
0355 EAST MARLBOROUGH E GOVERNOR GOVERN	
0356 EAST MARLBOROUGH S GOVERNOR GOVERN	
0360 EAST MARLBOROUGH W GOVERNOR GOVERN	
0365 WEST MARLBOROUGH GOVERNOR GOVERN	
0370 MODENA GOVERNOR GOVERN	
0375 EAST NANTMEAL GOVERNOR GOVERN	
0380 WEST NANTMEAL GOVERNOR GOVERN GOVERNOR GOVERN	
0385 NEW GARDEN NORTH GOVERNOR GOVERN 0300 NEW CARDEN SOUTH 1	
0390 NEW GARDEN SOUTH-1 GOVERNOR GOVERNOR COVERNOR	
0391 NEW GARDEN SOUTH-2 GOVERNOR GOVERN	
0395 NEW LONDON GOVERNOR GOVERN	
0400 NEWLIN GOVERNOR GOVERN	
0405 EAST NOTTINGHAM GOVERNOR GOVERN	
0406 EAST NOTTINGHAM W GOVERNOR GOVERN	
0410 WEST NOTTINGHAM GOVERNOR GOVERN	
0415 OXFORD EAST GOVERNOR GOVERN	NOR
0420 OXFORD WEST GOVERNOR GOVERN	NOR
0425 LOWER OXFORD E GOVERNOR GOVERN	NOR
0430 LOWER OXFORD WEST GOVERNOR GOVERN	NOR
0435 UPPER OXFORD GOVERNOR GOVERN	NOR
0445 PARKESBURG SOUTH GOVERNOR GOVERN	NOR
0450 PENN GOVERNOR GOVERN	NOR
0453 PENNSBURY N-1 GOVERNOR GOVERN	NOR
0454 PENNSBURY NORTH-2 GOVERNOR GOVERN	NOR
0456 PENNSBURY SOUTH-1 GOVERNOR GOVERN	NOR
0457 PENNSBURY SOUTH-2 GOVERNOR GOVERN	NOR
0461 PHOENIXVILLE NORTH-1 GOVERNOR GOVERN	NOR
0462 PHOENIXVILLE NORTH-2 GOVERNOR GOVERN	NOR
0463 PHOENIXVILLE NORTH-3 GOVERNOR GOVERN	NOR
0467 PHOENIXVILLE M-1 GOVERNOR GOVERN	NOR
0469 PHOENIXVILLE M-3 GOVERNOR GOVERN	NOR
0472 PHOENIXVILLE EAST-1 GOVERNOR GOVERN	NOR
0473 PHOENIXVILLE EAST-2 GOVERNOR GOVERN	NOR
0474 PHOENIXVILLE EAST-3 GOVERNOR GOVERN	
0477 PHOENIXVILLE WEST-1 GOVERNOR GOVERN	
0478 PHOENIXVILLE WEST-2 GOVERNOR GOVERN	
0479 PHOENIXVILLE WEST-3 GOVERNOR GOVERN	
0515 EAST PIKELAND 1 GOVERNOR GOVERN	
0520 EAST PIKELAND 2 GOVERNOR GOVERN	
0521 EAST PIKELAND 3 GOVERNOR GOVERN	
0525 WEST PIKELAND GOVERNOR GOVERN	
0530 POCOPSON GOVERNOR GOVERN	
0535 SADSBURY NORTH GOVERNOR GOVERN	
0540 SADSBURY SOUTH GOVERNOR GOVERN	
0545 WEST SADSBURY GOVERNOR GOVERN	
0545 WEST SADSDORT GOVERNOR GOVERN 0550 SCHUYLKILL 1 GOVERNOR GOVERN	
0555 SCHUYLKILL 2 GOVERNOR GOVERN	
UUUU UUT LINEL Z UUVENNUN LAUVEN	
0556 SCHUYLKILL 3 GOVERNOR GOVERN	
0556 SCHUYLKILL 3GOVERNORGOVERNOR0558 SCHUYLKILL 4GOVERNORGOVERNOR	NOR
0556 SCHUYLKILL 3GOVERNORGOVERNOR0558 SCHUYLKILL 4GOVERNORGOVERNOR0560 SPRING CITY 1GOVERNORGOVERNOR	NOR NOR
0556 SCHUYLKILL 3GOVERNORGOVERNOR0558 SCHUYLKILL 4GOVERNORGOVERNOR	NOR NOR NOR

0575 SPRING CITY 4	GOVERNOR	GOVERNOR
0580 THORNBURY 1	GOVERNOR	GOVERNOR
0581 THORNBURY 2	GOVERNOR	GOVERNOR
0585 TREDYFFRIN EAST-1	GOVERNOR	GOVERNOR
0590 TREDYFFRIN EAST-2	GOVERNOR	GOVERNOR
0595 TREDYFFRIN EAST-3	GOVERNOR	GOVERNOR
0600 TREDYFFRIN EAST-4	GOVERNOR	GOVERNOR
0605 TREDYFFRIN EAST-5	GOVERNOR	GOVERNOR
0614 TREDYFFRIN MID-1	GOVERNOR	GOVERNOR
0615 TREDYFFRIN MID - 2	GOVERNOR	GOVERNOR
0616 TREDYFFRIN MID-3	GOVERNOR	GOVERNOR
0617 TREDYFFRIN MID-4	GOVERNOR	GOVERNOR
0618 TREDYFFRIN MID-5	GOVERNOR	GOVERNOR
0619 TREDYFFRIN MID-6	GOVERNOR	GOVERNOR
0620 TREDYFFRIN MID-7	GOVERNOR	GOVERNOR
0630 TREDYFFRIN WEST-1	GOVERNOR	GOVERNOR
0635 TREDYFFRIN WEST-2	GOVERNOR	GOVERNOR
0640 TREDYFFRIN WEST-3	GOVERNOR	GOVERNOR
0645 TREDYFFRIN WEST-4	GOVERNOR	GOVERNOR
0647 TREDYFFRIN WEST-5	GOVERNOR	GOVERNOR
0653 UWCHLAN 1	GOVERNOR	GOVERNOR
0654 UWCHLAN 2	GOVERNOR	GOVERNOR
0655 UWCHLAN 3	GOVERNOR	GOVERNOR
0656 UWCHLAN 4	GOVERNOR	GOVERNOR
0657 UWCHLAN 5	GOVERNOR	GOVERNOR
0658 UWCHLAN 6	GOVERNOR	GOVERNOR
0659 UWCHLAN 7	GOVERNOR	GOVERNOR
0660 UWCHLAN 8	GOVERNOR	GOVERNOR
0661 UWCHLAN 9	GOVERNOR	GOVERNOR
0665 UPPER UWCHLAN 1	GOVERNOR	GOVERNOR
0666 UPPER UWCHLAN 2	GOVERNOR	GOVERNOR
0667 UPPER UWCHLAN 3	GOVERNOR	GOVERNOR
0670 VALLEY N-1	GOVERNOR	GOVERNOR
0672 VALLEY N-3	GOVERNOR	GOVERNOR
0680 EAST VINCENT 1	GOVERNOR	GOVERNOR
0681 EAST VINCENT 2	GOVERNOR	GOVERNOR
0682 EAST VINCENT 3	GOVERNOR	GOVERNOR
0683 EAST VINCENT 4	GOVERNOR	GOVERNOR
0690 WEST VINCENT 1	GOVERNOR	GOVERNOR
0693 WEST VINCENT 2	GOVERNOR	GOVERNOR
0695 WALLACE	GOVERNOR	GOVERNOR
0700 WARWICK EAST	GOVERNOR	GOVERNOR
0705 WARWICK WEST	GOVERNOR	GOVERNOR
0710 WEST GROVE 1	GOVERNOR	GOVERNOR
0715 WEST GROVE 2	GOVERNOR	GOVERNOR
0720 WESTTOWN 1	GOVERNOR	GOVERNOR
0725 WESTTOWN 2	GOVERNOR	GOVERNOR
0730 WESTTOWN 3	GOVERNOR	GOVERNOR
0733 WESTTOWN 4	GOVERNOR	GOVERNOR
0734 WESTTOWN 5	GOVERNOR	GOVERNOR
0735 EAST WHITELAND 1	GOVERNOR	GOVERNOR
0740 EAST WHITELAND 2		
	GOVERNOR	GOVERNOR
0745 EAST WHITELAND 3	GOVERNOR	GOVERNOR
0750 EAST WHITELAND 4	GOVERNOR	GOVERNOR
0752 EAST WHITELAND 5	GOVERNOR	GOVERNOR
0754 EAST WHITELAND 6	GOVERNOR	GOVERNOR
0759 WEST WHITELAND 1	GOVERNOR	GOVERNOR
0760 WEST WHITELAND 2	GOVERNOR	GOVERNOR
0761 WEST WHITELAND 3	GOVERNOR	GOVERNOR
0762 WEST WHITELAND 4	GOVERNOR	GOVERNOR
0763 WEST WHITELAND 5	GOVERNOR	GOVERNOR
0764 WEST WHITELAND 6	GOVERNOR	GOVERNOR
0765 WEST WHITELAND 7	GOVERNOR	GOVERNOR
0765 WEST WHITELAND 7 0770 WILLISTOWN NORTH-1	GOVERNOR GOVERNOR	GOVERNOR GOVERNOR

GOVERNOR	GOVERNOR
GOVERNOR	GOVERNOR
GOVERNOR, US SENATOR	GOVERNOR
GOVERNOR, US SENATOR	GOVERNOR, CONGRESS 6TH
GOVERNOR	GOVERNOR, CONGRESS 6TH
US SENATOR, CONGRESS 6TH DIST	CONGRESS 6TH
GOVERNOR, CONGRESS 6TH DIST	CONGRESS 6TH
REP G.A. 74TH DIST	CONGRESS 6TH, REP G.A. 74TH DIS
REP G.A. 74TH DIST	GOVERNOR, CONG 6TH, REP G.A. 74TH DIS
	GOVERNOR CONGRESS 6TH DIST REP G.A. 74TH DIST

A total of 225 of 230 precincts have the lowest/highest pattern. For just the Governor race, the lowest/highest pattern is seen in 221 of 230 precincts, or 96% of all precincts.

How is it explained that 96% of all Chester County precincts gave the Republican Governor Candidate Mastriano the lowest amount of votes of all Republican candidates, while the Democratic Governor Candidate Shapiro received the highest amount of votes of all Democratic candidates?

Experts who have examined the system have found it rare for more than <u>five percent</u> of Republicans and Democrats to split their ticket when voting for candidates. For the top-ticket races, are we to believe Republicans favored other candidates more than their Governor candidates? An analysis\_done for the General Election of 2020 in <u>Allegheny County, PA</u> shows 8.8% of all voters splitting their ticket between parties when voting. This information is from <u>Cast Vote Records</u> obtained from the county. The analysis states, "Overall, 8.8% of voters who voted for one of the other [Republican] candidates did NOT vote for President Trump. This indicates that there is a 97.8% probability that the votes reported are not completely authentic." More information on this analysis can be seen <u>HERE</u>. What has been happening in Chester County and the rest of Pennsylvania?

The same patterns unfolded all across Pennsylvania in 2014, 2018 and 2022. Many county election archives did not go as far back as 2014, but a good amount were found. Examples of counties that experienced the lowest/highest and low vote total patterns during past Governor elections include York, Bucks, Montgomery, Delaware, Lebanon, Centre, Cumberland, Westmoreland, Beaver, Butler, Lehigh, Tioga, Erie and Northampton County. It is entirely possible that many more counties in Pennsylvania experienced these patterns.

As mentioned, York County's following of the patterns was significant. Even though it has a history of being a strong Republican county, Gubernatorial candidates experienced even more suspicious results in York County than in Chester County. Were just enough votes deducted off Republican candidates in strong Republican counties to keep them winning, yet not enough for people to notice and question the numbers during federal elections? If this is indeed the case, could these redistributed votes then impact the final statewide vote totals for a particular candidate?

See examples of the patterns in other Pennsylvania counties on the following pages, starting with York County.

Please note that the lowest Republican vote total and highest Democrat vote total (lowest/highest pattern) are pointed out in the 2014 results, but for 2018 and 2022 the reader is left to see this fact for themselves without it being pointed out. Gubernatorial candidates are always circled when the lowest/highest pattern is present, while for comparison, the remaining candidates have boxes around them.

### YORK COUNTY

General\_Election\_Nov\_2014

November 4, 2014

Precinct Report

**York County** 

Official Results

Chanceford Town	ıship 2				Chanceford Town	nship 3			
Registration & Turnou	t			620	Registration & Turnou	ıt			1,081
Election Day Edge Tur	nout		300	48.39%	Election Day Edge Tu	rnout		549	50.79%
Absentee Turnout			13	2.10%	Absentee Turnout			6	0.56%
Provisional Turnout			0	0.00%	Provisional Turnout			0	0.00%
Emergency Turnout			0	0.00%	Emergency Turnout			0	0.00%
Late Absentee Turnout	t		0	0.00%	Late Absentee Turnou	ıt		0	0.00%
Late Military Absentee	Turnout		0	0.00%	Late Military Absentee	Turnout		0	0.00%
		Total	313	50.48%			Total	555	51.34%
GOVERNOR AND LIEU	TENANT GOV	ERNOR		(Final)	GOVERNOR AND LIE	JTENANT GOVE	RNOR		(Final)
Rep - Tom CORBETT	Lowest D	vote total 🗲	218	70.10%	Rep - Tom CORBET	Lowest R v	oto total 🛣	351	63.93%
Dem - Tom WOLF			91	29.26%	Dem - Tom WOLF		<b>▲</b>	196	35.70%
Write-In	Hignest D	vote total	2	0.64%	Write-In	Highest D	ote total	2	0.36%
		Total	311	100.00%			Total	549	100.00%
REPRESENTATIVE IN	CONGRESS - 4	4TH DIST		(Final)	REPRESENTATIVE IN	CONGRESS - 4	TH DIST		(Final)
Rep - Scott PERRY			251	81.23%	Rep - Scott PERRY			427	78.78%
Dem - Linda Deliah TH	IOMPSON		58	18.77%	Dem - Linda Deliah Ti	HOMPSON		114	21.03%
Write-In			0	0.00%	Write-In			1	0.18%
		Total	309	100.00%			Total	542	100.00%
SENATOR IN THE GEN	IERAL ASSEM	BLY - 28TH DIS	<u> </u>	(Final)	SENATOR IN THE GE	NERAL ASSEME	BLY - 28TH DIS	iΤ	(Final)
Rep - Scott WAGNER	1		250	80.65%	Rep - Scott WAGNER	₹		379	70.45%
Dem - Linda SMALL			60	19.35%	Dem - Linda SMALL			158	29.37%
Write-In			0	0.00%	Write-In			1	0.19%
		Total	310	100.00%			Total	538	100.00%
REP IN THE GENERAL	ASSEMBLY -	94TH DIST		(Final)	REP IN THE GENERA	L ASSEMBLY - 9	4TH DIST		(Final)
Rep - Stan SAYLOR			251	81.49%	Rep - Stan SAYLOR			425	78.41%
Dem - David COLON			57	18.51%	Dem - David COLON			113	20.85%
Write-In			0	0.00%	Write-In			4	0.74%
		Total	308	100.00%			Total	542	100.00%

**All precincts** in York County gave Republican Governor candidate Tom Corbett the lowest number of votes out of all Republican candidates in 2014. As of now, York, Cumberland and Chester County are the only three counties found with <u>all precincts</u> having displayed this pattern in 2014. The Democratic Gubernatorial candidate Tom Wolf had the highest vote total in every precinct across York County except in the York City precincts. York City precincts had Democrat State Representative candidate Kevin Schreiber of the 95<sup>th</sup> district earning higher vote totals than Wolf. He ran unopposed.

The lowest/highest pattern is seen above in the above precinct report. To see the complete York County election archives from 2014, <u>CLICK HERE</u>.

Some might assume Corbett received lower votes across York precincts because Wolf was from York County; however, the same pattern emerges in York again during 2018 and 2022, with two different Governor candidates:

# November 2018 Final November 6, 2018 Precinct Report York County Official Results

### **Carroll Township**

Registration & Turnout			4,653
Election Day Edge Turnout		2,808	60.35%
Absentee Turnout		135	2.90%
Provisional Tumout		0	0.00%
Emergency Turnout		0	0.00%
Late Absentee Turnout		0	0.00%
Late Military Absentee Turnout		0	0.00%
	Total	2,943	63.25%
UNITED STATES SENATOR			(Final)
Dem - Bob CASEY, JR.		958	33.43%
Rep - Lou BARLETTA		1,858	64.83%
Grn - Neal GALE		18	0.63%
LIB - Dale R. KERNS, JR.		32	1.12%
Write-In		0	0.00%
	Total	2,866	100.00%
GOVERNOR AND LIEUTENANT GOVERNOR			(Final)
Dem - Tom WOLF		1,127	38.64%
Rep - Scott R. WAGNER		1,726	59.17%
Grn - Paul GLOVER		16	0.55%
LIB - Ken V. KRAWCHUK		43	1.47%
Write-In		5	0.17%
	Total	2,917	100.00%
REPRESENTATIVE IN CONGRESS - 10TH DIST			(Final)
Dem - George SCOTT		919	31.40%
Rep - Scott PERRY		2,005	68.50%
Write-In		3	0.10%
	Total	2,927	100.00%
REP IN THE GENERAL ASSEMBLY - 92ND DIST			(Final)
Dem - Shanna DANIELSON		818	27.97%
Rep - Dawn KEEFER		2,098	71.73%
Write-In		9	0.31%
	Total	2,925	100.00%
CARROLL TOWNSHIP LAND ANNEX REFERENDUM			(Final)
YES		2,469	88.91%
NO		308	11.09%
	Total	2,777	100.00%

The lowest/highest pattern is seen in the above precinct report.

In 2018, Governor candidate Scott Wagner received the lowest vote total of all Republican candidates in **every York County precinct except for one**.

To see the complete precinct results for York County in 2018, CLICK HERE

# Results per Precinct General Election 2022 Official

2022-11-28 08:57:27

#### United States Senator (Vote for 1)

Precinct	John FETTER - DEM		Mehr REP	-	Erik GERHARDT - LIB	Richard L. WEISS - GRN	Daniel WASSMER - KEY	Write-in
Carroll Township		1,209		2,158	70	16	18	16
Chanceford Township 1		305		891	20	11	6	1
Chanceford Township 2		76		374	8	2	2	1
Chanceford Township 3		185		644	8	1	4	5

#### Governor and Lieutenant Governor (Vote for 1)

Precinct	// Austin DAVIS	Douglas V. MASTRIANO // Carrie Lewis DELROSSO - REP	// TIM McMASTER -	// Michael	Joe SOLOSKI // Nicole SHULTZ - KEY	Write-in
Carroll Township	1,438	1,934	55	20	14	12
	380	829	19	5	3	0

Chanceford Township 1						
Chanceford Township 2	101	351	3	3	2	0
Chanceford Township 3	233	584	13	5	2	1

#### Representative in Congress (10th Congressional District) (Vote for 1)

Precinct	Shamaine DANIELS - D	ЕМ	Scott PERR	Y - REP	Write-in	
Carroll Township	1,	152		2,306		12
Conewago Township 1		300		1,416		1
Conewago Township 2		404		835		2
		$\neg \neg$				

#### Representative in the General Assembly (92nd Legislative District) (Vote for 1)

Precinct	Dan ALMONEY	' - DEM	Dawn KEEFE	R - REP	Write-in
Carroll Township		1,004		2,455	7

The lowest/highest pattern is seen in the above precinct report.

In 2022, York County once again displayed the same low vote total pattern for Republican Governor Candidate Doug Mastriano. All but two precincts showed the pattern. There was one precinct where US Senator Candidate Oz received one less vote than Mastriano, and another precinct where voters had to vote for two Congressional candidates. This split the vote totals in this precinct and the Congressional candidates received the lowest vote totals for that precinct. The remainder of York County precincts followed the prevailing pattern with Mastriano receiving the lowest vote totals.

To see the complete York County 2022 precinct results and observe the patterns, <u>CLICK HERE</u>. Note that York County had a different election results display in 2022.

## **BUCKS COUNTY**

Page 1 of 54
BUCKS COUNTY

Certified Returns - Municipal Level General Election, November 4, 2014 November 24, 2014

Election	Lever	Candidate	Party	Votes
Governor of Pennsylvania - Vote for	One			
Bedminster Township	1 A	Tom Corbett	REP	1383 Lowest R
Bedminster Township	1 B	Tom Wolf	DEM	921 vote total
8th Congressional District - Represe	entative in Congr	ress - Vote for One		Highest
Bedminster Township	2 A	Michael G. Fitzpatrick	REP	<b>1635</b> D vote
Bedminster Township	2 B	Kevin Strouse	DEM	676 total
10th Senatorial District - Senator in	the General Ass	embly - Vote for One		
Bedminster Township	3 A	Chuck McIlhinney	REP	1640
Bedminster Township	3 B	Steve Cickay	DEM	645
143rd Legislative District - Represen		•		1952
Bedminster Township	4 A	Marguerite Quinn	REP	1863

The lowest/highest pattern is seen in the above precinct report.

Above are the 2014 general election results from Bedminster Township, Bucks County. As was the case in this municipality, Bucks County experienced the same Republican Governor candidate low vote total pattern across the majority of their municipalities.

To see the Bucks County municipal report from 2014, CLICK HERE.

Page 7 of 304

**BUCKS COUNTY** 

# Certified Election Returns by District General Election, November 6, 2018

November 16, 2018

Election	Button	Candidate	Party	Votes
BENSALEM TOWNSHIP REFERENDUM	Button	Candidate	Faity	Votes
			Yes	551
Bensalem Twp Lower East 5	1 Y			
Bensalem Twp Lower East 5	1 N		No	460
US Senate United States Senator Vote Fo	or: 1			
Bensalem Twp Lower East 5	1 A	Casey, Jr., Bob	Democratic	743
Bensalem Twp Lower East 5	1 B	Barletta, Lou	Republican	646
Bensalem Twp Lower East 5	1 C	Gale, Neal	Green	10
Bensalem Twp Lower East 5	1 D	Kerns, Jr., Dale R.	Libertarian	13
Pennsylvania Governor Vote For: 1				
Bensalem Twp Lower East 5	2 A	Wolf, Tom	Democratic	787
Bensalem Twp Lower East 5	2 B	Wagner, Scott R.	Republican	607
Bensalem Twp Lower East 5	2 C	Glover, Paul	Green	7
Bensalem Twp Lower East 5	2 D	Krawchuk, Ken V.	Libertarian	17
US Congress Representative in Congres	s Vote F	or: 1		
Bensalem Twp Lower East 5	3 A	Wallace, Scott	Democratic	567
Bensalem Twp Lower East 5	3 B	Fitzpatrick, Brian	Republican	848
6th Senatorial District Senator in the Ger	neral Ass	embly Vote For: 1		
Bensalem Twp Lower East 5	4 A	Davis, Tina	Democratic	554
Bensalem Twp Lower East 5	4 B	Tomlinson, Robert Tommy	Republican	859
18th Legislative District Representative i	n the Ge	neral Assembly Vote For: 1		
Bensalem Twp Lower East 5	5 A	Lamb, Jimmy	Democratic	427
Bensalem Twp Lower East 5	5 B	DiGirolamo, Gene	Republican	987

The lowest/highest pattern is seen in the above precinct report.

In 2018, The majority of Bucks County precincts gave Governor candidate Scott Wagner the lowest Republican vote total.

In the Bensalem Township precinct above, Democrats win the Governor and US Senate race, while Republicans win the Congressional and State Representative races. Was this because many votes were taken from Mastriano and Barletta and then given to their Democrat opponents? Why does Barletta seem to repeatedly have the second lowest vote totals? The difference in vote totals between Barletta and Wagner and the other three Republican candidates is significant. Why did York County Republicans not want to vote for their US Senator and Governor candidates? The same is seen with the Democrat candidates. Casey and Wolf's totals are significantly higher than the other Democrat candidates.

To see the complete 2018 Bucks County precinct results, <u>CLICK HERE</u>.

Bedmi	nster Twp Ea	st	
☐ Bedminster Twp East - UNITED STATES SEN	ATOR		
John Fetterman (Dem)	868	41.47%	
Mehmet Oz (Rep)	1,172	56.00%	
Erik Gerhardt (Lib)	27	1.29%	
Richard L. Weiss (Green Party)	15	0.72%	
■ Daniel Wassmer (Key)	8	0.38%	
Write-in (Nonpart)	3	0.14%	
☐ Bedminster Twp East - GOVERNOR AND LIE	UTENANT G	OVERNOR	
Josh Shapiro/Austin Davis (Dem)	997	47.54%	
Douglas V. Mastriano/Carrie Lewis DelRosso (Rep)	1,068	50.93%	
Matt Hackenburg/Tim McMaster (Lib)	17	0.81%	
Christina DiGiulio/Michael Bagdes- Canning (Green Party)	9	0.43%	
Joe Soloski/Nicole Shultz (Key)	6	0.29%	
Write-in (Nonpart)	0	0.00%	
☐ Bedminster Twp East - REPRESENTATIVE IN	CONGRESS		
Ashley Ehasz (Dem)	741	35.57%	
■ Brian Fitzpatrick (Rep)	1,316	63.18%	
Write-in (Nonpart)	26	1.25%	
☐ Bedminster Twp East - SENATOR IN THE GEI	NERAL ASSE	MBLY 16th	
Mark Pinsley (Dem)	836	40.17%	
Jarrett Coleman (Rep)	1,244	59.78%	
Write-in (Nonpart)	1	0.05%	
☐ Bedminster Twp East - REPRESENTATIVE IN	THE GENERA	AL ASSEMB	SLY 143rd
Gwen Stoltz (Dem)	837	39.99%	
Shelby Labs (Rep)	1,256	60.01%	
Write-in (Nonpart)	0	0.00%	

As shown in the Bedminster precinct above, **all precincts** in Bucks County had Governor Candidate Mastriano earning the lowest number of Republican votes in 2022. The lowest/highest pattern is also seen in the above precinct report. To see the complete 2022 precinct results, <u>CLICK HERE</u>.

## **MONTGOMERY COUNTY**

# 2014 General Election November 4, 2014 Subdivision Report Montgomery County, Pennsylvania Official Report

## Collegeville

legistration & Turnout			3,161		
Cartridge Turnout			1,338	42.33%	
Absentee Turnout			62	1.96%	
		Total	1,400	44.29%	
Governor	(3)		3/3	100.00%	► Lowest R Tota
Rep - Tom Corbett/Jim Cawley			626	44.97%	Lowest R Tota
Dem - Tom Wolf/Mike Stack			758	54.45%	Highest D Tota
Write-In			8	0.57%	r Highest D Tota
NP - Ken Krawchuk			0	0.00%	
		Total	1,392	100.00%	
Representative in Congress District 6	(3)		3/3	100.00%	
Rep - Ryan Costello			711	51.71%	
Dem - Manan Trivedi			662	48.15%	
Write-In			2	0.15%	
		Total	1,375	100.00%	
enator in the General Assembly District 44	(3)		3/3	100.00%	
Rep - John C. Rafferty, Jr.			818	59.19%	
Dem - Kathi Cozzone			563	40.74%	
Write-In			1	0.07%	
		Total	1,382	100.00%	
Representative in the General Assembly Dist. 150	(3)		3/3	100.00%	
Rep - Mike Vereb			865	62.64%	
Dem - David C. McKenzie III			515	37.29%	
Write-In			1	0.07%	
		Total	1,381	100.00%	

The lowest/highest pattern is seen in the above precinct report.

In 2014, the lowest vote total pattern appears in the majority of Montgomery County subdivisions, as seen below in Collegeville. To see the complete Montgomery County 2014 Archive, <u>CLICK HERE</u>.

#### 2018 GENERAL ELECTION

### November 6, 2018

## Subdivision Report Montgomery County, Pennsylvania

### Official Report

#### Cheltenham

Registration & Turnout		27,011	
Cartridge Turnout		18,274	67.65%
Absentee Turnout		743	2.75%
	Total	19,017	70.409
nited States Senator		26/26	100.00%
Dem - BOB CASEY JR		16,389	86.85%
Rep - LOU BARLETTA		2,253	11.949
Grn - NEAL GALE		115	0.619
Lib - DALE R KERNS JR		110	0.589
Write-In		4	0.029
	Total	18,871	100.00
overnor/Lt. Governor		26/26	100.009
Dem - TOM WOLF/JOHN FETTERMAN		16,557	87.78
Rep - SCOTT R WAGNER/JEFF BARTOS		2,121	11.249
Grn - PAUL GLOVER/JOCOLYN BOWSER-BOSTICK		90	0.48
Lib - KEN V KRAWCHUK/KATHLEEN S SMITH		88	0.47
Write-In		6	0.03
	Total	18,862	100.00
epresentative in Congress District 4		26/26	100.009
Dem - MADELEINE DEAN		16,421	87.199
Rep - DAN DAVID		2,400	12.74
Write-In		13	0.07
	Total	18,834	100.00
enator in the General Assembly District 4		26/26	100.00
Dem - ART HAYWOOD		16,299	86.86
Rep - RON HOLT		2,460	13.119
Write-In		6	0.03
	Total	18,765	100.00
epresentative in the General Assembly Dist. 154		26/26	100.00
Dem - STEVE MCCARTER		16,322	86.85
Rep - KATHY GARRY BOWERS		2,462	13.10
Write-In		10	0.05
	Total	18,794	100.00
hoose not to Vote		26/26	100.009
NP - No Vote		80	100.009
	Total	80	100.009

Above is the 2018 Montgomery County subdivision report which again shows the lowest/highest pattern. To see the 2018 election archives for Montgomery County, <u>CLICK HERE</u>. The Republican Governor candidate lowest vote total pattern happened in the majority of subdivisions.

Moving ahead to 2022, Montgomery County displayed the same patterns, but due to time constraints, the majority of precinct results were unable to be analyzed completely. Below are results from Lower Merion 8-4 precinct:

Precinct	JOHN FETTERMAN (DEM)	MEHMET OZ (REP)
Lower Merion 8-4		
Election Day	415	108
Mail-in	201	22
Provisional	5	0
Total	621	130

Precinct	JOSH SHAPIRO AND AUSTIN DAVIS (DEM)	DOUGLAS V MASTRIANO AND CARRIE LEWIS DELROSSO (REP)		
Lower Merion 8-4				
Election Day	450	78		
Mail-in	203	15		
Provisional	5	0		
Total	658	93		

Precinct	TIM BRIGGS (DEM)	NANCY PRICE (REP)	Precinct	MARY GAY SCANLON (DEM)	DAVID GALLUCH (REP)
Lower Merion 8-1			Lower Merion 8-1		
Election Day	271	87	Election Day	276	85
Mail-in	135	8	Mail-in	137	11
Provisional	3	0	Provisional	4	0
Total	409	95	Total	417	96
Lower Merion 8-2			Lower Merion 8-2		
Election Day	281	97	Election Day	289	91
Mail-in	170	24	Mail-in	176	20
Provisional	5	1	Provisional	5	1
Total	456	122	Total	470	112
Lower Merion 8-3			Lower Merion 8-3		
Election Day	399	101	Election Day	400	105
Mail-in	300	16	Mail-in	301	21
Provisional	1	0	Provisional	1	0
Total	700	117	Total	702	126
Lower Merion 8-4			Lower Merion 8-4		
Election Day	423	103	Election Day	424	110
Mail-in	199	20	Mail-in	199	24
Provisional	5	0	Provisional	5	0
Total	627	123	Total	628	134

The lowest/highest pattern is seen in the above precinct report. To see the 2022 Montgomery County precinct results, <u>CLICK HERE</u>.

## **DELAWARE COUNTY**

#### Delaware County, Pennsylvania Official General Election 2014 Results for Nether Providence Township

Machines Reported : 53 of 53
Results are posted as received from machine totals,
Absentee, Provisional, and Remote Military votes



#### Click here for Another Municipal Race

	Nether Providence Township	County Wide
Tom CORBETT Jim CAWLEY	2,055	Lowest R Total 71,180
Tom WOLF Mike STACK	3,663	) Highest D total 110,934
Write In	8	141
	Nether Providence Township	County Wide
Megan RATH	2,234	10,601
Robert A. BRADY	3,419	36,053
Write In	2	11
	Nether Providence Township	County Wide
	Todas Fortasass Tomasas	County That
Joe HACKETT	2,641	12,916
Leanne KRUEGER-BRANEKY	3,048	10,176
	1	8

The lowest/highest pattern is seen in the above precinct report.

In 2014, the majority of municipalities in Delaware County had Tom Corbett receiving the lowest total votes of all Republican candidates. The example above is from the Nether Providence Township.

To see the complete Delaware County 2014 municipality report, CLICK HERE.

# Delaware County, Pennsylvania Official General Election 2018 Results for Chadds Ford Township Machines Reported: 8 of 8 Results are posted as received from machine totals, Absentee, Provisional, and Remote Military votes



#### Click here for Another Municipal Race

		Chadds Ford Township		County Wide
Bob CASEY JR	Г	1,082		163,216
Box GAGET GIA		1,002		100,210
Lou BARLETTA		930		84,423
Neal GALE		14	$\overline{}$	1,313
				,
Dale R. KERNS JR		18		2,050
Write In			Т	61
		Chadds Ford Township		County Wide
T., WOLF				
Tom WOLF John FETTERMAN		1,130	<u>D</u>	167,211
Scott R. WAGNER				
Jeff BARTOS		882	<u>ر</u>	80,576
Paul GLOVER Jocolyn BOWSER-BOSTICK		5	Τ	1,076
Jocolyn BOWSER-BOSTICK				1,070
Ken V. KRAWCHUK Kathleen S. SMITH		23		1,780
Raulieen S. Swith				
Write In			<u> </u>	73
Write In		Chadds Ford Township		County Wide
	ANLON		022	County Wide
Mary Gay SC.	ANLON		022	
Mary Gay SC	ANLON earl KIM	1,	022	County Wide
Mary Gay SC.	earl KIM	1,		County Wide 154,477
Mary Gay SC	earl KIM	1,		County Wide 154,477
Mary Gay SC.	DIDATE	1,		County Wide 154,477
Mary Gay SC. Pe  NO CANI	DIDATE	1,		County Wide  154,477  94,817
Mary Gay SC. Pe  NO CANI	DIDATE	1,		County Wide 154,477
Mary Gay SC. Pe  NO CANI	DIDATE	1,		County Wide  154,477  94,817
Mary Gay SC.  Pe  NO CANI  NO CANI	DIDATE DIDATE Write In	Chadds Ford Township	011	County Wide  154,477  94,817  56  County Wide
Mary Gay SC. Pe  NO CANI	DIDATE DIDATE Write In	Chadds Ford Township		County Wide  154,477  94,817
Mary Gay SC.  Pe  NO CANI  NO CANI  Mary Gay SC.	DIDATE DIDATE Write In	Chadds Ford Township	011	County Wide  154,477  94,817  56  County Wide
Mary Gay SC.  Pe  NO CANI  NO CANI  Mary Gay SC.	DIDATE  DIDATE  Write In  ANLON	Chadds Ford Township	011	County Wide  154,477  94,817  56  County Wide  100,387
Mary Gay SC.  Pe  NO CANI  NO CANI  Mary Gay SC.	DIDATE  DIDATE  Write In  ANLON	Chadds Ford Township	011	County Wide  154,477  94,817  56  County Wide
Mary Gay SC.  Pe  NO CANI  NO CANI  Mary Gay SC.	DIDATE  DIDATE  Write In  ANLON  earl KIM	Chadds Ford Township	011	County Wide  154,477  94,817  56  County Wide  100,387
Mary Gay SC.  Pe  NO CANI  NO CANI  Mary Gay SC.  Brianna JOH  Sandra Teresa	DIDATE  DIDATE  Write In  ANLON  earl KIM	Chadds Ford Township	011	County Wide  154,477  94,817  56  County Wide  100,387  81,688

	Chadds Ford Township		County Wide
	<u> </u>		
Anton ANDREW		1,000	9,047
Stephen BARRAR		1,041	11,600
NO CANDIDATE			
NO CANDIDATE			
Write In		1	9

The lowest/highest pattern is seen in the above precinct report.

The same is witnessed for Delaware County in 2018 – the majority of municipalities experienced the lowest vote total pattern, this time with Republican Governor candidate Scott Wagner. Some municipalities had the lowest vote total go to US Senator Candidate Lou Barletta, or there was a tie between Wagner and Barletta.

To see the complete 2018 Delaware County municipality results, <u>CLICK HERE</u>.

## **HTML Precinct Results**

022 Conoral Flortion

Run Time 9:42 AM Run Date 11/28/2022

#### Delaware County, Pennsylvania

General Election

11/8/2022

### Official Results

Registered Voters
252909 of 415184 = 60.91%
Precincts Reporting

AST			

1,574 of 2,496 registered voters = 63.06%

United States Senator -	(Vote for One)								
Choice	Party	Election D	ay Voting	By Ma	il Voting	Provisiona	al Voting		Total
(11) John Fetterman	DEM	473	40.88%	303	77.69%	9	90.00%	785	50.42%
(12) Mehmet Oz	REP	646	55.83%	64	16.41%	1	10.00%	711	45.66%
(13) Erik Gerhardt	LIB	26	2.25%	15	3.85%	0	0.00%	41	2.63%
(14) Richard L. Weiss	GRN	4	0.35%	6	1.54%	0	0.00%	10	0.64%
(15) Daniel Wassmer	KEY	8	0.69%	2	0.51%	0	0.00%	10	0.64%
	Cast Votes:	1,157	100.00%	390	100.00%	10	100.00%	1,557	100.00%
	Write-in Votes:	2		0		0		2	

Governor and Lieutenant Go	vernor - (Vo	ote for candi	idates of	one party)					
Choice	Party	Election Day	y Voting	By Ma	il Voting	Provisiona	al Voting		Total
(21) Josh Shapiro Austin Davis	DEM	549	47.25%	349	88.35%	9	90.00%	907	57.88%
(22) Douglas V. Mastriano Carrie Lewis DelRosso	REP	594	51.12%	40	10.13%	1	10.00%	635	40.52%
(23) Matt Hackenburg Tim McMaster	LIB	10	0.86%	4	1.01%	0	0.00%	14	0.89%
(24) Christina DiGiulio Michael Bagdes- Canning	GRN	6	0.52%	1	0.25%	0	0.00%	7	0.45%
(25) Joe Soloski Nicole Shultz	KEY	3	0.26%	1	0.25%	0	0.00%	4	0.26%
	Cast Votes:	1,162	100.00%	395	100.00%	10	100.00%	1,567	100.00%
	Write-in Votes:	1		0		0		1	

Representative in Cong	ress 5th District -	(Vote for O	ne)						
Choice	Party	Election Da	y Voting	By Ma	il Voting	Provisiona	al Voting		Total
(31) Mary Gay Scanlon	DEM	458	39.76%	325	82.70%	8	80.00%	791	50.87%
(32) David Galluch	REP	694	60.24%	68	17.30%	2	20.00%	764	49.13%
	Cast Votes:	1,152	100.00%	393	100.00%	10	100.00%	1,555	100.00%
	Write-in Votes:	1		0		0		1	

Representative in the	General Assembly 1	l61st Distri	ct - (Vote	for One)					
Choice	Party	Election Da	y Voting	By Ma	il Voting	Provision	al Voting		Total
(51) Leanne Krueger	DEM	468	40.34%	329	83.29%	8	88.89%	805	51.47%
(52) Ed Mongelluzzo	REP	692	59.66%	66	16.71%	1	11.11%	759	48.53%
	Cast Votes:	1,160	100.00%	395	100.00%	9	100.00%	1,564	100.00%
	Write-in Votes:	1		0		0		1	

The lowest/highest pattern is seen in the above precinct report.

In 2022 the majority of Delaware County precincts experience the Republican Governor candidate lowest vote total pattern yet again. To see the complete 2022 Delaware County election precinct report, <u>CLICK HERE</u>.

## **LEBANON COUNTY**

PRECINCT REPORT	LEBANON COUNTY, PENNSYLVANIA OFFICIAL RESULTS GENERAL ELECTION NOVEMBER 4, 2014
RUN DATE:11/13/14 09:58 AM  0005 LEBANON 2ND WARD WEST	
VOTES	S PERCENT
REGISTERED VOTERS - TOTAL	
STRAIGHT PARTY	
	61 69.10 72 30.90
McAteer for House (MFH) 0	l curettrate total of all Depublican
	Lowest vote total of all Republican candidates in this precinct.
GOVERNOR AND LIEUTENANT GOVERNOR Vote for not more than 1	Candidates in this product.
CORBETT / CAWLEY (REP)	18 56.68
WOLF / STACK (DEM)	
WRITE-IN	3 49
	Highest vote total of all Democrat candidates in this precinct.
REPRESENTATIVE IN CONGRESS 6TH DISTRICT	candidates in this precinct.
Vote for not more than 1	,
RYAN COSTELLO (REP)	
MANAN TRIVEDI (DEM)	0 35.41 4 .67
marie and a second seco	4 .07
SENATOR IN THE GENERAL ASSEMBLY 48TH DISTRICT Vote for not more than 1	
MIKE FOLMER (REP)	8 98.03
WRITE-IN	
REPRESENTATIVE IN THE GENERAL ASSEMBLY 101ST DISTRI	RICT
Vote for not more than 1	
MAUREE GINGRICH (REP)	
PATRICIA K. STEPHENS (DEM) 190	
WRITE-IN 29	9 4.75

In 2014, all Lebanon County precincts gave Tom Wolf the highest number of votes for all Democrat candidates. The majority of precincts gave Tom Corbett the lowest number of votes of all Republican candidates. See the results above from the 2<sup>nd</sup> Ward West precinct. The race for Representative in the General Assembly 102<sup>nd</sup> District had three people running, which broke up the vote totals, making all three of their scores generally lower. This disrupted the lowest vote total Republican Governor candidate pattern.

For the complete 2014 Lebanon County election archives, <u>CLICK HERE</u>. The above precinct report shows the lowest/highest pattern.

VOTER TURNOUT - TOTAL						72.54			
STRAIGHT PARTY Vote for not more than Democratic (DEM) Republican (REP) . Green (GRN) Libertarian (LIB)	: :	: :	:			38.10 61.55 .14 .20		36 36 0	0 0 0
UNITED STATES SENATOR Vote for not more than BOB CASEY, JR (DEM) . LOU BARLETTA (REP) . NEAL GALE (GRN) . DALE R. KERNS, JR. (LI WRITE-IN	  B) .		-		1,137 1,402 8 20 0	44.29 54.62 .31 .78	1,065 1,343 8 19	72 59 0 1	0 0 0 0
GOVERNOR AND LIEUTENANT Vote for not more than WOLF / FETTERMAN (DEM) WAGNER / BARTOS (REP) GLOVER / BOWSER-BOSTIC KRAWCHUK / SMITH (LIB) WRITE-IN	1  K (GRN				1,248 1,296 5 23 3	48.47 50.33 .19 .89	1,174 1,243 5 22 2	74 53 0 1	0 0 0 0
REPRESENTATIVE IN CONGR Vote for not more than DENNY WOLFF (DEM) DAN MEUSER (REP) WRITE-IN	1				1,076 1,484	42.03 57.97	1,010 1,420 0	66 64 0	0 0 0
SENATOR IN THE GENERAL Vote for not more than LOIS HERR (DEM) MIKE FOLMER (REP)	1	: :	TH DI	STRIC	955 1,609 2	37.22 62.70 .08	901 1,536 2	54 73 0	0 0
REPRESENTATIVE IN THE G Vote for not more than CESAR LIRIANO (DEM) . FRANK RYAN (REP) WRITE-IN	1	ASSEN	MBLY	10187	886 1,675	34.56 65.33 .12	837 1,596 3	49 79 0	0 0 0

The lowest/highest pattern is seen in the above precinct report.

Above are the 2018 results from the Cornwall Borough precinct. The majority of Lebanon precincts experienced the same lowest vote total pattern seen in other counties. There were six precincts that had a different candidate receive the lowest vote total, usually the Republican US Senator candidate Lou Barletta. To see the complete 2018 Lebanon County precinct results, <u>CLICK HERE</u>.

#### CORNWALL NORTH

Statistics	TOTAL	Election Day	Mail in/Absent ee	
Registered Voters - Total	0			
Ballots Cast - Total	1,670	1,254	412	4
Ballots Cast - Blank	0	0	0	0
Voter Turnout - Total	0.00%			

#### UNITED STATES SENATOR

Vote For 1

	TOTAL	Election	Mail	Provision
		Day	in/Absent ee	al
DEM JOHN FETTERMAN	673	379	294	0
REP MEHMET OZ	939	831	104	4
LIB ERIK GERHARDT	28	25	3	0
GRN RICHARD L. WEISS	8	4	4	0
KEY DANIEL WASSMER	11	7	4	0
Write-In Totals	1	1	0	0

#### **GOVERNOR AND LIEUTENANT GOVERNOR**

Vote For 1

	TOTAL	Election Day	Mail in/Absent	Provision al
			ee	
DEM JOSH SHAPIRO	789	469	320	0
REP DOUGLAS V. MASTRIANO	854	766	84	4
LIB MATT HACKENBURG	14	12	2	0
GRN CHRISTINA DIGIULIO	3	1	2	0
KEY JOE SOLOSKI	5	3	2	0
Write-In Totals	0	0	0	0

#### REPRESENTATIVE IN CONGRESS 9TH DISTRICT

Vote For 1

	TOTAL	Election Day	Mail in/Absent	Provisior a	
			ee		
DEM AMANDA R. WALDMAN	620	342	278	0	
REP DAN MEUSER	1,024	893	127	4	
Write-In Totals	1	0	1	0	

### SENATOR IN THE GENERAL ASSEMBLY 48TH DISTRICT

Vote For 1

	TOTAL	Election Day	Mail in/Absent ee	Provisior a
DEM CALVIN CLEMENTS	607	336	271	0
REP CHRIS GEBHARD	1,040	903	134	3
Write-In Totals	0	0	0	0

## CORNWALL NORTH

## REPRESENTATIVE IN THE GENERAL ASSEMBLY 101ST

Vote For 1

	TOTAL	Election Day	in/Absent	Provision al
DEM CATHERINE MILLER	638	360	ee 278	0
REP JOHN SCHLEGEL	1,013	881	128	4
Write-In Totals	3	3	0	0

The lowest/highest pattern is seen in the above precinct report.

The Republican Governor candidate lowest vote total pattern continues into 2022 as seen above in the Cornwall North precinct. To see the complete 2022 precinct results for Lebanon County, <u>CLICK HERE</u>. **All precincts except for one** had the lowest vote total pattern.

## **CENTRE COUNTY**

	CENTRE COUNTY, PENNSYLVANIA GENERAL ELECTION NOVEMBER 4, 2014	A OFFICIAL
BALLOTS CAST -	ON PROPER VOTES PERCENT OTERS - TOTAL 785 - TOTAL 397 OT - TOTAL 50.57	
TOM WOLF (DEN	MORE THAN 1 REP)	Lowest vote total of all Republican candidates in this precinct.  Highest vote total of all Democrat candidates in this precinct.
VOTE FOR NOT M GLENN GT THOM KERITH STRANC	TE IN CONGRESS 5TH CONGRESSION MORE THAN 1 MPSON (REP)	
VOTE FOR NOT M JACOB D CORMA	E GENERAL ASSEMBLY 34TH SENATION OF THAN 1 AN III (REP)	TORIAL
VOTE FOR NOT M RICH IRVIN (REP	P)	T LEGISLATIVE

The lowest/highest pattern is seen in the above precinct report.

In 2014, **all Centre County precincts except for one** gave Corbett the lowest Republican vote total. Rich Irvin, the Republican candidate who ran for the Representative in the General Assembly 81<sup>st</sup> District, received lower votes in his precinct. In another precinct Irvin tied with Corbett for the lowest vote total.

Above are the 2014 results from the Halfmoon Proper precinct. To see the complete 2014 Centre County election archive, <u>CLICK HERE</u>.

```
RUN DATE:11/29/18 GENERAL ELECTION
RUN TIME:04:03 AM NOVEMBER 6, 2018
    0042 42 COLLEGE SOUTH
                     VOTES PERCENT
    REGISTERED VOTERS - TOTAL . . . . . . 2039
    BALLOTS CAST - TOTAL. . . . . . . . 1434
    VOTER TURNOUT - TOTAL . . . . . . .
    STRAIGHT PARTY
    VOTE FOR NOT MORE THAN 1
    DEMOCRATIC (DEM) . . . . . . . . .
                                448 54.90
    . . . . . . . . 1 .12
    GREEN (GRN). .
    LIBERTARIAN (LIB). . . . . . . .
    UNITED STATES SENATOR
    VOTE FOR NOT MORE THAN 1
    BOB CASEY JR (DEM) . . . . . . . . 810 57.16
    LOU BARLETTA (REP) . . . . . . . . 585 41.28
    DALE R KERNS JR (LIB) . . . . . . . . 10 .71
    WRITE-IN. . . . . . . . . . 0
    GOVERNOR AND LIEUTENANT GOVERNOR
    VOTE FOR NOT MORE THAN 1
    PAUL GLOVER (GRN). . . . . . . . .
                                   .42
    KEN V KRAWCHUK (LIB). . . . .
                            . . . . 17 1.19
    WRITE-IN. . . . . . . . . . . . 0
    REPRESENTATIVE IN CONGRESS 12TH CONGRESSIONAL
    VOTE FOR NOT MORE THAN 1
    MARC FRIEDENBERG (DEM) . . . . . . . . 808
TOM MARINO (REP) . . . . . . . . 619 43.38
    WRITE-IN. . . . . . . . . . 0
    SENATOR IN THE GENERAL ASSEMBLY 34TH SENATORIAL
    VOTE FOR NOT MORE THAN 1
    JACOB D CORMAN III (REP) . . . . . . . 652 45.79
    WRITE-IN. . . . . . . . . . . . . .
    REPRESENTATIVE IN THE GENERAL ASSEMBLY 171ST LEGISLATIVE
    VOTE FOR NOT MORE THAN 1
    KERRY A BENNINGHOFF (REP) . . . . . 699 49.12
```

The lowest/highest pattern is seen in the above precinct report.

In the 2018 election, Republican Governor candidate Scott Wagner and US Senate candidate Lou Barletta went back and forth for the lowest vote totals across Centre County precincts. On some occasions they tied each other. This back-and-forth result occurred in the majority of Centre County precincts.

The 2018 results shown above are from the College South precinct. To see the complete 2018 precinct results for Centre County, <u>CLICK HERE</u>.

Centre County

## 24 STATE COLLEGE EAST 1 - PSU

Statistics	TOTAL	Election Day	Absentee /Mail-In	Provision al
Registered Voters - Total	8,762			
Ballots Cast - Total	1,320	1,205	93	22
Ballots Cast - Blank	0	0	0	0
Voter Turnout - Total	15.07%			

#### UNITED STATES SENATOR

Vote For 1

	TOTAL	Election Day	Absentee /Mail-In	Provision al
DEM JOHN FETTERMAN	1,068	966	83	19
REP MEHMET OZ	224	213	8	3
LIB ERIK GERHARDT	12	12	0	0
GRN RICHARD L WEISS	9	8	1	0
KEY DANIEL WASSMER	3	3	0	0
Write-In Totals	2	2	0	0
Total Votes Cast	1,318	1,204	92	22

#### **GOVERNOR & LIEUTENANT GOVERNOR**

Vote For 1

	TOTAL	Election Day	Absentee /Mail-In	Provision al
DEM JOSH SHAPIRO	1,110	1,010	81	19
REP DOUGLAS V MASTRIANO	177	169	5	3
LIB MATT HACKENBURG	11	10	1	0
GRN CHRISTINA DIGIULIO	11	9	2	0
KEY JOE SOLOSKI	3	3	0	0
Write-In Totals	3	2	1	0
Total Votes Cast	1,315	1,203	90	22

### REPRESENTATIVE IN CONGRESS 15th CONGRESSIONAL

Vote For 1

	TOTAL	Election Day	Absentee /Mail-In	Provision al
DEM MIKE MOLESEVICH	1,053	951 <sup>°</sup>	83	19
REP GLENN GT THOMPSON	247	235	9	3
Write-In Totals	4	4	0	0
Total Votes Cast	1,304	1,190	92	22

#### REPRESENTATIVE IN THE GENERAL ASSEMBLY 82nd LEGISLATIVE

Vote For 1

	TOTAL	Election Day	Absentee /Mail-In	Provision al
DEM PAUL TAKAC	1,040	947	79	14
REP JUSTIN V BEHRENS	234	223	8	3
Write-In Totals	5	5	0	0
Total Votes Cast	1,279	1,175	87	17

The lowest/highest pattern is seen in the above precinct report.

In 2022, the Republican Governor candidate lowest vote total pattern returns to the majority of Centre County precincts, as seen above in State College East 1 precinct. To see the complete 2022 Centre County precinct report, <u>CLICK HERE</u>.

## **CUMBERLAND COUNTY**

PREC REPORT-GROUP DETAIL	Repo	rt EL30A Page 0047-01		
Run Date:11/10/14 10:42 AM	November 4, 20			
0047 LOWER ALLEN 2	VOTES % ELECT:	ON DAY ABSENTEE	PROVISIONAL MILIT	ARY
REGISTERED VOTERS - TOTAL	2,500 1,371 54.84	1,328 43	0	0
STRAIGHT PARTY VOTE FOR NOT MORE THAN 1				
REPUBLICAN (REP)	544 83.18	519 25	0	0
DEMOCRATIC (DEM)	110 16.82	108 2	0	0
GOVERNOR .		st vote total of all Rodates in this precin	•	
VOTE FOR NOT MORE THAN 1				
	879 64.73	844 35	0	0
TOM WOLF (DEM)	475 34.98	468 7	0	0
WRITE-IN	4 .29	4 0	0	0
	Highe	est vote total of all D	emocrat	
REPRESENTATIVE IN CONGRESS 4TH DISTRICT VOTE FOR NOT MORE THAN 1		dates in this precin		
SCOTT PERRY (REP)	1.160 86.83	1,120 40	0	0
LINDA DELIAH THOMPSON (DEM)	162 12.13	160 2	0	0
WRITE-IN	14 1.05	14 0	0	0
REPRESENTATIVE IN THE GENERAL ASSEMBLY 8 88TH REPRESENTATIVE DISTRICT	14 1.05	14 0	U	U
VOTE FOR NOT MORE THAN 1	1 102 07 77	1 144 20	٥	. 0
	1,183 97.77	1,144 39	0	0
WRITE-IN	27 2.23	27 0	0	0

The lowest/highest pattern is seen in the above precinct report.

**In 2014, all Cumberland County precincts** gave Republican Governor candidate Tom Corbett the lowest Republican vote total. In many precincts his vote total was significantly lower.

In this Lower Allen 2 precinct, notice how much lower Tom Corbett's vote total was than the other Republican candidates. He is 281 votes lower than Congressional Candidate Scott Perry.

To see the complete 2014 Cumberland County election archives, CLICK HERE.

PREC REPORT-GROUP DETAIL RUN DATE:11/13/18 01:42 PM			REPORT-EL30A PAGE 0016-01
0016 DICKINSON NORTH TOTAL VOTES	% ELECTION DAY	ABSENTEE PROVISIONAL	MILITARY FEDERAL
REGISTERED VOTERS - TOTAL 2,895 BALLOTS CAST - TOTAL	1,765 65.18	118 1	2 1
STRAIGHT PARTY VOTE FOR NOT MORE THAN 1 DEMOCRATIC (DEM)	32.30 359 67.12 747 .08 1 .50 6	25 0 51 0 0 0	0 0 0 0 0 0
UNITED STATES SENATOR  VOTE FOR NOT MORE THAN 1  BOB CASEY JR (DEM)	37.02 650 61.59 1,078 .37 7 .91 15 .11 2	41 0 73 1 0 0 2 0 0 0	1 1 1 1 0 0 0 0 0 0 0 0
GOVERNOR  VOTE FOR NOT MORE THAN 1  TOM WOLF (DEM)	2 41.89 739 2 56.46 986 .53 9 .96 18 .16 2	43 1 72 0 1 0 0 0	2 0 0 0 0 0 0 0 0 0
REPRESENTATIVE IN CONGRESS 13TH DISTRICT VOTE FOR NOT MORE THAN 1 BRENT OTTAWAY (DEM)	34.48 596 65.15 1,144 .38 7	45 0 70 0 0 0	1 1 1 0 0 0
REPRESENTATIVE IN THE GENERAL ASSEMBLY  199TH REPRESENTATIVE DISTRICT  VOTE FOR NOT MORE THAN 1  SHERWOOD MCGINNIS (DEM)	32.11 562 66.03 1,158 1.81 34 .05 1	39 0 78 1 0 0	1 0 1 0 0 0

The lowest/highest pattern is seen in the above precinct report.

In 2018, Cumberland County had the majority of their precincts give Republican Governor Candidate Wagner the lowest amount of Republican votes.

Above are the 2018 results from the Dickenson North precinct. To see the complete 2018 Cumberland County precinct results, <u>CLICK HERE</u>.

In 2022, the majority of Cumberland County precincts gave Republican Governor candidate Mastriano the lowest vote total. Below are the 2022 results from the Camp Hill 2 precinct:

#### **Cumberland County**

#### **CAMP HILL 2**

STATISTICS				
	TOTAL	Election Day	Mail	Provisional
Registered Voters - Total	1,395			
Ballots Cast - Total	1,029	767	259	3
Voter Turnout - Total	73.76%			

### **UNITED STATES SENATOR**

Vote For 1

	тот	AL	Election Day	Mail	Provisional
DEM JOHN FETTERMAN		583	378	202	3
REP MEHMET OZ		421	373	48	0
LIB ERIK GERHARDT		14	11	3	0
GRN RICHARD L WEISS		2	0	2	0
KEY DANIEL WASSMER		3	2	1	0
Write-In Totals		3	1	2	0

#### **GOVERNOR AND LIEUTENANT GOVERNOR**

Vote For 1

	TOTAL	Election Day	Mail	Provisional
DEM JOSH SHAPIRO	663	446	214	3
REP DOUGLAS V MASTRIANO	338	303	35	0
LIB MATT HACKENBURG	8	6	2	0
GRN CHRISTINA DIGIULIO	6	3	3	0
KEY JOE SOLOSKI	3	2	1	0
Write-In Totals	0	0	0	0

#### CAMP HILL 2

## REPRESENTATIVE IN CONGRESS 10TH DISTRICT

Vote For 1

	тота	L.	Election Day	Mail	Provisional
DEM SHAMAINE DANIELS		591	383	205	3
REP SCOTT PERRY		430	377	53	0
Write-In Totals		1	1	0	0

#### SENATOR IN THE GENERAL ASSEMBLY 34TH DISTRICT

Vote For 1

	тота	L	Election Day	Mail	Provisional
DEM JIM MASSEY		541	355	183	3
REP GREG ROTHMAN		475	404	71	0
Write-In Totals		1	1	0	0

# REPRESENTATIVE IN THE GENERAL ASSEMBLY 103RD DISTRICT

	TOTAL		Election Day	Mail	Provisional
DEM PATTY KIM		600	395	202	3
REP DAVID D BUELL	-	416	364	52	0
Write-In Totals		2	2	0	0

To see the 2022 Cumberland County precinct reports, <u>CLICK HERE</u>. The lowest/highest pattern is seen in the above precinct report.

## **WESTMORELAND COUNTY**

PREC REPORT-GROUP DETAIL 0  Run Date:11/26/14 10:22 AM	Official Election Results General Election November 4, 2014	;		
0203 ALLEGHENY TWP - NO 1 TOTAL VOTES	% Election Day	Absentee Emerg	ency Provisional	Audit
REGISTERED VOTERS - TOTAL 2,026 BALLOTS CAST - TOTAL	931 47.14	24	0 0	0
STRAIGHT PARTY Vote for NOT MORE THAN 1 Republican (REP)	69.02 268	6	0 0	0
Democratic (DEM)	30.98 116	7	0 0	0
Total 397	384	13	0 0	0
	Lowest vote tota	al of all Republica	า	
GOVERNOR	candidates in th		'	
Vote for NOT MORE THAN 1		•		
Tom Corbett (REP)	62.33 574	15	0 0	0
Tom Wolf (DEM)	37.57 346 .11 1	9 Ø	0 0 0 0	0
Total	921	24	0 0	0
	Highest vote tot	al of all Democrat		
REPRESENTATIVE IN CONGRESS 12TH DISTRICT  Vote for NOT MORE THAN 1	candidates in th	iis precifict.		
Keith Rothfus (REP) 626	66.81 612	14	0 0	0
Erin McClelland (DEM)	33.08 300	10	0 0	0
WRITE-IN	.11 1	0	0 0	0
Total 937	913	24	0 0	0
REPRESENTATIVE IN THE GENERAL ASSEMBLY 54TH DISTRICT Vote for NOT MORE THAN 1 Eli Evankovich (REP)	75.05 691	16	0 0	0
Patrick Leyland (DEM)	24.95 227	8	0 0	0
WRITE-IN	0 918	0 24	0 0	9
10001	510	24	0	U

The lowest/highest pattern is seen in the above precinct report.

The Republican Governor candidate lowest vote total pattern is seen in many 2014 Westmoreland County precincts, but not as many as others. It was noticed in the State Representative race for the 55<sup>th</sup> District that Republican candidate Brian Panichelle had less votes than Corbett, and the Democrat candidate Joseph Petrarca had higher votes than Wolf. It was also discovered that the State Representative candidates in the 58<sup>th</sup> and 33<sup>rd</sup> districts had votes that went against the pattern. This county was not a key county for the lowest vote total pattern, but it still was present.

To see the complete 2014 Westmoreland County election archives, <u>CLICK HERE</u>.

Run Date:11/14/18 10:49 AM

3243 MONESSEN - 4-3	TOTAL VOTES	% Election Day	Absentee	Emergency	Provisional	Federal
REGISTERED VOTERS - TOTAL		n ciccion bay	Absence	Emer gency	770723201102	r cacraz
BALLOTS CAST - TOTAL		501	16	0	0	0
VOTER TURNOUT - TOTAL		59.63				
STRAIGHT PARTY						
Vote for NOT MORE THAN 1				_	_	_
Democratic (DEM)		63.36 162 36.64 95	4 1	0 0	0 0	0
Green Party (GRN)		30.04 93	0	9	0	9
Libertarian (LN)		0	0	0	0	0
Total	262	257	5	0	0	0
UNITED STATES SENATOR						
Vote for NOT MORE THAN 1						
Bob Casey Jr (DEM)		60.04 296	12	0	0	0
Lou Barletta (REP)	197	38.40 193 .19 1	4 0	0 0	0 0	0 0
Dale R Kerns Jr (LN)		1.36 7	0	0	0	9
	0	0	ø	ø	0	0
Total	513	497	16	0	0	0
GOVERNOR						
Vote for NOT MORE THAN 1						
Tom Wolf (DEM)		62.26 307	13	0	0	0
Scott R Wagner (REP)	190	36.96 187 .39 2	3 Ø	0 0	0 0	0 0
Ken V Krawchuk (LN)		.39 2	0	0	0	9
	0	0	0	0	0	0
Total	514	498	16	0	0	0
REPRESENTATIVE IN CONGRESS 14TH DISTRIC	T					
Vote for NOT MORE THAN 1	227					
Bibiana Boerio (DEM)		58.46 287 41.54 206	10 5	0 0	0 0	0
WRITE-IN	211	41.54 200	9	0	0	9
Total	508	493	15	0	0	0
SENATOR IN THE GENERAL ASSEMBLY 32ND DI	ISTRICT					
Vote for NOT MORE THAN 1						
Pam Gerard (DEM)	280	55.89 271	9	0	0	0
Pat Stefano (REP)		44.11 215	6	0	0	0
WRITE-IN	0	0 486	0 15	0 0	0	0 0
10001	501	400	15	ő	ū	0
DEDDECENTATIVE IN THE SEMENAL ASSESSMENT	FOTH DISTORE					
REPRESENTATIVE IN THE GENERAL ASSEMBLY Vote for NOT MORE THAN 1	PRINTSIKICT					
Mary Popovich (DEM)	260	50.68 248	12	0	0	0
Justin Walsh (REP)	253	49.32 249	4	0	0	0
WRITE-IN	0	0	0	0	0	0
Total	513	497	16	0	0	0

The lowest/highest pattern is seen in the above precinct report.

In 2018, Westmoreland County had many precincts with the Governor candidate receiving the lowest Republican vote total. Some precincts also showed flipping between Governor Candidate Wagner and the US Senator candidate Lou Barletta for the lowest vote total, or on some occasions they would tie. This is like Centre County.

To see the complete 2018 precinct results for Westmoreland County,  $\underline{\text{CLICK}}$  HERE.

Note: Retrieving the Westmoreland 2022 election results proved to be challenging. This election needs further investigation. To view the 2022 Westmoreland precinct results, <u>CLICK HERE</u>.

## **BEAVER COUNTY**

PRECINCT REPORT RUN DATE:11/19/14 RUN TIME:10:43 AM	BEAVER COUNTY GENERAL ELECTION OFFICIAL RESULTS COMMONWEALTH OF PENNSYLVANIA NOVEMBER 4, 2014
0401 BEAVER	BORO 1  VOTES PERCENT
BALLOTS CA	VOTERS - TOTAL
REPUBLICAN	RTY T MORE THAN 1 (REP)
Vote for NO TOM CORBET TOM WOLF (	Lowest vote total of all Republican candidates in this precinct.  T (REP)
Vote for NO KEITH ROTH ERIN MCCLE	IVE IN CONGRESS 12TH DISTRICT T MORE THAN 1 FUS (REP)
Vote for NC JIM CHRIST PAUL CAIN	IVE IN THE GEN. ASSEMBLY 15TH DISTRICT T MORE THAN 1 IANA (REP)

The lowest/highest pattern is seen in the above precinct report.

In 2014 the Republican Governor lowest vote total pattern was also present in many Beaver County precincts, as shown above in Beaver Borough 1.

One result that was unique to many Beaver County precincts was how Corbett had the lowest Republican vote totals, and a Democrat State Representative candidate running unopposed (Robert Matzie) would obtain more votes than Tom Wolf.

To see the complete 2014 Beaver County election archives, CLICK HERE.

PRECINCT REPORT BEAVER COUNTY, PENNSYLVANIA OFFICIAL REPORT RUN DATE:11/19/18 2018 GENERAL ELECTION RUN TIME:10:22 AM NOVEMBER 6, 2018

0001	DDT	MOTHS	TIJD	1

0901 BRIGHTON TWP	1									
									VOTES	PERCENT
REGISTERED VOTER	S - T(	DTAL							1076	
BALLOTS CAST - T	OTAL.								698	
VOTER TURNOUT -	TOTAL		•	•	•	•	•	•		64.87
STRAIGHT PARTY										
Vote for NOT MORE	THAN	1								
DEMOCRATIC (DEM)									128	36.68
REPUBLICAN (REP)		•	•	•	•	•	•	•	217	
CDEEN (CDN)		•	•	•	•	•	•	•	0	02.10
GREEN (GRN) LIBERTARIAN (LIB	٠	•	•	•	•	•	•	•	4	1.15
LIBERTARIAN (LIB	,	•	•	•	•	•	•	•	-	1.15
UNITED STATES SEN	ATOR									
Vote for NOT MORE	THAN	1								_
BOB CASEY JR (DE	M) .								311	44.81
LOU BARLETTA (RE	P) .								368	53.03
NEAL GALE (GRN)									6	.86
NEAL GALE (GRN) DALE R. KERNS JR	(LIB)	) .							9	1.30
WRITE-IN									0	
GOVERNOR AND LIEU			/ERI	NOR						
Vote for NOT MORE	THAN	1								
TOM WOLF/JOHN FE	TTERMA	AN (E	DEM,	).	:		•		337	48.49
TOM WOLF/JOHN FE SCOTT R. WAGNER/ PAUL GLOVER/J. B	JEFF E	3ART(	)5	(REF	")	•	•	•	342	49.21
PAUL GLOVER/J. B	OWSER-	-BOS	ICI	((	iRN)	) -	•	•	5	.72 1.58
KEN V. KRAWCHUK/									11	1.58
WRITE-IN		•	•	•	•		•	•	0	
REPRESENTATIVE IN	CONG	DECC	17	ты г	TST	TR T	т			
Vote for NOT MORE			1/		113	INT				
									292	41.89
CONOR LAMB (DEM) KEITH ROTHFUS (R	FD)	•	•	•	•	•	•	•	405	58.11
WRITE-IN		•	•	•	•	•	•	•	9	50.11
MM212-2M1 1 1		•	•	•	•	•	•	•		
REPRESENTATIVE IN			AS:	SEME	BLY	151	Ή	DIS	TRICT	
Vote for NOT MORE										,
TERRI MITKO (DEM										
	)								285	40.89
JOSHUA D. KAÌL ( WRITE-IN	REP).					:		:		

The lowest/highest pattern is seen in the above precinct report.

In 2018, Beaver County had many precincts gave Republican Governor candidate Scott Wagner the lowest Republican vote totals. There were also a number of precincts where US Senate Candidate Lou Barletta was the lowest performing Republican candidate, and also some precincts where Wagner and Barletta tied. This is similar to results in Centre and Westmoreland counties.

To see the complete 2018 Beaver County precinct results, <u>CLICK HERE</u>.

#### **Beaver County**

#### **BIG BEAVER BORO**

STATISTICS						
	TOTAL	Election Day	Mail Votes	Provisional Votes		
Registered Voters - Total	1,348					
Ballots Cast - Total	954	803	151	0		
Voter Turnout - Total	70.77%					

#### **UNITED STATES SENATOR**

Vote For 1

	тот	AL	Election Day	Mail Votes	Provisional Votes
DEM JOHN FETTERMAN		350	234	116	0
REP MEHMET OZ		563	535	28	0
LIB ERIK GERHARDT		18	15	3	0
GRN RICHARD L WEISS		3	3	0	0
KEY DANIEL WASSMER		10	9	1	0
Write-In Totals		0	0	0	0
Not Assigned		0	0	0	0

#### **GOVERNOR AND LIEUTENANT GOVERNOR**

Vote For 1

	TOTAL	Election Day	Mail Votes	Provisional Votes
DEM JOSH SHAPIRO / AUSTIN DAVIS	402	282	120	0
REP DOUGLAS V MASTRIANO / CARRIE LEWIS DELROSSO	523	497	26	0
LIB MATT HACKENBURG / TIM MCMASTER	15	12	3	0
GRN CHRISTINA DIGIULIO / MICHAEL BAGDES-CANNING	3	3	0	0
KEY JOE SOLOSKI / NICOLE SHULTZ	3	2	1	0
Write-In Totals	1	1	0	0
Not Assigned	1	1	0	0

#### **BIG BEAVER BORO**

## REPRESENTATIVE IN CONGRESS 17TH DISTRICT

Vote For 1

	тот	AL	Election Day	Mail Votes	Provisional Votes
DEM CHRIS DELUZIO		328	212	116	0
REP JEREMY SHAFFER		621	587	34	0
Write-In Totals		1	1	0	0
Not Assigned		1	1	0	0

## REPRESENTATIVE IN THE GENERAL ASSEMBLY 14TH DISTRICT

Vote For 1

	тот	AL	Election Day	Mail Votes	Provisional Votes
DEM BRUCE A CARPER		224	141	83	0
REP JIM MARSHALL		720	653	67	0
Write-In Totals		3	3	0	0
Not Assigned		3	3	0	0

To see the 2022 Beaver County precinct results, <u>CLICK HERE</u>. The lowest/highest pattern is seen in the above precinct report. The Republican Governor candidate lowest vote total pattern is seen in the majority of precincts.

# **BUTLER COUNTY**

PRECINCT REPORT RUN DATE:11/12/14 RUN TIME:03:12 PM		OFFICIAL RESULTS	
REGISTERED BALLOTS CA	CEW TOWNSHIP  O VOTERS - TOTAL	. 572	
REPUBLICAN DEMOCRATIO	ARTY VOTING D MORE THAN 1 N (REP)	. 55 25.35	
TOM CORBET TOM WOLF ( WRITE-IN.	O MORE THAN 1 IT (REP)	. 225 39.75	Lowest vote total of all Republican candidates in this precinct.  Highest vote total of all Democrat candidates in this precinct.
VOTE FOR NO MIKE KELLY DAN LAVALL WRITE-IN.	TIVE IN CONGRESS 3RD DISTRICT O MORE THAN 1 ( (REP)	. 186 32.98 . 0	candidates in this precinct.
DISTRICT VOTE FOR NO BRIAN ELLI WRITE-IN.	TIVE IN THE GENERAL ASSEMBLY 11  O MORE THAN 1  IS (REP)	. 483 98.98 . 5 1.02	

The lowest/highest pattern is seen in the above precinct report.

In Butler County 2014, the Republican Governor candidate lowest vote total pattern was seen in the majority of precincts. It was noticed in some precincts that Republican candidate for the 12<sup>th</sup> district State Representative race (Daryl Metcalfe) would have lower scores than Corbett, and Democrat Candidate Lisa Zucco would have higher votes than Wolf. Above are the results from the Fairview Township precinct.

To see the complete Butler County election archives for 2014, CLICK HERE.

	NOVEMBER 6, 2018		A UNOFFICIAL RESULTS
0009 BUTLER	TOWNSHIP 1-1		VOTES PERCENT
BALLOTS CA	VOTERS - TOTAL . ST - TOTAL OUT - TOTAL		. 2177
STRAIGHT PA	PTV VOTING		
VOTE FOR NO DEMOCRATIC REPUBLICAN GREEN (GRN	MORE THAN 1 (DEM) (REP)	: : : :	. 455 66.52
	T (IND) N (LIB)		. 1 .15 . 11 1.61 . 2 .29
	MORE THAN 1		. 635 44.44
LOU BARLET NEAL GALE	TA (REP) (GRN)		. 752 52.62 . 9 .63
	NS, JR (LIB)		. 30 2.10 . 3 .21
GOVERNOR	MORE THAN 1		
TOM WOLF ( SCOTT R WA			. 673 46.90 . 728 50.73 . 13 .91
KEN V KRAW	CHUK (LIB)		. 21 1.46
	IVE IN CONGRESS 16	TH DISTRICT	
RON DINICO	MORE THAN 1 LA (DEM) (REP)		. <u>580</u> 40.47 . 827 57.71
EBERT G BI	LL BEEMAN (LIB) .		. 25 1.74 . 1 .07
REPRESENTAT DISTRICT	IVE IN THE GENERAL	. ASSEMBLY 11	LTH LEGISLATIVE
VOTE FOR NO	MORE THAN 1 S (REP)		. 968 72.56
	TOR (IND)	: : : :	. 366 27.44 . 0

The lowest/highest pattern is seen in the above precinct report.

In 2018, many Butler County precincts had Governor candidate Scott Walker as the lowest performing Republican candidate. Above are the results from the Butler Township 1-1 precinct.

To see the complete 2018 Butler County precinct results, <u>CLICK HERE.</u>

**County of Butler** 

#### **ADAMS TWP 1**



In 2022, **every Butler County precinct except for one** gave Republican Governor Candidate Doug Mastriano the lowest vote total of all Republican candidates. See the Adams Township 1-1 precinct above. Mastriano and US Senator Candidate Oz tied for lowest vote total in two precincts. Several of the vote total differences were significant. To see the complete 2022 Butler County precinct results, <u>CLICK HERE</u>. The lowest/highest pattern is also seen in the above precinct report.

# **LEHIGH COUNTY**

# **GENERAL ELECTION - NOVEMBER 4, 2014**

On the Ballot for Weisenberg

Results are unofficial until the election is marked Certified

< Back

Federal Race Representative In Congress 15th District 2 Term			
Candidate Name	Party		Vote Count
Dent, Charles W.	Republican		1373
Governor 4 Term			
Candidate Name	Party	Lowest vote total of all Republican	Vote Count
Corbett, Tom	Republican	candidates in this precinct	1038
Wolf, Tom	Democratic	─ Highest vote total of all Democrat <	631
Senator in the General Assembly 16th District 4 Term		candidates in this precinct	
Candidate Name	Party		Vote Count
Browne, Pat	Republican		1234
Felton, Walter	Democratic		404
Representative in the General Assembly- 187th District 2 Term			
Candidate Name	Party		Vote Count
Day, Gary	Republican		1375

The lowest/highest pattern is seen in the above precinct report.

In 2014, Lehigh County encountered the same Republican Governor candidate lowest vote total pattern in most of their precincts. The results from the Weisenberg precinct are shown above. In some precincts, Democrat State Representative candidate for the 132<sup>nd</sup> District Mike Schlossberg held higher votes than Tom Wolf.

To see the complete Lehigh County election archives for 2014, CLICK HERE.

# **GENERAL ELECTION - NOVEMBER 6, 2018**

On the Ballot for Weisenberg

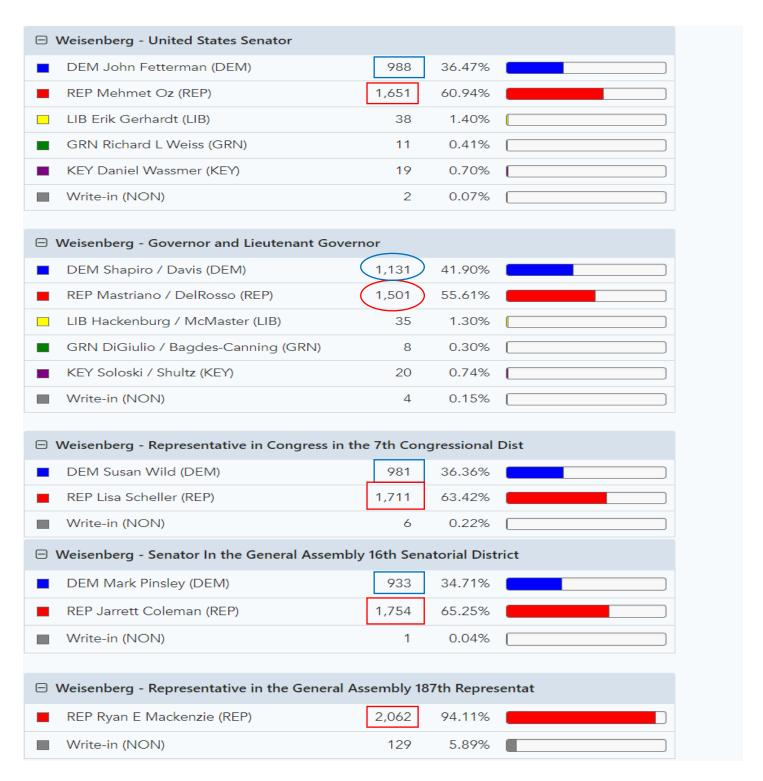
Results are unofficial until the election is marked Certified

< Back

STRAIGHT PARTY		
Candidate Name	Party	Vote Count
Democratic	Democratic	408
Republican	Republican	955
Green	Green	0
Libertarian	Libertarian	4
US SENATOR		
Candidate Name	Party	Vote Count
Bob Casey Jr	Democratic	936
Lou Barletta	Republican	1447
Neal Gale	Green	7
Dale R Kerns Jr	Libertarian	17
REP IN CONGRESS 7		
Candidate Name	Party	Vote Count
Susan Wild	Democratic	822
Marty Nothstein	Republican	1519
Tim Silfies	Libertarian	64
SPECIAL ELECTION 15		
Candidate Name	Party	Vote Count
Susan Wild	Democratic	825
Marty Nothstein	Republican	1514
Tim Silfies	Libertarian	71
GOVERNOR/ LT. GOV		
Candidate Name	Party	Vote Count
Wolf / Fetterman	Democratic	1011
Wagner/ Bartos	Republican	1367
Glover / Bowser-Bos	Green	4
Krawchuk/ Smith	Libertarian	24
SEN GEN ASSEM 16		
Candidate Name	Party	Vote Count
Mark Pinsley	Democratic	720
Pat Browne	Republican	1671
REP GEN ASSEM 187		
Candidate Name	Party	Vote Count
Michael Blichar Jr	Democratic	694
Gary Day	Republican	1702
	<u> </u>	

As seen in the Weisenberg precinct above, Governor Candidate Scott Wagner was lowest performing 2018 Republican candidate in the majority of Lehigh County precincts.

To see the complete 2018 precinct results for Lehigh County, <u>CLICK HERE</u>. The lowest/highest pattern is seen in the above precinct report.



The lowest/highest pattern is seen in the above precinct report.

2022 Republican Governor candidate Doug Mastriano received the lowest Republican votes in the majority of Lehigh County precincts. Results from Weisenberg precinct are shown above.

Republican Candidate Beth Finch, who ran against Democrat Mike Schlossberg for Representative in the General Assembly for the 132<sup>nd</sup> District, received lower votes than Mastriano in some precincts. Schlossberg was seen earning higher votes than Wolf in some precincts in 2014. Republican Candidate Brent Labenberg, who ran for Representative in the General Assembly for the 134<sup>th</sup> district, also received low scores, but not lower than Mastriano. To see the complete 2022 Lehigh County precinct results, CLICK HERE.

# **ERIE COUNTY**

11/12/14 02:07 PM

GENERAL ELECTION NOVEMBER 4, 2014

					REPRESE	OTTA OTTAGE	I to come	nném	ALTERNATION OF THE		CENTA MOD	THE MILES			
	OMD N YOU	n namm	aovini	nanon.					TATE		SENATOR				REPRESE
	STRAIGHT PARTY		STRAIGHT PARTY GOVER					IN CONGRESS 5TH				ASSEMBL		TIVE	NTATIVE
					DISTRIC	Г	DIST	TRIC	ľ		Y 50TH	DISTRICT	IN	THE	IN THE
						1			ŀ			1			
											м	м			
						l				s	1	I			
				ľ		D				T	C	c			F
			T			A		G		R	н	Ħ			L
	R	D	0		м	N		T		A	E	A			0
	E	Е	м		I					N	L	E		J	
	P	м		T	K	L	İ	T		0	E	L L		-	F
	U	0	с	ó	E	Ã		Н		•	_	"	_		_
	В	c	0	м	"	v			75*	em	_	· -	P	н	A
		R	R	Pi.			_	0	K	Т	В	T	A	A	В
	L L				K	A	G	M	E	Α	R		т	R	R
	1	A	В	.W	E	L	L	P	R	Y	0	М	R	K	I
	С	т	Е	0	L	L	E	s	I	L	0	O O	I	I	z
	A	I	т	L	L	E	N	0	T	0	K	н	С	N	I
	N	С	Т	F	Y	E	N	N	Н	R	S	λ	K	s	0
ERIE FIRST WARD 1ST DIS	9	30	29	55	29	54								68	
ERIE FIRST WARD 2ND DIS	23	75	, 36	93	34	91								103	
ERIE PIRST WARD 3RD DIS	4	32	11	58	8	61								67	
ERIE FIRST WARD 4TH DIS	15	86	48	144	53	138								171	
ERIE FIRST WARD 5TH DIS	1.0	71	26	96	28	94						1		108	
ERIE FIRST WARD 6TH DIS	24	83	55	154	55	153			$\overline{}$					178	
ERIE FIRST WARD 7TH DIS	18	95	~ 40	174	43	171								186	
ERIE FIRST WARD 8TH DIS	46	99	116	272	132	254								315	~
ERIE SECOND WARD 1ST-3R	22	126	45	172	50	167								187	
ERIE SECOND WARD 4TH&9T	19	86	. 44	154	41	156								170	
ERIE SECOND WARD 5TH DI	3	51	4	67	10	61		_				~	-	66	
ERIE SECOND WARD 6TH DI	19	65	54	122	54	121	-		_						
ERIE SECOND WARD 7TH DI	6	164	21	213	27	204	-							153	
ERIE SECOND WARD 8TH DI	7	46	17	75	23	69								220	
ERIE THIRD WARD 1ST DIS	22	58	40	102	50	91		-	_					78	
ERIE THIRD WARD 2ND DIS	1.8	65	47	133	52	127	-								107
ERIE THIRD WARD 3RD DIS	23	93	64	183	74		-								149
ERIE THIRD WARD 4TH DIS	22		73			171									202
ERIE THIRD WARD 5TH DIS		80		180	83	170	_								202
ERIE THIRD WARD 5TH DIS	51	80	103	196	108	191	_							14 (4)	- 209
		44	12	63	10	62									66
ERIE THIRD WARD 7TH DIS	13	66	27	110	31	106							_		118
ERIE FOURTH WARD 1ST-ST	10	113	38	205	43	198									215
ERIE FOURTH WARD 2ND DI	11	47	30	89	33	87									95
ERIE FOURTH WARD 3RD DI	9	69	23	123	23	122									126
ERIE FOURTH WARD 4TH DI	25	100	62	200	74	186								•	216
ERIE FOURTH WARD 6TH DI	43	95	98	190	104	182		-							224
ERIE FOURTH WARD 7TH DI	22	60	59	133	60	131									143
ERIE FOURTH WARD STH DI	124	101	301	353	335	319									434
ERIE FOURTH WARD 9TH DI	99	177	245	434	272	404	Ĺ.,								497
ERIE FIFTH WARD 1ST DIS	5	93	8	114	11	110								117	
ERIE FIFTH WARD 2ND DIS	21	109	52	1.97	61	189							-	225	
ERIE FIFTH WARD 3RD DIS	12	77	35	122	28	126		$\neg$						146	
ERIE FIFTH WARD 4TH DIS	1	97	16	121	15	122				_				126	
ERIE FIFTH WARD 5TH DIS	10	119	31	173	32	174		$\rightarrow$					_	187	
ERIE FIFTH WARD 6TH DIS	13	90	21	135	22	131								139	
ERIE FIFTH WARD 7TH DIS	22	127	49	220	56	216			_					247	
ERIE FIFTH WARD STH DIS	22	150	50	225	51	224								245	
ERIE FIFTH WARD 9TH DIS	42	146	117	306	130	291			_	-				360	
					200							ı I		360	- 1

The lowest/highest pattern is seen in the above precinct report.

In 2014, the lowest vote total pattern arrived in Erie County with Republican Tom Corbett receiving the lowest Republican scores in most precincts. To see the complete Erie County election archives for 2014, <u>CLICK HERE</u>.

Note: 2018 results for Erie County are not shown as their reports were very difficult to read.

Precinct	Registered Voters	Precinct	JOHN FETTERMA N (DEM)	MEHMET OZ (REP)	ERIK GERHARDT (LIB)	RICHARD L WEISS (GRN)	DANIEL WASSMER (KEY)
ERIE WARD 01 DISTRICT 08		ERIE WARD 01 DISTRICT 08					
Election Day	863	Election Day	206	173	7	2	3
Mail-In	863	Mail-In	122	25	2	1	1
Provisional	863	Provisional	2	0	0	0	0
Total	863	Total	330	198	9	3	4
Precinct	Registered Voters	Precinct	JOSH SHAPIRO - AUSTIN DAVIS (DEM)	DOUGLAS V MASTRIAN O - CARRIE LEWIS DELROSSO (REP)	MATT HACKENBU RG - TIM MCMASTER (LIB)	CHRISTINA DIGIULIO - MICHAEL BAGDES- CANNING (GRN)	JOE SOLOSKI - NICOLE SHULTZ (KEY)
ERIE WARD 01 DISTRICT 08		ERIE WARD 01 DISTRICT 08					
Election Day	863	Election Day	225	156	5	2	2
Mail-In	863	Mail-In	126	23	1	0	1
Provisional	863	Provisional	2	0	0	0	0
Total	863	Total	353	179	6	2	3

# REPRESENTATIVE IN CONGRESS 16TH DISTRICT (Vote for 1)

Precinct	Registered Voters	Precinct	DAN	(DEM)	MIKE KELLY (REP)	Total Votes
ERIE WARD 01 DISTRICT 08		ERIE WARD 01 DISTRICT 08				
Election Day	863	Election Day	206		190	396
Mail-In	863	Mail-In	122		29	151
Provisional	863	Provisional	2		0	2
Total	863	Total	330		219	549

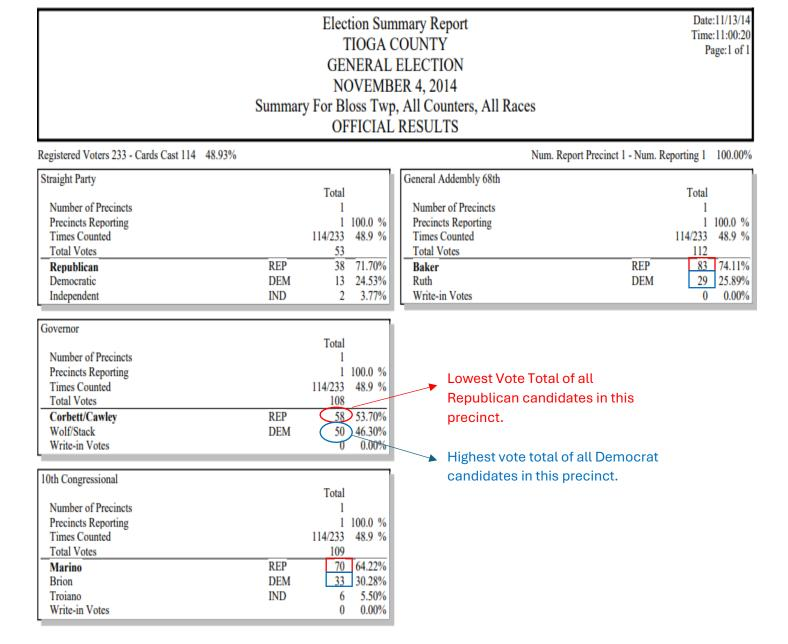
# REPRESENTATIVE IN THE GENERAL ASSEMBLY DISTRICT 1 (Vote 1

Precinct	Registered	Precinct	PATRICK J HARKINS	(DEM)	MICHAEL G THOMAS	(118)	Total Votes
ERIE WARD 01 DISTRICT 08		ERIE WARD 01 DISTRICT 08					
Election Day	863	Election Day	234		114		348
Mail-In	863	Mail-In	133		15		148
Provisional	863	Provisional	2		0		2
Total	863	Total	369		129		498

The Republican Governor candidate lowest vote total pattern is seen in Erie County again during 2022, but the extent of how significant it may be is not known and needs more investigation. In this precinct, a Democrat State Representative candidate earned more votes than Shapiro.

To see the complete 2022 Erie County precinct election results, <u>CLICK HERE</u>. Go to the xlsx version to see the precinct result.

## **TIOGA COUNTY**



The lowest/highest pattern is seen in the above precinct report.

In Tioga County 2014, many precincts followed the same Republican Governor candidate low vote total pattern. Above are the results from Bloss Township precinct. There were also many precincts that had low or matching scores for the 10<sup>th</sup> Congressional Republican candidate Marino. To see the complete Tioga County election archives for 2014, CLICK HERE.

Tioga County is not shown for 2018 as the majority of their lowest Republican vote totals goes to US Senator Candidate Lou Barletta.

### WELLSBORO WARD ONE

Statistics	TOTAL	Election A Day	Absentee I /Mail-in Ballots	Provision al
Registered Voters - Total	1,123			
Ballots Cast - Total	694	582	112	0
Ballots Cast - Blank	0	0	0	0
Voter Turnout - Total	61.80%			
U.S. SENATOR Vote For 1				
	TOTAL	Election Day		
John Fetterman	259	181	78	0
Mehmet Oz	405	371	34	0
Erik Gerhardt	11	11	0	0
Richard L. Weiss	8	8	0	0
Daniel Wassmer	8	8	0	0
Write-In Totals	1	1	0	0
Total Votes Cast	692	580	112	0
Contest Totals	694	582	112	0
GOVERNOR AND LIEUTENANT GO Vote For 1	TOTAL	Day	/ /Mail-in Ballots	:
Josh Shapiro Austin Davis	287	208	79	0
Mastriano and DelRosso	385	356	29	0
Matt Hackenburg Tim McMaster	6	5	1	0
DiGiulio and Bagdes-Canning	3	3	0	0
Joe Soloski Nicole Shultz	5	3	2	0
Write-In Totals	1	1	0	0
Total Votes Cast	687	576	111	0
Contest Totals	694	582	112	0
REP IN CONGRESS 15TH DIS Vote For 1				
	TOTAL	Election Day		
Mike Molesevich	233	164	69	0
Glenn GT Thompson	453	411	42	0
Write-In Totals	2	1	1	0
Total Votes Cast	688	576	112	0
Contest Totals	694	582	112	0
WELLSBORO WARD ON	E			
REP IN THE GEN ASSEM 68TH DIS	5			
	TOTAL	Election Day		Provision al

The lowest/highest pattern is seen in the above precinct report.

553

53

606

694

REP Clint Owlett

Total Votes Cast Contest Totals

Write-In Totals

487

36

523

582

The lowest vote total pattern was seen in many Tioga County precincts during 2022, but it was also evident that the lowest vote total flipped back and forth between Republican Governor candidate Mastriano and Republican US Senator candidate Oz. This pattern has been seen across the Commonwealth in other strong Republican counties. To see the complete 2022 Tioga County precinct results, <u>CLICK HERE</u>.

0

0

0

Ballots

17

83

112

# **NORTHAMPTON COUNTY**

Northampton County General Election precinct results were available for 2018 and 2022 only.

#### **BUSHKILL TWP BUSHKILL CENTER**

Registration & Turnout			2,654
Election Day Turnout		1,526	57.50%
Absentee Turnout		72	2.71%
Military Extended Turnout		1	0.00%
Provisional Turnout		0	0.00%
	Total	1,598	60.21%
United States Senator			(Final)
Dem - Bob Casey, Jr.		651	41.15%
Rep - Lou Barletta		910	57.52%
GRE - Neal Gale		4	0.25%
LIB - Dale R. Kerns, Jr.		17	1.07%
Write-In		0	0.00%
	Total	1,582	100.00%
Governor and Lieutenant Governor			(Final)
Dem - Wolf/Fetterman		706	45.96%
Rep - Wagner/Bartos		795	51.76%
GRE - Glover/Bostick		9	0.59%
LIB - Krawchuk/Smith		26	1.69%
Write-In		0	0.00%
	Total	1,536	100.00%
Representative in Congress 7th District			(Final)
Dem - Susan Wild		579	36.72%
Rep - Marty Nothstein		946	59.99%
	NOR_2018	31106_E	

NOR\_20181106\_E November 6, 2018

#### Northampton County GE18 Official

#### **BUSHKILL TWP BUSHKILL CENTER**

Representative in Congress 7th District			(Final)
LIB - Tim Silfies		52	3.30%
Write-In		0	0.00%
	Total	1,577	100.00%
Senator in the General Assembly 40th District			(Final)
Dem - Tarah Probst		541	34.33%
Rep - Mario M. Scavello		1,007	63.90%
LIB - Adam Reinhardt		28	1.78%
Write-In		0	0.00%
	Total	1,576	100.00%
Representative in the General Assembly 138th			(Final)
Dem - Dean Donaher		463	29.25%
Rep - Marcia Hahn		1,086	68.60%
LIB - Jake Towne		32	2.02%
Write-In		2	0.13%
	Total	1,583	100.00%
Representative in Congress 15th District			(Final)
Dem - Susan Wild		573	36.45%
Rep - Marty Nothstein		943	59.99%
LIB - Tim Silfies		56	3.56%
Write-In		0	0.00%
	Total	1,572	100.00%
Referendum			(Final)
Non - Yes		848	74.65%
Non - No		288	25.35%
	Total	1,136	100.00%

The lowest/highest pattern is seen in the above precinct report.

In 2018, the Republican Governor candidate lowest vote total pattern was evident in the majority of Northampton County precincts. On some occasions, US Senator Candidate Lou Barletta would receive the lowest votes or would tie Mastriano for lowest votes.

To see the complete 2018 Northampton County precinct results, CLICK HERE.

#### 080001-1 EAST ALLEN TWSP EAST

STATISTICS				
	TOTAL	Election Day	Mail Votes	Provisional Votes
Registered Voters - Total	2,014			
Ballots Cast - Total	1,313	1,011	297	5
Ballots Cast - Blank	0	0	0	0
Voter Turnout - Total	65.19%			

#### **United States Senator**

Vote For 1

	тот	AL	Election Day	Mail Votes	Provisional Votes
DEM John Fetterman		554	322	227	5
REP Mehmet Oz		715	652	63	0
LIB Erik Gerhardt		18	16	2	0
GRN Richard L. Weiss		5	4	1	0
KEY Daniel Wassmer		8	6	2	0
Write-In Totals		1	1	0	0
Overvotes		0	0	0	0
Undervotes		12	10	2	0

#### **Governor and Lieutenant Governor**

	TOTAL	Election Day	Mail Votes	Provisional Votes
DEM Shapiro / Davis	604	369	230	5
REP Mastriano / DelRosso	660	607	53	0
LIB Hackenburg / McMaster	17	14	3	0
GRN DiGiulio / Bagdes-Canning	9	7	2	0
KEY Soloski / Shultz	5	3	2	0
Write-In Totals	0	0	0	0
Overvotes	1	0	1	0
Undervotes	17	11	6	0

#### 080001-1 EAST ALLEN TWSP EAST

# Representative in Congress 7th Congressional District Vote For 1

	тот	AL	Election Day	Mail Votes	Provisional Votes
DEM Susan Wild		551	318	229	4
REP Lisa Scheller		740	678	62	0
Write-In Totals		0	0	0	0
Overvotes		1	0	1	0
Undervotes		21	15	5	1

#### Senator in the General Assembly 14th Senatorial District

	тот	AL	Election Day	Mail Votes	Provisional Votes
DEM Nick Miller		542	314	224	4
REP Dean N. Browning		740	675	65	0
Write-In Totals		0	0	0	0
Overvotes		0	0	0	0
Undervotes		31	22	8	1

# Representative in the General Assembly 183rd Legislative District Vote For 1

	TOTAL	Election Day	Mail Votes	Provisional Votes
REP Zach Mako	831	727	103	1
Write-In Totals	26		24	0
Overvotes	0	C	0	0
Undervotes	456	282	170	4

The lowest/highest pattern is seen in the above precinct report.

The Republican Governor candidate lowest vote total pattern appeared again throughout many precincts in Northampton County during 2022. On a number of occasions, Republican Candidate John Merhottein, who ran for Senator in the General Assembly 18th Senatorial District, received vote totals lower than Mastriano.

To see the complete 2022 Northampton County precinct results, CLICK HERE

With so many counties across the state of PA exhibiting the same patterns across multiple elections, citizens are demanding answers to the following questions:

- During the past 3 Gubernatorial races, were votes subtracted from Republican candidates and then added to Democratic candidates?
- Why did the Republican Governor and US Senate candidates almost always have the lowest vote totals?
- Are algorithms programmed into election USB sticks or voting machines ahead of election day?
- How could these patterns happen across counties when they all may have different brands of voting machines? (ES&S, Dominion, Hart InterCivic, etc.)
- How could these patterns happen from 2014 to 2022 in the same county when that county may have had different brands of voting machines with different types of software over that span of years?
- Who has control of Chester County's and other counties' Election Management System computers?
- Who controls/administers the election software updates in each County?
- Who validates that election machines in each county do not have unauthorized software on them?
- Who gets to witness that election machines do not have unauthorized software on them before each election?
- Are there weaknesses in our electronic systems that allow for anyone to access these systems?
- Do USB sticks have pre-set malware on them?
- Have votes been subtracted from Democratic candidates and added to Republican candidates in other past elections?
- Were deals made between both parties each year over who would win certain races?
- Would deals between parties explain why neither the Democrat nor Republican parties do much for election integrity in PA?

The patterns demonstrated in this report cannot be classified as "misinformation." The precinct result data contained here came directly from official government websites in Chester County and counties across the Commonwealth. To call them "misinformation" would be implying that Pennsylvania county governments are all posting false election results.

Pennsylvania citizens are issuing an alert to the people of Pennsylvania and across the USA: take it upon yourselves to go into your county election archives and analyze election results in all precincts. That is where discoveries will be made. Determine who had the highest and lowest total votes for each party. Pennsylvania citizens then need to ask for hand counting of all ballots at the precincts this November, and no more machine usage whatsoever. After a decade of alarming election vote total patterns, including in the 2016 and 2020 Presidential Elections, how can we trust any voting machines? Pennsylvania counties may use different brands of voting machines, yet the same patterns occur.

In addition to the 2014, 2018 and 2022 Gubernatorial races, the Republican lowest/highest and low vote total patterns were also discovered in other Chester County races over a decade of time. They are seen in the Chester County 2016 and 2020 Presidential, State Treasurer and Attorney General races, the 2015 Supreme Court races (2015 was the year Democrats took control over the PA State Supreme Court), and also in every Chester County Municipal election from 2013 to 2023 with School Directors and Judicial races. How is this explained? Is this all just natural? To see the full reports on the Chester County Presidential races, Judicial races (Including the 2015 PA Supreme Court race) and School Director races over the last decade, go to <a href="https://votepatterns.com">https://votepatterns.com</a>.

# CRITICAL PROACTIVE STEPS YOU CAN TAKE BEFORE THE CERTIFICATION OF THE NOVEMBER 2024 GENERAL ELECTION:

## Please be peaceful, respectful and lawful when performing the following tasks:

1. If you reside in Chester County, Pennsylvania please attend your local commissioner and board of elections meetings immediately and ask for answers to how these patterns are happening. Attend each meeting until the November election. There are public comment periods during the meetings. In Chester County, each person gets 3 minutes to speak, other counties and states may vary. Dates and times of these meetings in Chester County are posted HERE. They are generally on weekdays in the mid-morning. Contact your commissioners at their offices by phone and email. Ask for the elimination of all-voting machines this November and that all ballots, including mail-in ballots, are hand counted at the precincts. Say NO to centralized hand counting done by Voter Services, even in an emergency. Ask them to train all of their Judges of Elections, Majority Inspectors, Minority Inspectors and clerks (poll workers) how to hand count ballots before November. A helpful resource may be to review 25 Pa. Stat. § 3062 which addresses how ballots were counted in PA prior to voting machines. Additional resources are available here and here.

CHESTER COUNTY COMMISSIONERS:

JOSH MAXWELL 610-344-6151 MARIAN MOSKOWITZ 610-344-6691 ERIC ROE 610-344-6031

- 2. Do a lowest/highest analysis for both parties on the 2022 General Election to determine precincts where poll watchers should be placed for November 2024. Get the 2022 precinct report from your county government website under the election results archive section. This might be found under an elections tab, voter services tab, etc. See which Republican candidate has the lowest vote total in each precinct, and which Democratic candidate has the highest vote total in each precinct. Then do the reverse. Which Democratic candidate has the highest vote total, and which Republican candidate has the lowest vote total throughout every precinct. Poll watchers should go to any precincts that do not follow the patterns that appear in the analysis, and also any precincts that show tie races in the analysis (for example, two races both get the lowest vote total of all R candidates).
- 3. Take close-up pictures (in sections, top to bottom) and videos of all of the printed out voting machine tapes at the end of the night on election day at your precinct (after 8 p.m.). Make sure the photos and videos are clear and every race and their votes are clearly readable. For the videos, start at the top of the tape and work down to the bottom. Keep the video under one minute long. They should be hung up on a door or in an area for the public to view at each precinct. PA Election Code Article XI-A, Section 1113-A (f) indicates that regarding the tapes, one such record shall be **publicly posted** at the district polling place. HERE is the election code you can print out and show if you have any issues. If you can get to other precincts and take pictures/videos of theirs, please do. Also have mail-in ballot observers ask for printed out copies of the mail-in ballot tabulator reports after the batches are finished being counted. If you cannot get a copy, write down all the races and their vote totals in a notebook. In Chester County, Take pictures of the reports (or your notes of the results) and make sure they are clearly readable, then upload the tapes and reports to <a href="https://votepatterns.com">https://votepatterns.com</a>. Pictures and videos of tapes/reports from every precinct need to be obtained in case any issues arise that prevent the election night reporting websites from functioning or being able to give results. These tapes, videos and reports will be analyzed with the lowest vote total and highest vote total analysis for each party to see if any patterns appear. All precinct tapes/reports are needed so they can all be compared to each other. If you do not live in Chester County, find someone to organize where all of this information should be collected.
- 4. If there are no issues with your county's internet website, and precinct reports are available, as soon as your county posts their election results on the internet on election night, print out and take pictures and videos of your precinct's results and every individual precinct's results that you can in the county. Make sure you get pictures and video of all the races' scores. All precinct reports for the entire county need to be obtained as soon as possible. Have printer ink ready in your printer. Videos need to be under 1 minute long. In Chester County, upload pictures and videos of your online precinct report to <a href="http://votepatterns.com">http://votepatterns.com</a>.
- 5. Record how many votes each Republican and Democratic candidate won or lost their race by in each precinct. Doing this showed clear patterns in previous elections. This also will show other races with patterns that might not originally

show up in the lowest/highest analysis, especially down-ballot races. Email your analysis of a Chester County precinct to <a href="mailto:info@votepatterns.com">info@votepatterns.com</a>. You can also take pictures of your findings and upload them to <a href="https://votepatterns.com">https://votepatterns.com</a>.

- 6. Become a poll watcher at the most critical precincts in your county. Be a poll watcher at a precinct that has not been following the patterns. Make sure you or others are there for the opening and closing of the precinct especially, but all day coverage is needed. Watch to make sure that no one is going into any back rooms or offices to make additional fraudulent ballots. Watch for bags or boxes going into other rooms. Ask to see the poll book at the opening of the day before voters arrive to make sure signatures are not already in them. Above all, make sure you follow your county's rules for poll watchers. If you are being blocked from accessing an area you believe you should be able to observe, ask a constable for assistance.
- 7. Become a mail-in ballot observer. Observe the transportation of them from the ballot intake area to the counting room if allowed. Watch for carts of ballots going in and out of side rooms they shouldn't be in. Stay until the very end of counting and ask to get a copy of or see the reports that come from the mail-in ballot tabulators. Take notes in a notebook of the race totals in the reports by batch. If a precinct's results are spread out in multiple batches, add the grand total up before taking a picture and uploading it. Take a picture/video of your notes, make sure it is clearly readable, and upload them to https://votepatterns.com if you live in Chester County.
- 8. Vote in person, on election day. Do not vote by mail-in ballot. Cast Vote Records from around the country show that early mail-in ballots are being manipulated. If there is cheating going on through voting machine manipulation, the one way to beat it is to have record turnout where everyone in the voter rolls is voting. Do not think that your vote is a waste of time due to cheating. It can overpower any cheat if enough people vote.
- 9. If you are a poll watcher at a precinct on election day, determine if the number of ballots handed out is tracked and, if so, find out and report that number at the end of the day. If the number of ballots given out is not being tracked, respectfully ask that they be counted as they are handed out to voters.
- 10. For poll watchers, be on the lookout for complaints from voters who are told that they already voted via mail-in ballot. Encourage any such voters to immediately register an identity theft claim with the local sheriff.
- 11. It is becoming clear that the USB sticks need to be inspected by bipartisan members of the public before they are plugged into voting tabulators to make sure there are no preloaded ballots or unauthorized, additional software/malware etc. on them. The Election Management System also needs to be examined by a bipartisan group from the public to confirm no unauthorized software or hardware exists in it. What can be done so that there is a clear transparency as to what is on the county Election Management System and the USB sticks that go to the tabulators, immediately prior to each election? Who programs your county's USB sticks and voting machines before each election? Who runs the Election Management System? How can the public know there is not unauthorized software/hardware/malware on them? Please ask your local county commissioners for the answers to these questions.

The actions suggested above are intended to help poll watchers, observers of mail-in ballot tabulation, and the public be more effective at identifying potential irregularities during the voting and tabulation processes. Reading or following these suggestions will not create any obligation to the reader by the author or to the author by the reader. Every poll watcher, mail-in ballot observer or other person is responsible for their own behavior. These suggestions are not legal advice and should not be construed to be legal advice. You may want to get advice from an attorney before taking these or any other action. Every person following these suggestions or taking other actions does so at their own risk. Be certain to follow local and state laws when serving as a poll worker, poll watcher, mail-in ballot observer, or an observing member of the public. Please be peaceful and respectful in all interactions with others.

## Simplified:

- 1. Do lowest/highest analysis on 2022 to determine precincts where poll watchers should be placed.
- 2. Get pictures and videos of your precinct voting machine tapes. Upload them to: https://votepatterns.com
- 3. Get pictures and videos of the mail-in ballot tabulator reports. Upload them to: https://votepatterns.com
- 4. Get pictures and videos of your online precinct report on your county election results website. Upload them to: https://votepatterns.com
- 5. Record how many votes each Republican candidate won or lost their race by in each precinct. You can also do it for Democratic candidates. Doing this showed clear patterns in previous elections. Email your results to info@votepatterns.com
- 6. Sign up to be a poll watcher or mail-in ballot observer.
- 7. Vote on election day. Do not vote by mail-in ballot.
- 8. If you find significant patterns and you are not in Chester County, report your findings to any candidates that are affected.
- 9. Get to your county Commissioner and Board of Elections meetings and ask for answers to these patterns and for them to eliminate voting machines this November in favor of counting all types of paper ballots by hand, at the precincts. Make sure they are ready to switch to hand counting should any issues occur.